APPENDIX H-1. PHASE I ENVIRONMENTAL SITE ASSESSMENT REPORT

This page intentionally left blank.

PHASE I ENVIRONMENTAL SITE ASSESSMENT REPORT

PIRAEUS POINT ENCINITAS, CALIFORNIA



GEOTECHNICAL ENVIRONMENTAL MATERIALS PREPARED FOR

LENNAR SAN DIEGO, CALIFORNIA

FEBRUARY 15, 2022 PROJECT NO. G2307-62-04A This page intentionally left blank.





Project No. G2307-62-04A February 15, 2022

Lennar 16465 Via Esprillo, Suite 150 San Diego, California 92127

Attention:

Mr. David Shepherd

Subject:

PHASE I ENVIRONMENTAL SITE ASSESSMENT REPORT

PIRAEUS POINT

ENCINITAS, CALIFORNIA

Dear Mr. Shepherd:

In accordance with your request and our Proposal No. LE-22050 dated February 2, 2022, we have performed a Phase I Environmental Site Assessment (ESA) of the subject project located to the northeast of the intersection of Piraeus Street and Plato Place (the Site) in Encinitas, California.

We performed the Phase I ESA to provide information regarding the potential for existing hazardous substances and/or petroleum product impacts at the Site as part of Lennar's due diligence. The accompanying report presents the details of our Phase I.

We appreciate the opportunity to have performed this Phase I ESA for Lennar. Please contact us if you have any questions concerning this report or if we may be of further service.

Very truly yours,

GEOCON INCORPORATED

Cole E. Mikesell Senior Staff Geologist Troy K. Reist, CEG, MBA Senior Geologist

CEM:TKR:am

(e-mail) Addressee

TABLE OF CONTENTS

PH	ASE I	ENVIRONMENTAL SITE ASSESSMENT REPORT	Page
1.	INTI	RODUCTION	1
	1.1	Purpose and Objectives.	
	1.2	Scope of Services	
	1.3	Report Limitations	
	1.4	Data Gaps	
		•	
2.		E DESCRIPTION	
	2.1	Location and Legal Description	
	2.2	Site and Vicinity General Characteristics	
		2.2.1 Topography	
		2.2.2 Geologic and Soil Conditions	
		2.2.3 Hydrologic and Hydrogeologic Conditions	
	2.3	Current and Planned Uses of the Site	
	2.4	Descriptions of Structures, Roads, Other Improvements on the Site	
	2.5	Current Uses of Adjoining Properties	6
3.	HSF	R-PROVIDED INFORMATION	6
٥.	3.1	Title, Appraisal and Sale Agreement Records	
	3.2	Environmental Liens or Activity and Use Limitations	
	3.3	Specialized Knowledge	
	3.4	Commonly Known or Reasonably Ascertainable Information	
	3.5	Owner, Property Manager, and Occupant Information	
	3.6	Valuation Reduction for Environmental Issues	
	3.7	Reason for Performing the Phase I ESA	
	· · ·	2.000 2 0 2 0 2 0 2 0 0 2 0 0 0 2 0 0 0 0	
4.		ORDS REVIEW	
	4.1	Standard Environmental Record Sources	
		4.1.1 Site	
		4.1.2 Offsite Properties	
		4.1.3 Orphan Summary	
	4.2	Additional Environmental Record Sources	
		4.2.1 GeoTracker and EnviroStor Databases	
		4.2.2 State of California Department of Conservation, Geologic Energy Management Division	
		4.2.3 County of San Diego Department of Agriculture, Weights and Measures	
		4.2.4 San Diego Air Pollution Control District	
		4.2.5 County of San Diego Department of Environmental Health	10
		4.2.6 San Diego Gas and Electric Company	10
	4.3	Previous Documents/Reports	10
_	HITOT	FORICAL LIGE	10
5.		FORICAL USE	
	5.1	Aerial Photographs	
	5.2	Topographic Maps	
	5.3	City Directories	13
6.	SITE	E RECONNAISSANCE	14
	6.1	Methodology and Limiting Conditions	
	6.2	General Site Setting	
	6.3	Onsite Survey	
	6.4	Offsite Survey	14

TABLE OF CONTENTS (Concluded)

ASE I ENVIRONMENTAL SITE ASSESSMENT REPORT	Page
INTERVIEWS	15
SUMMARY OF FINDINGS	16
CONCLUSIONS AND RECOMMENDATIONS	17
REFERENCES	18
QUALIFICATIONS	19
VICINITY Map Site Plan OTOGRAPHS (1 through 20)	
County of San Diego Assessor's Parcel Map Client Provided Documents and Questionnaires EDR Radius Map TM Report with GeoCheck® and EDR Orphan Summary Reports Regulatory Documents EDR Aerial Photo Decade Package EDR Historical Topo Map Report EDR-City Directory Image Report	
	INTERVIEWS

PHASE I ENVIRONMENTAL SITE ASSESSMENT REPORT

1. INTRODUCTION

We have performed a Phase I Environmental Site Assessment (ESA) of the Piraeus Point project located to the northeast of the Piraeus Street and Plato Place intersection (the Site) in Encinitas, California. Lennar (the Client) requested the Phase I ESA to provide information regarding the potential for existing hazardous substances and/or petroleum product impacts at the Site as part of their due diligence. This report describes the methodology and procedures and present the findings of the Phase I ESA.

1.1 Purpose and Objectives

The purpose of the Phase I ESA was to identify evidence or indications of 'recognized environmental conditions' (RECs) as defined by the American Society for Testing and Materials (ASTM) Designation E 1527-13 Standard Practice for Environmental Site Assessments: Phase I Environmental Site Assessment Process. Section 1.1.1 of ASTM Designation E 1527-13 defines an REC as "the presence or likely presence of any hazardous substances or petroleum products in, on, or at a property: (1) due to release to the environment; (2) under conditions indicative of a release to the environment; or (3) under conditions that pose a material threat of a future release to the environment. De minimis conditions are not recognized environmental conditions." De minimis conditions are those that generally do not present a threat to human health or the environment and that generally would not be the subject of enforcement action if brought to the attention of appropriate governmental agencies.

ASTM Designation E 1527-13 also defines 'Historical' and 'Controlled' RECs. They define an 'Historical REC' (HREC) as "A past release of any hazardous substances or petroleum products that has occurred in connection with the property and has been addressed to the satisfaction of the applicable regulatory authority or meeting unrestricted use criteria established by a regulatory authority, without subjecting the property to any required controls (for example, property use restrictions, activity and use limitations, institutional controls, or engineering controls)." ASTM defines a 'Controlled REC' (CREC) as "a recognized environmental condition resulting from a past release of hazardous substances or petroleum products that has been addressed to the satisfaction of the applicable regulatory authority (for example, as evidenced by the issuance of a no further action letter or equivalent, or meeting risk-based criteria established by regulatory authority), with hazardous substances or petroleum products allowed to remain in place subject to the implementation of required controls (for example, property use restrictions, activity and use limitations, institutional controls, or engineering controls)." An HREC is not an REC if a property meets current standards for unrestricted residential use. A CREC remains an REC by definition when the property does not meet the unrestricted residential use requirements unconditionally.

We also conducted the Phase I ESA in general accordance with the requirements of 40 Code of Federal Regulations (CFR) Part 312 titled *Standards and Practices for All Appropriate Inquiries*, as required under Sections 101(35)(B)(ii) and (iii) of the Comprehensive Environmental Response, Compensation, and Liability Act (CERCLA). The purpose of conducting an all appropriate inquiries investigation into the previous ownership and uses of a property is to meet the provisions necessary for the landowner, contiguous property owner, and/or bona fide prospective purchaser to qualify for certain landowner liability protections under CERCLA.

The following principles are an integral part of ASTM Designation E1527-13:

- "Uncertainty Not Eliminated No environmental site assessment can wholly eliminate uncertainty regarding the potential for recognized environmental conditions in connection with a property. Performance of this practice is intended to reduce, but not eliminate, uncertainty regarding the potential for recognized environmental conditions in connection with a property, and this practice recognizes reasonable limits of time and cost."
- "Not Exhaustive All Appropriate Inquiries does not mean an exhaustive assessment of a property. There is a point at which the cost of information obtained or the time required to gather it outweighs the usefulness of the information and, in fact, may be a material detriment to the orderly completion of transactions. One of the purposes of this practice is to identify a balance between the competing goals of limiting the costs and time demands inherent in performing an environmental site assessment and the reduction of uncertainty about unknown conditions resulting from additional information."
- "Level of Inquiry is Variable Not every property will warrant the same level of assessment. Consistent with good commercial and customary practice, the appropriate level of environmental site assessment will be guided by the type of property subject to assessment, the expertise and risk tolerance of the user, and the information developed in the course of the inquiry."

1.2 Scope of Services

We performed the scope of services outlined in our Proposal No. LE-22050 dated February 2, 2022, with the exception that we did not review Sanborn fire insurance maps, as Environmental Data Resources, Inc. (EDR) indicated that there are none available for the Site or surrounding vicinity. The main components of the Phase I ESA and their objectives, as specified by the referenced standards, include the following:

- **Physical Setting Review:** we reviewed physical setting references for information concerning the topographic, geologic, and hydrogeologic characteristics of the Site and vicinity. Such information may be indicative of pathways (i.e., direction and/or extent) that a contaminant could migrate along in the event of a spill or release.
- **Regulatory Agency Records Review:** we reviewed publicly available Federal, State, and local regulatory agency records for information regarding the use, storage, and disposal of

hazardous substances and/or petroleum products at the Site and facilities and properties adjoining or within ¼ mile of the Site. Such records may identify RECs at or potentially affecting the Site.

- **Site History Review:** we reviewed information regarding the historical uses of the Site and adjoining and nearby facilities and properties back to the Site's and other properties' first use or 1940, whichever is earlier, that could have led to RECs on or near the Site. Historical sources reviewed included aerial photographs, topographic maps, and city directories. In addition, we conducted interviews with persons who were expected to be reasonably knowledgeable about historical and/or current conditions at and uses of the Site.
- **Site Reconnaissance:** we performed a site reconnaissance to observe site conditions and activities for evidence of RECs. The site reconnaissance was for the Site only. We viewed offsite properties and features solely from the vantage of the Site and public thoroughfares.

1.3 Report Limitations

We prepared this Phase I ESA report exclusively for the Client. The information obtained is only relevant for the dates of the records reviewed and the latest site visit. Therefore, the information contained herein is only valid as of the date of the report and may require an update after 180 days to reflect updated records and another reconnaissance to assess current site conditions.

The Client should recognize that a Phase I ESA is not a comprehensive site characterization and should not be construed as such. The findings and conclusions presented in this report are predicated on the site reconnaissance, information in the specified regulatory records, and information regarding the historical usage of the Site, as presented in this report. The Client should also understand that wetlands, asbestos-containing building materials, lead-containing paint, lead in drinking water, radon, mercury related to mining activities, methane, and mold surveys were not included in the scope of services for this Phase I ESA. Assessment for potential naturally occurring hazards such as asbestos and arsenic was also not included.

Therefore, the report should only be deemed conclusive with respect to the information obtained. No guarantee or warranty of the results of the Phase I ESA is implied within this report or any subsequent reports, correspondence or consultation, either express or implied. We strived to conduct the services summarized herein in accordance with the local standard of care in the geographic region at the time the services were rendered.

1.4 Data Gaps

A data gap is defined by ASTM *Designation E 1527-13* as "a lack of or inability to obtain information required by this practice despite good faith efforts by the environmental professional to gather such information." Data gaps could include such things as insufficient historical information, the inability to interview persons with direct site knowledge (e.g., the owner(s), past owner(s), tenants, workers,

etc.) or the lack of access to all parts of a site during the site reconnaissance. As indicated in Section 1.2, we did not review Sanborn fire insurance maps for the Site and surrounding vicinity because there are none for the Site and vicinity. We do not consider this a significant data gap however, because of other available historical information we reviewed.

2. SITE DESCRIPTION

This section provides information regarding the location and physical characteristics of the Site including its size, topography, geologic, soil, and hydrogeologic conditions.

2.1 Location and Legal Description

The 11.85-acre Site is located to the northeast of the intersection of Piraeus Street and Plato Place in Encinitas, California (Figure 1). The Site is situated south of Batiquitos Lagoon and east of Interstate (I)-5. The San Diego County assessor's parcel numbers (APNs) for the Site are 216-110-35 and 254-144-01. A copy of the parcel map is in Appendix A.

The Site is depicted in the northeastern quarter of Section 4 of Township 13 South, Range 4 West, the southwestern quarter of Section 34 of Township 12 South, Range 4 West, and the southwestern quarter of Section 33 of Township 12 South, Range 4 West San Bernardino Base and Meridian on the United States Geological Survey's (USGS) *Encinitas, California*, 7.5-minute topographic map (USGS, 2018).

2.2 Site and Vicinity General Characteristics

The majority of the Site is undeveloped land with native vegetation. The surrounding vicinity includes undeveloped land, single-family residences, and transportation (I-5). Figure 2 depicts the Site boundaries and features and surrounding properties. Further site description is provided in Sections 2.4 and 6.

2.2.1 Topography

The Site is located on a broad marine terrace with groundwater draining to the west. The USGS *Encinitas, California*, 7.5-minute topographic map (USGS, 2018), depicts the site elevation as approximately ranging between 40 and 180 feet above mean sea level.

2.2.2 Geologic and Soil Conditions

The Site is located in the Peninsular Ranges geomorphic province of Southern California (Norris and Webb, 1990). This geomorphic province extends approximately 900 miles from its northern terminus

against the Transverse Ranges and Los Angeles Basin, south to the tip of Baja California. In general, the province is characterized by rugged mountains in Mesozoic igneous and metamorphic rocks to the east, with a dissected coastal plain on Cenozoic sediments to the west. The Peninsular Ranges vary in width from approximately 30 to 100 miles, and are traversed fault zones trending roughly northwest-southeast.

Based on our recent geotechnical investigation and observations during our site reconnaissance (Geocon, 2022), the geology underlying the Site consists of surficial soil deposits, Very Old Paralic Deposits and the Santiago Formation.

Information concerning the soil conditions at and in proximity to the Site from the United States Department of Agriculture, Natural Resources Conservation Service, Web Soil Survey (http://websoilsurvey.nrcs.usda.gov/app/HomePage.htm) indicates that site soil is Gaviota fine sandy loam, and Marina loamy coarse sand, which are well drained and have low infiltration rates.

2.2.3 Hydrologic and Hydrogeologic Conditions

Groundwater quality and occurrence information available from the California Department of Water Resources and the California State Water Resources Control Board (SWRCB) indicates that the Site is located in the Batiquitos Sub-Hydrologic Area (904.51) of the San Marcos Hydrologic Area (904.50) of the Carlsbad Hydrologic Unit (904.00). Groundwater in the Batiquitos Sub-Hydrologic Area has existing beneficial use designations for municipal, agricultural, and industrial supply purposes (SWRCB, 2016).

Our recent exploratory borings performed during our field investigation in 2022 encountered seepage between approximately 38 to 49 feet below the existing ground surface. However, a static groundwater table was not observed on the Site. Groundwater is estimated to be approximately 50 to 100 feet below the existing ground surface based on our experience with similar geologic conditions.

2.3 Current and Planned Uses of the Site

The majority of the Site is not currently used for any specific purpose. The Client reported that they plan to develop the majority of the Site for residential use. Further description of the Site is provided in Section 6.

2.4 Descriptions of Structures, Roads, Other Improvements on the Site

A concrete brow ditch is located on the northwestern portion of the Site. No other improvements were observed on the Site.

2.5 Current Uses of Adjoining Properties

Current uses of adjoining properties are primarily residential with transportation (I-5) to the west and undeveloped land to the north. Further information regarding adjoining properties is provided in Section 6.4.

3. USER-PROVIDED INFORMATION

This section summarizes site information provided by the Client – the "user" of this Phase I ESA. Also provided are responses to inquiries to the Client via a "user" questionnaire for information pertaining to the Site. David Shepherd with Lennar completed the questionnaire (Appendix B).

3.1 Title, Appraisal and Sale Agreement Records

Mr. Shepherd provided a Preliminary Title Report (PTR) for the Site prepared by First American Title Insurance Company and dated January 9, 2022. The PTR indicates that the site parcels are owned by Piraeus Investor, LLC. The PTR identifies no issues regarding the environmental condition of the Site.

3.2 Environmental Liens or Activity and Use Limitations

Mr. Shepherd indicated that he has no knowledge of environmental liens on or activity and use limitations for the Site.

3.3 Specialized Knowledge

Mr. Shepherd indicated he has no specialized knowledge of the Site.

3.4 Commonly Known or Reasonably Ascertainable Information

Mr. Shepherd indicated he is not aware of commonly known or reasonably ascertainable information pertaining to the Site.

3.5 Owner, Property Manager, and Occupant Information

Mr. Shepherd indicated the Site is owned by Harry Cannon.

3.6 Valuation Reduction for Environmental Issues

According to Mr. Shepherd, the monetary value of the Site has not been reduced due to environmental issues.

- 6 -

3.7 Reason for Performing the Phase I ESA

The Phase I ESA was requested to provide information regarding the potential for existing hazardous substance and/or petroleum product impacts at the Site for due diligence purposes by the City of Encinitas.

4. RECORDS REVIEW

This section summarizes information we obtained from readily available agency records for the Site and properties and facilities in the surrounding vicinity.

4.1 Standard Environmental Record Sources

EDR searched federal, state, and local databases regarding the use, storage, disposal, or release of hazardous substances and/or petroleum products for the Site and area within one mile of the Site. The databases that list the Site and/or properties/facilities within one mile of the Site and the number of properties/facilities listed are summarized in the table below. A copy of *The EDR Radius MapTM Report with GeoCheck*, dated February 3, 2022, is in Appendix C.

Database Name	Search Radius (Mile)	Number of Listings		
FEDERAL DATABASES				
RCRA-SQG (Small Quantity Generators)	1/4	1		
STATE AND LOCAL DATABASES	STATE AND LOCAL DATABASES			
SWF/LF (Solid waste Facilities/Landfill Sites)	1/2	1		
SAN DIEGO CO. SAM (Diego County Site Assessment and Mitigation Program)	1/2	4		
LUST (Leaking Underground Storage Tanks)	1/2	2		
CA SLIC (Spills, Leaks, Investigation, and Cleanup Program)	1/2	6		
DEED Restriction Sites	1/2	1		
RCRA-NonGen (Resource Conservation and Recovery Act – Non-Generators)	1/2	7		
CORTESE	1/2	2		

4.1.1 Site

The Site is not listed on any of the databases searched by EDR.

4.1.2 Offsite Properties

The following table summarizes information provided in the EDR report for listed properties/facilities that are located less than ¼ mile from the Site and are listed on various release-related databases¹. Properties/facilities located within a ¼ mile and not listed on a release-related database¹ are not included in the table below and are unlikely to have caused an REC at the Site. Distances reported by EDR may differ from actual distances.

Property Name and Address	Approximate Distance, Direction, and Hydraulic Gradient Position	Databases	Pertinent Information
1540 Caudor Street	889 feet southeast Upgradient	CPS-SLIC CERS	On January 8, 2014 four soil samples were collected at this facility. OCPs were detected in three of the four borings at concentrations that did not exceed the California Human Health Screening Levels for residential use soils. The DEH concurred that the cleanup goals established for the facility were met. The distance from the Site and the DEH's closure of the case indicate that this facility is unlikely to have caused an REC at the Site.
Proposed 19 Unit Subdivision 1492 Hymettus Ave	1,270 feet southwest Downgradient	San Diego Co. SAM CPS-SLIC DEED CHMIRS CIWQS CERS	These listings are related to DEH case #H99106-002 which was opened under the Voluntary Assistance Program (VAP) for the facility located at 1492 Hymettus Ave. Soil at the property was excavated to a depth of seven feet below design finished grade, with dieldrinimpacted soil being placed at the bottom of the excavations. A geotextile liner was placed on top of the dieldrinimpacted soil as a marker in the event of any future excavation. With the additional work to provide seven feet of non-impacted soil over the entire area underlain by dieldrin-impacted soil, Stantec recommended that a no further action letter be provided, with the DEH concurring on October 24, 2011. The downgradient location, distance from the Site, and the closure of DEH case #H99106-002 suggests that this facility is unlikely to have caused an REC at the Site.

¹ "Release" refers to an unauthorized release of a petroleum product or hazardous substance to the environment - i.e. the ground surface, soil, soil vapor, groundwater, or surface water on a property. "Release-related database" refers to those which provide information regarding an unauthorized release. "Non-release-related database" refers to those that may report use, storage, or disposal of hazardous substances and/or petroleum products or other environmental conditions, but do not report releases of such.

Other properties and facilities within 1/4-mile of Site are listed on various non-release-related databases¹ and therefore are not anticipated to have caused an REC at the Site.

4.1.3 Orphan Summary

EDR's Orphan Summary identifies properties with incomplete address information and therefore cannot be accurately plotted. A single property is listed but it is greater than 1/2 mile from the Site, therefore, it is not suspected of having caused an REC at the Site.

4.2 Additional Environmental Record Sources

This section summarizes information from additional, readily available environmental record sources regarding the Site and properties/facilities within one mile from the Site.

4.2.1 GeoTracker and EnviroStor Databases

We reviewed GeoTracker and the California Department of Toxic Substance Control's (DTSC) EnviroStor online database (http://www.envirostor.dtsc.ca.gov/public/) for information regarding the Site and nearby properties/facilities that are within ¼ mile of the Site. GeoTracker lists two cleanup program properties/facilities within ¼ mile of the Site both of which have been granted regulatory closure. Information regarding these facilities is summarized in Section 4.1.2. EnviroStor does not have information pertaining to the Site any properties/facilities within ¼ mile of the Site.

4.2.2 State of California Department of Conservation, Geologic Energy Management Division

We reviewed the California Geologic Energy Management Division (CalGem) website (https://maps.conservation.ca.gov/doggr/wellfinder) to evaluate the potential for existing/former oil, gas, or geothermal wells on the Site or properties proximal to the Site. CalGem information indicates that no former or current wells are or were located within one mile of the Site.

4.2.3 County of San Diego Department of Agriculture, Weights and Measures

We submitted a request to the County of San Diego, Department of Agriculture, Weights and Measures (DAWM), Pesticide Use Enforcement Division regarding possible use of restricted pesticides/herbicides at the Site. That office maintains such records for approximately 4 years. The DAWM indicated that no record of restricted pesticide/herbicide use was reported for the site APNs for the period of 2017 through 2022.

4.2.4 San Diego Air Pollution Control District

We submitted a request to the San Diego Air Pollution Control District (APCD) for records pertaining to the Site. The APCD indicated that no records are on file for the site APNs.

4.2.5 County of San Diego Department of Environmental Health

We submitted a request to the DEH for records pertaining to the Site. A permit for eight borings and an accompanying technical report were provided. The documents provided by DEH are presented in Appendix D.

4.2.6 San Diego Gas and Electric Company

No transformers were observed onsite or were likely on the Site previously. Therefore, San Diego Gas & Electric Company was not contacted as part of this assessment.

4.3 Previous Documents/Reports

Following are summaries of documents pertaining to the Site.

Apex Companies, LLC - Phase I Environmental Site Assessment, Northeast Corner of Piraeus Street and Plato Place, Encinitas, California, dated September 19, 2019

Apex Companies, LLC performed a Phase I ESA for the Site in September of 2019. Apex concluded that their assessment revealed no current or historical RECs in connection with the Site. Apex considered the isolated inert debris observed on the Site as de minimis.

Geocon, Inc. – *Phase I and II Environmental Site Assessment Report, Piraeus Property, Encinitas, California* dated September 16, 2021.

We performed a Phase I and II ESA for the southern portion of the Site in September of 2021. The Phase II ESA was performed to assess site soils for the potential presence of pesticides and arsenic related to past agricultural use. We identified no evidence of RECs in connection with the Site.

5. HISTORICAL USE

This section summarizes information obtained from a variety of sources regarding the historical uses of the Site in an effort to identify those uses that could have led to RECs. The sources of information included historical aerial photographs, historical topographic maps, and an abstract of city directories provided by EDR.

5.1 Aerial Photographs

We reviewed historical aerial photographs for the years 1928, 1939, 1946, 1953, 1964, 1967, 1970, 1979, 1985, 1990, 1994, 1997, 2002, 2005, 2009, 2012 and 2016 (Appendix E) for indications of past land uses that had the potential to have impacted the Site through the use, storage or disposal of hazardous substances and/or petroleum products. The following table summarizes our observations of the Site and adjacent properties.

Y	0	bservations
Year	Site	Adjacent Properties
1928 (1" = 500')	The Site appears to have been vacant land with natural vegetation.	Adjacent properties appear to have been vacant land with natural vegetation.
1939 (1" = 500')	Conditions appear to have been similar to those observed on the 1928 aerial photograph.	Conditions appear to have been similar to those observed on the 1928 aerial photograph.
1946 (1" = 500')	Conditions appear to have been similar to those observed on the 1939 aerial photograph.	Conditions appear to have been similar to those observed on the 1939 aerial photograph.
1953 (1" = 500')	Conditions appear to have been similar to those observed on the 1946 aerial photograph.	Conditions appear to have been similar to those observed on the 1946 aerial photograph.
1964 (1" = 500")	Conditions appear to have been similar to those observed on the 1953 aerial photograph.	Conditions appear to have been similar to those observed on the 1953 aerial photograph with the exception that the properties adjacent to the east appear to have been developed with single-family residences.
1967 (1" = 500')	Conditions appear to have been similar to those observed on the 1964 aerial photograph.	Conditions appear to have been similar to those observed on the 1964 aerial photograph with the exception that the I-5 is now depicted adjacent to the west of the Site.
1970 (1" = 500')	Conditions appear to have been similar to those observed on the 1967 aerial photograph.	Conditions appear to have been similar to those observed on the 1967 aerial photograph.
1979 (1" = 500')	Conditions appear to have been similar to those observed on the 1970 aerial photograph with the exception that numerous dirt roads are present on the southern portion of the Site.	Conditions appear to have been similar to those observed on the 1970 aerial photograph.
1985 (1" = 500')	Conditions appear to have been similar to those observed on the 1979 aerial photograph.	Conditions appear to have been similar to those observed on the 1979 aerial photograph.
1990 (1" = 500')	Conditions appear to have been similar to those observed on the 1985 aerial photograph.	Conditions appear to have been similar to those observed on the 1985 aerial photograph.
1994 (1" = 500')	Conditions appear to have been similar to those observed on the 1990 aerial photograph.	Conditions appear to have been similar to those observed on the 1990 aerial photograph.

Voor	Observations			
Year	Site	Adjacent Properties		
1997 (1" = 500')	Conditions appear to have been similar to those observed on the 1994 aerial photograph.	Conditions appear to have been similar to those observed on the 1994 aerial photograph.		
2002 (1" = 500')	Conditions appear to have been similar to those observed on the 1997 aerial photograph.	Conditions appear to have been similar to those observed on the 1997 aerial photograph.		
2005 (1" = 500')	Conditions appear to have been similar to those observed on the 2002 aerial photograph.	Conditions appear to have been similar to those observed on the 2002 aerial photograph.		
2009 (1" = 500')	Conditions appear to have been similar to those observed on the 2005 aerial photograph.	Conditions appear to have been similar to those observed on the 2005 aerial photograph.		
2012 (1" = 500')	Conditions appear to have been similar to those observed on the 2009 aerial photograph.	Conditions appear to have been similar to those observed on the 2009 aerial photograph.		
2016 (1" = 500')	Conditions appear to have been similar to those observed on the 2012 aerial photograph.	Conditions appear to have been similar to those observed on the 2012 aerial photograph.		

We observed no conditions on or uses of the Site or adjoining properties on the historical aerial photographs with the potential to have caused an REC at the Site.

5.2 Topographic Maps

We reviewed historical topographic maps for the years 1893, 1898, 1901, 1947, 1948, 1949, 1968, 1975, 1997 and 2012 (Appendix F). The following table summarizes observations of the Site and adjacent properties on the historical topographic maps.

Year	Observations			
1 ear	Site	Adjacent Properties		
1893 (1:62,500)	No structures or land use are depicted on the Site.	No structures or land use are depicted on the adjacent properties.		
1898 (1:62,500)	Conditions are similar to those depicted on the 1893 topographic map.	Conditions are similar to those depicted on the 1893 topographic map.		
1901 (1:62,500)	Conditions are similar to those depicted on the 1898 topographic map.	Conditions are similar to those depicted on the 1898 topographic map.		

3 7	Observations			
Year	Site	Adjacent Properties		
1947 (1:50,000)	Conditions are similar to those depicted on the 1901 topographic map.	Conditions are similar to those depicted on the 1901 topographic map.		
1948 (1:24,000)	Conditions are similar to those depicted on the 1947 topographic map with the exception that the Site is shaded green indicating natural vegetation.	Conditions are similar to those depicted on the 1947 topographic map with the exception that the adjacent properties to the north and south are shaded green indicating natural vegetation.		
1949 (1:24,000)	Conditions are similar to those depicted on the 1948 topographic map.	Conditions are similar to those depicted on the 1948 topographic map.		
1968 (1:24,000)	Conditions are similar to those depicted on the 1949 topographic map.	Conditions are similar to those depicted on the 1949 topographic map with the exception that the I-5 is now depicted adjacent to the west of the Site, and multiple structures are now depicted to the east of the Site.		
1975 (1:24,000)	Conditions are similar to those depicted on the 1968 topographic map.	Conditions are similar to those depicted on the 1968 topographic map.		
1997 (1:24,000)	Conditions are similar to those depicted on the 1975 topographic map.	Conditions are similar to those depicted on the 1975 topographic map with the exception that the adjacent properties are shaded pink indicating an urban environment.		
2012 (1:24,000)	No shading or structures are depicted.	No shading or structures are depicted.		

The historical topographic maps depict no conditions, structures, or uses on the Site or adjacent properties that would suggest the presence of RECs.

5.3 City Directories

EDR prepared an abstract of city directories including city, cross-reference, and telephone directories summarized in the *EDR-City Directory Image Report* dated February 7, 2022. The directories were reviewed at approximately 5-year intervals, if available, from 1971 to 2017. A copy of the EDR city directory abstract including information regarding offsite facilities is in Appendix G. The city directory lists residents along Plato Place and Piraeus Street, none of which are suspected of having caused an REC at the Site.

6. SITE RECONNAISSANCE

This section summarizes observations of the Site and surrounding properties made during the site reconnaissance.

6.1 Methodology and Limiting Conditions

Cole E. Mikesell, Senior Staff Geologist with Geocon, performed the site reconnaissance unaccompanied on February 7, 2022, by walking the Site. Mr. Mikesell performed the offsite survey by observing adjacent properties from the Site and adjacent public streets. Weather on the day of the site reconnaissance was clear with temperatures in the mid-70s. Photographs of various site features and offsite properties are appended. Figure 2 is a Site Plan illustrating selected site features.

6.2 General Site Setting

The Site is located in an area of predominantly residential use with nearby transportation (I-5). The Site is surrounded by undeveloped land to the north and south.

6.3 Onsite Survey

The Site is essentially an undeveloped hillside with natural vegetation that generally slopes to the north on the southern portion of the Site and slopes to the south on the northern portion of the Site. (Photographs 1 through 11). Some de minimis debris was observed in the central portion of the Site (Photograph 12). A concrete brow ditch is located along the western boundary of the Site (Photographs 13 and 14).

We observed no odors, pools of liquid, significantly stained soil or distressed vegetation on the Site. We observed no evidence of RECs on the Site.

6.4 Offsite Survey

Properties within the site vicinity include:

- **North:** Undeveloped land (Photograph 15).
- **South:** Undeveloped land beyond which are residential homes (Photograph 16).
- **East:** Residential homes (Photographs 17 through 19).
- West: Piraeus Street beyond which is I-5 (Photograph 20).

We observed no evidence of RECs on the surrounding properties.

7. INTERVIEWS

The current property owner representative, Damien Mavis, reported via a site owner/occupant questionnaire (Appendix B) that the Site is vacant land. Mr. Cannon reported that the site had been used for agriculture in the past. Mr. Shepherd contacted Mr. Cannon to inquire specifically about pesticide use on the Site and was informed to assume they were applied. As discussed in Section 4.3, we performed a Phase II ESA to assess the Site for the potential presence of pesticides and arsenic in soil based on the information provided by Mr. Cannon. Our assessment identified no environmental impacts to the Site related to past agricultural use.

8. SUMMARY OF FINDINGS

The following table summarizes our findings and opinions regarding the Site, including known or suspect RECs, CRECs, HRECs, and de minimis environmental conditions.

Assessment Category	Observed (Y/N)	(REC/ CREC/ HREC/ DM or None)	Recommended Actions	Report Section(s)
Hazardous Substances/Petroleum Products	N	N	NFA	
Hazardous Wastes	N	N	NFA	
Non-Hazardous Wastes	N	N	NFA	
Aboveground/Underground Storage Tanks	N	N	NFA	
Unidentified Substance Containers	N	N	NFA	
Equipment Potentially Containing PCBs	N	N	NFA	
Wastewater Systems	N	N	NFA	
Evidence of Releases	N	N	NFA	
Pools of Liquid, Pits, Ponds, Lagoons	N	N	NFA	
Wells	N	N	NFA	
Other Site Issues	N	N	NFA	
Nearby Properties	N	N	NFA	
Historical Land Use – Site	Y	N	NFA	4.3, 7
Historical Land Use – Nearby Properties	N	N	NFA	

Recommended Action:

AA = Additional action recommended. NFA = No further action required at this time.

DM = De minimis condition where additional activities do not appear warranted at this time.

As discussed previously in Sections 4.3 and 7, the property owner representative stated in the questionnaire that the Site had been utilized for agricultural purposes. We performed a Phase II ESA of the Site soil in relation to the past agricultural use of the Site in September of 2021. Our investigation identified no environmental impacts to the Site related to past agricultural use.

9. CONCLUSIONS AND RECOMMENDATIONS

We have performed a Phase I ESA, in general conformance with the scope and limitations of ASTM E 1527-13, of the 11.85-acre property located northeast of the intersection of Piraeus Street and Plato Place in Encinitas, California. The San Diego County APNs for the Site are 216-110-35 and 254-144-01.

This Phase I ESA identified no evidence of RECs in connection with the Site. Therefore, additional environmental assessment does not appear to be warranted at this time.

If soil staining or petroleum odors are observed during grading observations, we recommend retaining Geocon to observe and possibly sample areas of potential impact to determine if further action is warranted. Although not anticipated, any undocumented subsurface structures or areas of apparent contamination encountered during site redevelopment activities including septic tanks, USTs, wells, etc. should be properly abandoned/removed in accordance with San Diego County regulatory requirements.

10. REFERENCES

- Air Pollution Control District, Freddie Morrison, Permit Processing, electronic mail communication, February 7, 2022.
- American Society for Testing and Materials Designation E 1527-13 Standard Practice for Environmental Site Assessments: Phase I Environmental Site Assessment Process, 2013.
- Apex Companies, LLC Phase I Environmental Site Assessment, Northeast Corner of Piraeus Street and Plato Place, Encinitas, California, September 19, 2019
- California Department of Water Resources, Water Data Library, http://www.water.ca.gov/waterdatalibrary/, 2022.
- California Division of Oil, Gas & Geothermal Resources. Website database, District 1, https://maps.conservation.ca.gov/doggr/wellfinder/#close, 2022.
- California State Water Resources Control Board, GeoTracker website, http://geotracker.waterboards.ca.gov/, 2022.
- California State Water Resources Control Board, San Diego Region Basin Plan website, http://www.waterboards.ca.gov/sandiego/water_issues/programs/basin_plan/docs/update0828 12/Chpt_2_2012.pdf, February, 2022.
- Department of Agriculture, Weights, and Measures, Gemma Bilog, electronic mail communication, February 8, 2022.
- Department of Environmental Health, County of San Diego, Edwin Andrus, personal communication, February 3, 2022.
- Department of Toxic Substance Control EnviroStor website, http://www.envirostor.dtsc.ca.gov, 2022.
- Geocon, Inc. Geotechnical Investigation, Piraeus Point, Encinitas, California dated January 31, 2022.
- Norris, R. M. and Webb, R. W., *Geology of California* (2nd edn). New York: John Wiley & Sons, Inc., 1990.
- United States Geological Survey, Encinitas, California, 7.5-minute Topographic Map, 2018.
- United States Department of Agriculture Natural Resources Conservation Service, Web Soil Survey, http://websoilsurvey.nrcs.usda.gov/app/HomePage.htm, 2022.

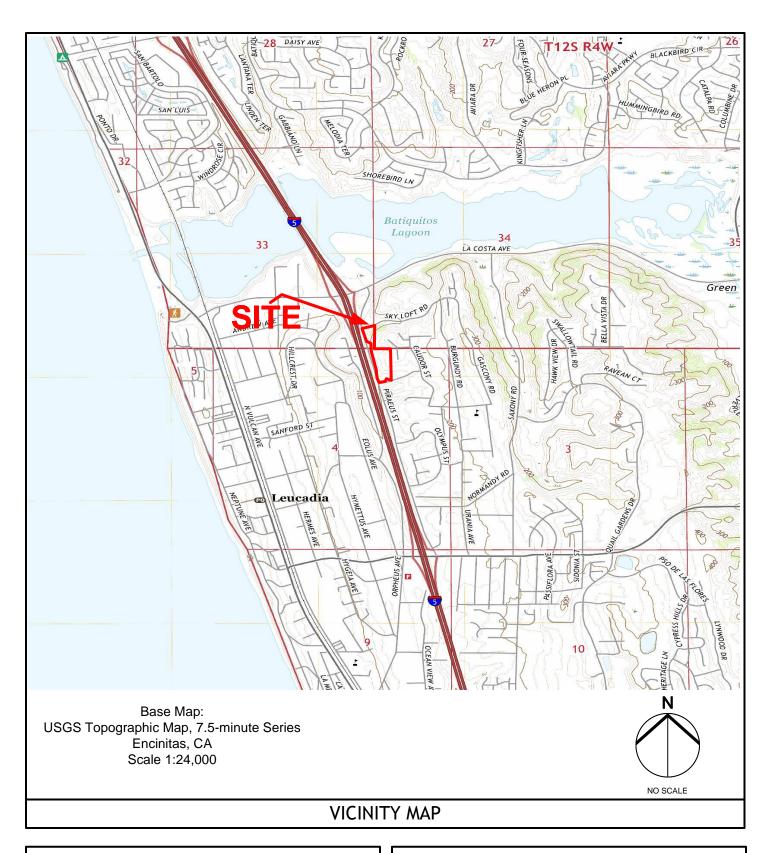
Project No. G2307-62-04A - 18 - February 15, 2022

11. QUALIFICATIONS

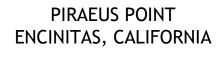
This Phase I ESA report was prepared by Cole E. Mikesell with oversight by Troy K. Reist, CEG. We declare that, to the best of our professional knowledge and belief, we meet the definition of Environmental Professional as defined in Section 312.10 of 40 CFR Part 312. We have the specific qualifications based on education, training, and experience, to assess a property of the nature, history, and setting of the subject property. We have developed and performed the all appropriate inquiries in conformance with the standards and practices set forth in 40 CFR Part 312.

Mr. Mikesell has a BS degree in Geology with an emphasis in Environmental Geosciences. Mr. Mikesell is a certified Geologist-In-Training in the State of California. Mr. Mikesell has 5 years of experience in the geotechnical and environmental consulting industry. He has performed exploratory drilling, infiltration testing, foundation and earthworks observation, and prepared Phase I and Phase II ESAs throughout southern California.

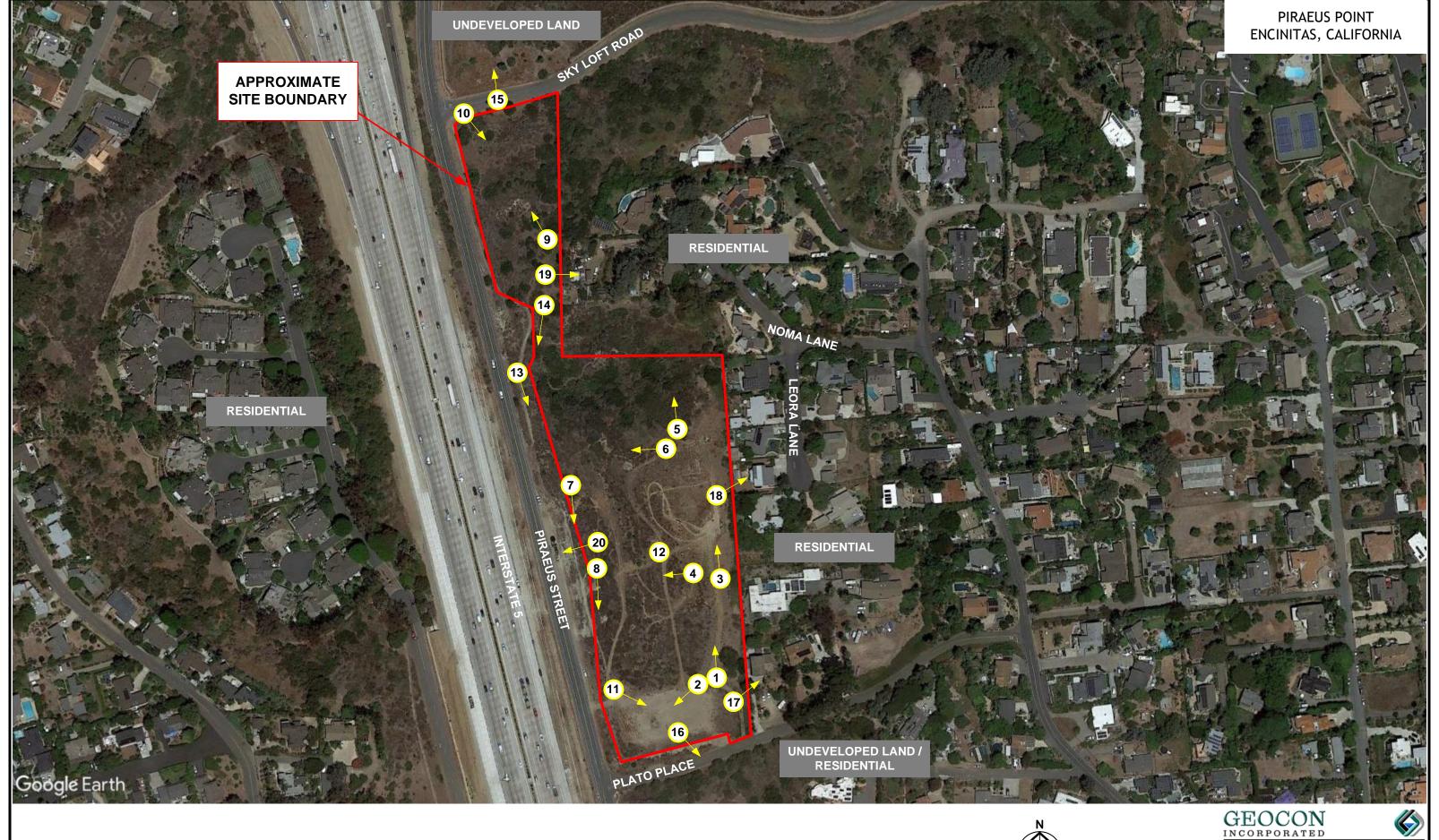
Mr. Reist is a Professional Geologist and Certified Engineering Geologist, with a BS degree in Geology and has over 24 years of experience in the geotechnical and environmental consulting industry in California. Mr. Reist investigates, remediates and manages geotechnical and environmental issues on residential, commercial, industrial, and agricultural properties throughout southern California.







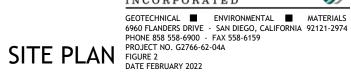
FEBRUARY 2022 | PROJECT NO. G2307-62-04A | FIG. 1



GEOCON LEGEND









Photograph #1
View to the north along the eastern boundary of the Site.



Photograph #2
View to the southwest across the southern portion of the Site.



PIRAEUS POINT ENCINITAS, CALIFORNIA



Photograph #3
View to the north along the eastern boundary of the Site.



Photograph #4
View to the west across the central portion of the Site.



PIRAEUS POINT ENCINITAS, CALIFORNIA



Photograph #5
View to the north across a canyon that divides the southern and northern portions of the Site.



Photograph #6
View to the west across the central portion of the Site.



PIRAEUS POINT ENCINITAS, CALIFORNIA



Photograph #7
View to the south along the western boundary of the Site.



Photograph #8
View to the south along the western boundary of the Site.



PIRAEUS POINT ENCINITAS, CALIFORNIA



Photograph #9
View to the northeast across the northern portion of the Site.



Photograph #10
View to the southeast across the northern boundary of the Site.



PIRAEUS POINT ENCINITAS, CALIFORNIA



Photograph #11
View to the southeast across the southern portion of the Site.



Photograph #12
Debris present in the central portion of the Site.



PIRAEUS POINT ENCINITAS, CALIFORNIA



Photograph #13
Concrete brow ditch along the western boundary of the Site.



Photograph #14
Concrete brow ditch along the western boundary of the Site.



PIRAEUS POINT ENCINITAS, CALIFORNIA



Photograph #15
Undeveloped land adjacent to the north of the Site.



Photograph #16
Undeveloped land, beyond which are residential homes adjacent to the south of the Site.



PIRAEUS POINT ENCINITAS, CALIFORNIA



Photograph #17
Residential homes adjacent to the east of the Site.



Photograph #18
Residential homes adjacent to the east of the Site.



SITE PHOTOGRAPHS

PIRAEUS POINT ENCINITAS, CALIFORNIA

PROJECT NO. G2307-62-04A



Photograph #19
Residential homes adjacent to the east of the Site.



Photograph #20
Piraeus Street, beyond which is Interstate 5 adjacent to the west of the Site.

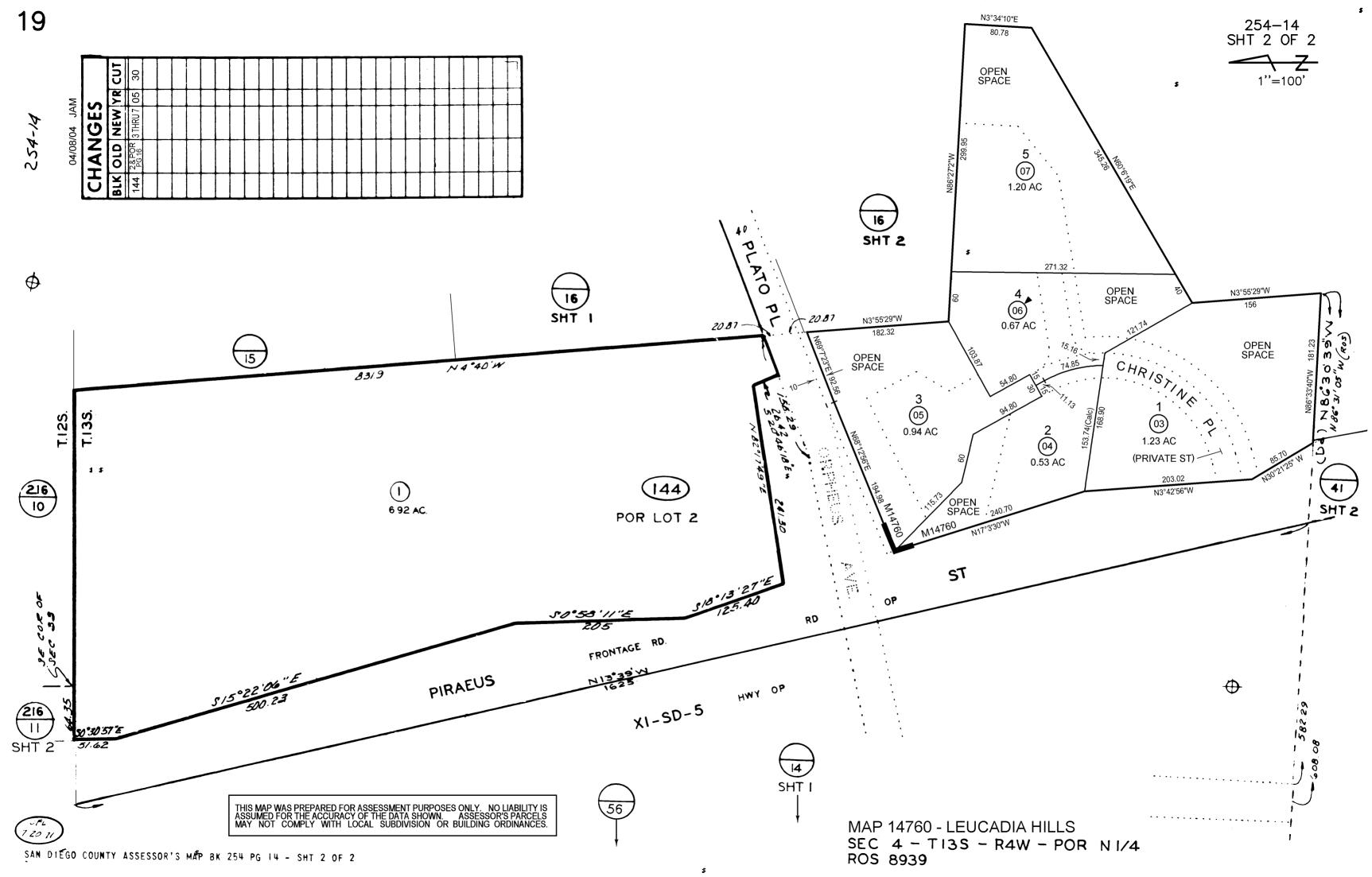


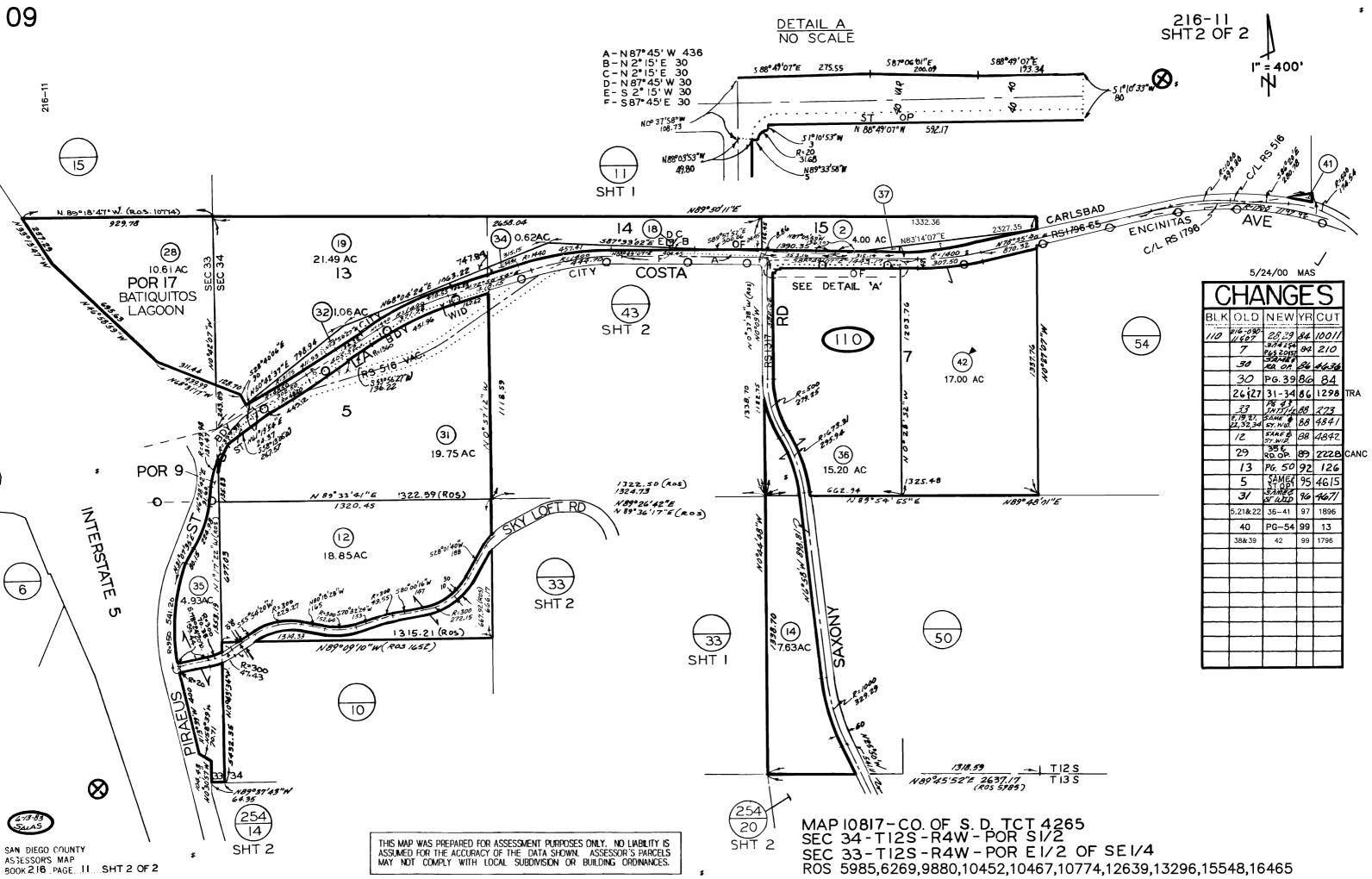
SITE PHOTOGRAPHS

PIRAEUS POINT ENCINITAS, CALIFORNIA

PROJECT NO. G2307-62-04A

APPENDIX A





APPENDIX B

CLIENT-PROVIDED INFORMATION FOR THE SITE

Site: Piraeus Point, Encinitas, CA; Project No. G2307-62-04A

*Please elaborate on any question answered "yes." If the question does not apply to the site, please answer "N/A".

1. If possible, please provide us with the title, appraisal, or sale agreement records to review and discuss in the Phase I ESA.

Updated PTR attached to email with this completed, signed questionnaire.

- 2. Are you aware of any environmental liens or activity and use limitations associated with the Site? No.
- 3. Do you have any specialized knowledge of the Site? No.
- 4. Please provide any commonly known or reasonably ascertainable information about the Site.
- 5. Who currently owns, manages, and operates the Site? Harry Cannon
- 6. Has the monetary value of the Site been reduced due to environmental issues associated with the Site or adjacent properties?

No.

7. Why are you requesting a Phase I ESA for the Site? City of Encinitas requires updated Phase I with application submittal.

David W. Shepherd	_2/7/2022	
NAME (IN PRINT)	DATE	

SIGNATURE

Director of Entitlements
COMPANY NAME AND TITLE

Please feel free to contact me if you have any questions. When complete, return the questionnaire via email or fax: Mr. Cole Mikesell Geocon Incorporated Cmikesell@geoconinc.com (619) 788-3750 PHONE (858) 558-6159 FAX

PROPERTY BACKGROUND INFORMATION QUESTIONNAIRE FOR SITE OWNER, OCCUPANT, OR REPRESENTATIVE

Site: Piraeus Point, Encinitas, CA; Project No. G2307-62-04A

*Please elaborate on any question answered "yes." If the question does not apply to the site, please answer "N/A".
1) Describe the current uses of the Site. Vacant
2) How long has the Site been used for these purposes? Over 20 years
3) How long have you occupied the Site? Vacant
4) List the existing structures on the property and their age. None
5) Describe the past uses, owners, and operators of the Site. (Be as detailed as possible and note approximate time periods.) 254-144-01 - Past agricultural USE 216-110-35- Unknown 6) Utilities including electricity, natural gas, water, sewer, and trash removal are provided to the Site by which utility/companies.
Water - Sewer - Electricity - Natural Gas - Trash -
7) What type of heating, ventilating, and air conditioning (HVAC) system is located at the Site and how is the HVAC system powered? \sim 0 \sim 0
8) Have the Site or adjoining properties been used for industrial activities, such the following? (Please note that an adjoining property is a property that is contiguous with, or directly across the street from the Site.) Gasoline Station [] Yes [] No Printing Facility [] Yes [] No Metal Plating Manufacturing [] Yes [] No Landfill [] Yes [] No Motor Repair Facility [] Yes [] No Dry Cleaners [] Yes [] No Junkyard [] Yes [] No Waste Treatment [] Yes [] No Storage, Disposal, or Recycling Facility [] Yes [] No

Describe other industrial activities, if any. None
9) Have any hazardous substances, petroleum products, unidentified waste materials, tires, automotive or industrial batteries, or other waste materials been dumped aboveground, buried, or burned on the Site?
[] Yes [/No
10) Have any of the following items been stored on the Site in containers greater than 5 gallons?
Paint [] Yes [/] No Chemicals [] Yes [/] No Pesticides [] Yes [/] No
11) Are hazardous wastes generated at the Site? If yes, describe the means of disposal and frequency of disposal.
[] Yes [/] No
12) Have petroleum products been stored on the Site or transferred across the Site in pipelines, either above or belowground?
[] Yes [/No
13) Has fill dirt been brought onto the Site from an offsite source?
[]Yes[]No Unknown, city/county graded portions of Sout Property due to Land slide
14) Is there evidence that the fill dirt in Question 13 may be contaminated?
[] Yes NNo
15) Are there currently any pits, ponds, or lagoons on the Site?
[] Yes N No
16) Have any pits, ponds, or lagoons previously existed on the Site?
[] Yes No
17) Are there currently areas on the Site with stained soil?
[] Yes [No

18) Have stained soils previously existed on the Site?
[] Yes 📉 No
19) Do chemical-containing underground or aboveground storage tanks exist, or have they existed previously on the Site?
[] Yes [No
20) Do fill pipes, vent pipes, or access ways indicating the presence of current or former underground storage tanks exist on the Site?
[] Yes [No
21) Have fill pipes or vent pipes which may indicate the presence of a current or former underground storage tank been removed from the Site?
[] Yes [N] No
22) Are floor drains stained with anything other than water in any area on the Site?
[] Yes N No N/A
23) Do floor drains on the Site emit foul odors?
[] Yes No NA
24) Is the Site served by a private well or a non-public water source?
[] Yes [] No
25) Are contaminants known to exist in any private well or non-public water system serving the Site?
[] Yes [] No N/A
26) Does the Site discharge wastewater, other than domestic wastewater or storm water, into the sewer?
[] Yes [] No
27) Other than permission for domestic hookup, have any city, county, or local permits for wastewater discharge been issued to the Site? [] Yes [NNo

28) Does a septic tank exist, or has one existed previously on the Site?
[] Yes [] No
29) Do cesspools or cisterns currently exist on the Site?
[] Yes No
30) Have cesspools or cisterns previously existed on the Site?
[] Yes No
31) Other than storm water, does the Site discharge waste water onto the neighboring Site?
[] Yes No
32) Is there a transformer or capacitor that may contain PCBs on the Site?
[] Yes No
33) Is there hydraulic equipment such as automobile lifts or elevators on the Site?
[] Yes [] No
34) Are PCBs contained in hydraulic oil associated with hydraulic equipment located on the Site?
[] Yes No
35) Has an asbestos and/or lead-based paint survey been conducted at the Site? If so, what were the findings?
[] Yes [No
36) Other than small quantities of legal pesticides used for landscape maintenance (e.g., Roundup), have pesticides, herbicides, or insecticides been applied on the Site? [] Yes No
37) Are you aware of any environmental liens against the Site that are filed or recorded under federal, tribal state, or local law?
[] Yes No

38) Have any environmental violations or citations associated with activities conducted on the Site been issued?
[] Yes No
39) Has the Site been included in other environmental assessments? If so, can copies of the reports be provided?
[] Yes No
40) Have other environmental assessments identified hazardous substances or petroleum products that exist, or may have existed on the Site?
[] Yes No
41) Are there any pending lawsuits that involve the release or threatened release of hazardous substances associated with the Site?
[] Yes No
42) Are you aware of any activity and land use limitations, such as engineering controls, land use restrictions or institutional controls that are in place on the Site and/or have been filed or recorded in a registry under federal, tribal, state or local law?
[] Yes No
43) Are you aware of any commonly known or reasonably ascertainable information about the Site that would help the environmental professional to identify conditions indicative of hazardous substance releases or threatened hazardous substance releases?
[] Yes No
44) Do you have any specialized knowledge or experience related to the Site or nearby properties, including the knowledge of the chemicals and processes used by this type of business?
[] Yes No
45) Based in your knowledge or experience related to the Site, are there any obvious indicators that point to the presence or likely presence of contamination at the Site?
[] Yes [No

46) If the purchase price of the Site was below fair market value, did this occur because contamination was/is known or believed to be present on the Site?

[] Yes [] No [N/A

NAME (IN PRINT)

DATE

SIGNATURE

[] Owner [] Occupant MOwner Representative

Please feel free to contact me if you have any questions. When complete, return the questionnaire via email or fax:

> Mr. Cole Mikesell Geocon Incorporated Cmikesell@geoconinc.com (619) 788-3750 PHONE (858) 558-6159 FAX

APPENDIX C

Piraeus Point Piraeus Street/Plato Place Encinitas, CA 92024

Inquiry Number: 6844503.2s

February 03, 2022

The EDR Radius Map™ Report with GeoCheck®



6 Armstrong Road, 4th floor Shelton, CT 06484 Toll Free: 800.352.0050 www.edrnet.com

TABLE OF CONTENTS

SECTION	PAGE
Executive Summary	ES1
Overview Map.	2
Detail Map.	3
Map Findings Summary	4
Map Findings	9
Orphan Summary	94
Government Records Searched/Data Currency Tracking	GR-1
GEOCHECK ADDENDUM	
Physical Setting Source Addendum	A-1
Physical Setting Source Summary	A-2
Physical Setting SSURGO Soil Map.	A-5
Physical Setting Source Map	A-15
Physical Setting Source Map Findings	A-17
Physical Setting Source Records Searched	PSGR-1

Thank you for your business.Please contact EDR at 1-800-352-0050 with any questions or comments.

Disclaimer - Copyright and Trademark Notice

This Report contains certain information obtained from a variety of public and other sources reasonably available to Environmental Data Resources, Inc. It cannot be concluded from this Report that coverage information for the target and surrounding properties does not exist from other sources. NO WARRANTY EXPRESSED OR IMPLIED, IS MADE WHATSOEVER IN CONNECTION WITH THIS REPORT. ENVIRONMENTAL DATA RESOURCES, INC. SPECIFICALLY DISCLAIMS THE MAKING OF ANY SUCH WARRANTIES, INCLUDING WITHOUT LIMITATION, MERCHANTABILITY OR FITNESS FOR A PARTICULAR USE OR PURPOSE. ALL RISK IS ASSUMED BY THE USER. IN NO EVENT SHALL ENVIRONMENTAL DATA RESOURCES, INC. BE LIABLE TO ANYONE, WHETHER ARISING OUT OF ERRORS OR OMISSIONS, NEGLIGENCE, ACCIDENT OR ANY OTHER CAUSE, FOR ANY LOSS OF DAMAGE, INCLUDING, WITHOUT LIMITATION, SPECIAL, INCIDENTAL, CONSEQUENTIAL, OR EXEMPLARY DAMAGES. ANY LIABILITY ON THE PART OF ENVIRONMENTAL DATA RESOURCES, INC. IS STRICTLY LIMITED TO A REFUND OF THE AMOUNT PAID FOR THIS REPORT. Purchaser accepts this Report "AS IS". Any analyses, estimates, ratings, environmental risk levels or risk codes provided in this Report are provided for illustrative purposes only, and are not intended to provide, nor should they be interpreted as providing any facts regarding, or prediction or forecast of, any environmental risk for any property. Only a Phase I Environmental Site Assessment performed by an environmental professional can provide information regarding the environmental risk for any property. Additionally, the information provided in this Report is not to be construed as legal advice.

Copyright 2020 by Environmental Data Resources, Inc. All rights reserved. Reproduction in any media or format, in whole or in part, of any report or map of Environmental Data Resources, Inc., or its affiliates, is prohibited without prior written permission.

EDR and its logos (including Sanborn and Sanborn Map) are trademarks of Environmental Data Resources, Inc. or its affiliates. All other trademarks used herein are the property of their respective owners.

A search of available environmental records was conducted by Environmental Data Resources, Inc (EDR). The report was designed to assist parties seeking to meet the search requirements of EPA's Standards and Practices for All Appropriate Inquiries (40 CFR Part 312), the ASTM Standard Practice for Environmental Site Assessments (E1527-21), the ASTM Standard Practice for Environmental Site Assessments for Forestland or Rural Property (E 2247-16), the ASTM Standard Practice for Limited Environmental Due Diligence: Transaction Screen Process (E 1528-14) or custom requirements developed for the evaluation of environmental risk associated with a parcel of real estate.

TARGET PROPERTY INFORMATION

ADDRESS

PIRAEUS STREET/PLATO PLACE ENCINITAS, CA 92024

COORDINATES

Latitude (North): 33.0792250 - 33⁴ 4 45.21" Longitude (West): 117.2951480 - 117¹ 17' 42.53"

Universal Tranverse Mercator: Zone 11 UTM X (Meters): 472452.5 UTM Y (Meters): 3659917.2

Elevation: 158 ft. above sea level

USGS TOPOGRAPHIC MAP ASSOCIATED WITH TARGET PROPERTY

Target Property Map: 12015887 ENCINITAS, CA

Version Date: 2018

AERIAL PHOTOGRAPHY IN THIS REPORT

Portions of Photo from: 20140603 Source: USDA

MAPPED SITES SUMMARY

Target Property Address: PIRAEUS STREET/PLATO PLACE ENCINITAS, CA 92024

Click on Map ID to see full detail.

MAP ID	SITE NAME	ADDRESS		ELATIVE LEVATION	DIST (ft. & mi.) DIRECTION
1	NAYLOR AUTO REPAIR	1651 CAUDOR ST	RCRA-SQG, FINDS, ECHO	Higher	640, 0.121, East
2	GEORGEANNE & ANDRES	511 NANTUCKET CT	RCRA NonGen / NLR	Lower	772, 0.146, WNW
3	1540 CAUDOR STREET	1540 CAUDOR STREET	CPS-SLIC, CERS	Higher	889, 0.168, SE
A4	MELISSA MACKEWIZZ	1499 HYMETTUS AVENUE	RCRA NonGen / NLR	Lower	1105, 0.209, SW
B5	ALAIN BAYOUD	1722 BURGUNDY ROAD	RCRA NonGen / NLR	Higher	1111, 0.210, ENE
B6	STEVE & BEVERLY ENEW	1730 BURGUNDY RD	RCRA NonGen / NLR	Higher	1142, 0.216, NE
B7	ENEWOLD, STEVEN & BE	1730 BURGUNDY ROAD	RCRA NonGen / NLR	Higher	1142, 0.216, NE
8	NATALIE CAUDILLO	408 ANDREW AVE	RCRA NonGen / NLR	Lower	1231, 0.233, WNW
9	JAIME SIMON	1714 EOLUS AVE	RCRA NonGen / NLR	Lower	1254, 0.237, West
A10	PROPOSED 19 UNIT SUB	1492 HYMETTUS AVENUE	SAN DIEGO CO. SAM, CPS-SLIC, DEED, CHMIRS, CIWQS	, Lower	1270, 0.241, SW
C11	LA COSTA CHEVRON	540 LA COSTA AV	LUST, Cortese, NPDES	Lower	1441, 0.273, NW
C12	CHEVRON STATION #956	540 LA COSTA AVE	SAN DIEGO CO. SAM, San Diego Co. HMMD, CERS HAZ	Lower	1441, 0.273, NW
D13	LA COSTA HOTEL	516 LA COSTA AVE	CPS-SLIC, CERS	Lower	1506, 0.285, NW
D14	WESTON FAMILY TRUST	510 LA COSTA AVENUE	CPS-SLIC, HAZNET, CERS, HWTS	Lower	1625, 0.308, NW
15	OLYMPUS ROAD BURNSIT	600 BLK OLYMPUS ROAD	SWF/LF, CERS	Lower	1775, 0.336, SSE
16	COCA COLA BOTTLING T	NONE HWY I5 NORTH OF	CPS-SLIC, CERS	Lower	1966, 0.372, NW
E17	BARRETT AMERICAN	236 ANDREW AV	LUST, SAN DIEGO CO. SAM, Cortese, SAN DIEGO CO	Lower	2389, 0.452, WNW
E18	EATON BEACH ESTATES,	224 ANDREW AV	SAN DIEGO CO. SAM, CPS-SLIC, San Diego Co. HMMD,	Lower	2467, 0.467, WNW

TARGET PROPERTY SEARCH RESULTS

The target property was not listed in any of the databases searched by EDR.

LUCIS_____Land Use Control Information System US ENG CONTROLS_____Engineering Controls Sites List

DATABASES WITH NO MAPPED SITES

No mapped sites were found in EDR's search of available ("reasonably ascertainable ") government records either on the target property or within the search radius around the target property for the following databases:

STANDARD ENVIRONMENTAL RECORDS

Lists of Federal NPL (Sup	perfund) sites
NPL	National Priority List
	Proposed National Priority List Sites
NPL LIENS	Federal Superfund Liens
Lists of Federal Delisted	NPL sites
Delisted NPL	National Priority List Deletions
Lists of Federal sites sub	eject to CERCLA removals and CERCLA orders
FEDERAL FACILITY	Federal Facility Site Information listing
	Superfund Enterprise Management System
Lists of Federal CERCLA	sites with NFRAP
SEMS-ARCHIVE	Superfund Enterprise Management System Archive
Lists of Federal RCRA fac	cilities undergoing Corrective Action
CORRACTS	Corrective Action Report
Lists of Federal RCRA TS	SD facilities
RCRA-TSDF	RCRA - Treatment, Storage and Disposal
Lists of Federal RCRA ge	enerators
RCRA-LQG	RCRA - Large Quantity Generators
RCRA-VSQG	RCRA - Very Small Quantity Generators (Formerly Conditionally Exempt Small Quantity Generators)
Federal institutional cont	rols / engineering controls registries

US INST CONTROLS...... Institutional Controls Sites List

Federal ERNS list

ERNS..... Emergency Response Notification System

Lists of state- and tribal (Superfund) equivalent sites

RESPONSE...... State Response Sites

Lists of state- and tribal hazardous waste facilities

ENVIROSTOR_____ EnviroStor Database

Lists of state and tribal leaking storage tanks

INDIAN LUST..... Leaking Underground Storage Tanks on Indian Land

Lists of state and tribal registered storage tanks

FEMA UST..... Underground Storage Tank Listing

UST..... Active UST Facilities

AST...... Aboveground Petroleum Storage Tank Facilities INDIAN UST...... Underground Storage Tanks on Indian Land

Lists of state and tribal voluntary cleanup sites

VCP...... Voluntary Cleanup Program Properties

INDIAN VCP..... Voluntary Cleanup Priority Listing

Lists of state and tribal brownfield sites

BROWNFIELDS_____ Considered Brownfieds Sites Listing

ADDITIONAL ENVIRONMENTAL RECORDS

Local Brownfield lists

US BROWNFIELDS..... A Listing of Brownfields Sites

Local Lists of Landfill / Solid Waste Disposal Sites

WMUDS/SWAT..... Waste Management Unit Database

SWRCY..... Recycler Database

HAULERS...... Registered Waste Tire Haulers Listing

INDIAN ODI...... Report on the Status of Open Dumps on Indian Lands

ODI..... Open Dump Inventory

DEBRIS REGION 9..... Torres Martinez Reservation Illegal Dump Site Locations

IHS OPEN DUMPS..... Open Dumps on Indian Land

Local Lists of Hazardous waste / Contaminated Sites

US HIST CDL Delisted National Clandestine Laboratory Register

HIST Cal-Sites Historical Calsites Database

SCH..... School Property Evaluation Program

CDL..... Clandestine Drug Labs

San Diego Co. HMMD..... Hazardous Materials Management Division Database

Toxic Pits...... Toxic Pits Cleanup Act Sites

CERS HAZ WASTE..... CERS HAZ WASTE

US CDL...... National Clandestine Laboratory Register

AQUEOUS FOAM...... Former Fire Training Facility Assessments Listing

PFAS Contamination Site Location Listing

Local Lists of Registered Storage Tanks

SWEEPS UST..... SWEEPS UST Listing

HIST UST..... Hazardous Substance Storage Container Database CERS TANKS...... California Environmental Reporting System (CERS) Tanks CA FID UST...... Facility Inventory Database

Local Land Records

LIENS..... Environmental Liens Listing LIENS 2..... CERCLA Lien Information

Records of Emergency Release Reports

HMIRS_____ Hazardous Materials Information Reporting System CHMIRS..... California Hazardous Material Incident Report System

LDS..... Land Disposal Sites Listing

Other Ascertainable Records

FUDS..... Formerly Used Defense Sites DOD...... Department of Defense Sites

SCRD DRYCLEANERS...... State Coalition for Remediation of Drycleaners Listing

US FIN ASSUR..... Financial Assurance Information

EPA WATCH LIST..... EPA WATCH LIST

2020 COR ACTION........... 2020 Corrective Action Program List

TSCA..... Toxic Substances Control Act

TRIS_____ Toxic Chemical Release Inventory System

SSTS..... Section 7 Tracking Systems ROD...... Records Of Decision RMP..... Risk Management Plans

RAATS_____RCRA Administrative Action Tracking System

PRP...... Potentially Responsible Parties PADS..... PCB Activity Database System

ICIS......Integrated Compliance Information System

Act)/TSCA (Toxic Substances Control Act)

..... Material Licensing Tracking System COAL ASH DOE..... Steam-Electric Plant Operation Data

COAL ASH EPA..... Coal Combustion Residues Surface Impoundments List

PCB TRANSFORMER...... PCB Transformer Registration Database

RADINFO...... Radiation Information Database

HIST FTTS..... FIFRA/TSCA Tracking System Administrative Case Listing

DOT OPS...... Incident and Accident Data

CONSENT..... Superfund (CERCLA) Consent Decrees

INDIAN RESERV..... Indian Reservations

FUSRAP..... Formerly Utilized Sites Remedial Action Program

UMTRA...... Uranium Mill Tailings Sites

LEAD SMELTERS..... Lead Smelter Sites

US AIRS..... Aerometric Information Retrieval System Facility Subsystem

US MINES..... Mines Master Index File ABANDONED MINES..... Abandoned Mines

FINDS______Facility Index System/Facility Registry System DOCKET HWC______Hazardous Waste Compliance Docket Listing

UXO..... Unexploded Ordnance Sites

ECHO Enforcement & Compliance History Information

FUELS PROGRAM..... EPA Fuels Program Registered Listing

Financial Assurance Information Listing

HAZNET..... Facility and Manifest Data

ICE.....ICE

HIST CORTESE...... Hazardous Waste & Substance Site List HWP..... EnviroStor Permitted Facilities Listing

HWT...... Registered Hazardous Waste Transporter Database

MINES..... Mines Site Location Listing

MWMP..... Medical Waste Management Program Listing

NPDES Permits Listing

PEST LIC...... Pesticide Regulation Licenses Listing PROC...... Certified Processors Database

UIC_____UIC Listing

WIP..... Well Investigation Program Case List MILITARY PRIV SITES...... MILITARY PRIV SITES (GEOTRACKER)

PROJECT (GEOTRACKER)

WDR...... Waste Discharge Requirements Listing

SAN DIEGO CO LOP..... Local Oversight Program Listing

CIWQS...... California Integrated Water Quality System

CERS..... CERS

MINES MRDS...... Mineral Resources Data System
HWTS....... Hazardous Waste Tracking System

EDR HIGH RISK HISTORICAL RECORDS

EDR Exclusive Records

EDR MGP..... EDR Proprietary Manufactured Gas Plants

EDR Hist Auto______EDR Exclusive Historical Auto Stations EDR Hist Cleaner_____EDR Exclusive Historical Cleaners

EDR RECOVERED GOVERNMENT ARCHIVES

Exclusive Recovered Govt. Archives

RGA LF	Recovered Government Archive Solid Waste Facilities List
RGA LUST	Recovered Government Archive Leaking Underground Storage Tank

SURROUNDING SITES: SEARCH RESULTS

Surrounding sites were identified in the following databases.

Elevations have been determined from the USGS Digital Elevation Model and should be evaluated on a relative (not an absolute) basis. Relative elevation information between sites of close proximity should be field verified. Sites with an elevation equal to or higher than the target property have been differentiated below from sites with an elevation lower than the target property.

Page numbers and map identification numbers refer to the EDR Radius Map report where detailed data on individual sites can be reviewed.

Sites listed in **bold italics** are in multiple databases.

Unmappable (orphan) sites are not considered in the foregoing analysis.

STANDARD ENVIRONMENTAL RECORDS

Lists of Federal RCRA generators

RCRA-SQG: RCRAInfo is EPA's comprehensive information system, providing access to data supporting the Resource Conservation and Recovery Act (RCRA) of 1976 and the Hazardous and Solid Waste Amendments (HSWA) of 1984. The database includes selective information on sites which generate, transport, store, treat and/or dispose of hazardous waste as defined by the Resource Conservation and Recovery Act (RCRA). Small quantity generators (SQGs) generate between 100 kg and 1,000 kg of hazardous waste per month.

A review of the RCRA-SQG list, as provided by EDR, and dated 09/13/2021 has revealed that there is 1 RCRA-SQG site within approximately 0.25 miles of the target property.

Equal/Higher Elevation	Address	Direction / Distance	Map ID	Page
NAYLOR AUTO REPAIR	1651 CAUDOR ST	E 0 - 1/8 (0.121 mi.)	1	9
EPA ID:: CAD981451347				

Lists of state and tribal landfills and solid waste disposal facilities

SWF/LF: The Solid Waste Facilities/Landfill Sites records typically contain an inventory of solid waste disposal facilities or landfills in a particular state. The data come from the Integrated Waste Management Board's Solid Waste Information System (SWIS) database.

A review of the SWF/LF list, as provided by EDR, has revealed that there is 1 SWF/LF site within approximately 0.5 miles of the target property.

Lower Elevation	Address	Direction / Distance	Map ID	Page
OLYMPUS ROAD BURNSIT	600 BLK OLYMPUS ROAD	SSE 1/4 - 1/2 (0.336 mi.)	15	86
Database: SWF/LF (SWIS), Date of Go				
Facility ID: 37-CR-0061				

Operational Status: Closed Regulation Status: Pre-regulation

Lists of state and tribal leaking storage tanks

SAN DIEGO CO. SAM: The listing contains all underground tank release cases and projects pertaining to properties contaminated with hazardous substances that are actively under review by the Site Assessment and Mitigation Program.

A review of the SAN DIEGO CO. SAM list, as provided by EDR, and dated 03/23/2010 has revealed that there are 4 SAN DIEGO CO. SAM sites within approximately 0.5 miles of the target property.

Lower Elevation	Address	Direction / Distance	Map ID	Page
PROPOSED 19 UNIT SUB Case Number: H99106-001 Facility Status: Preliminary Assessment	1492 HYMETTUS AVENUE	SW 1/8 - 1/4 (0.241 mi.)	A10	30
CHEVRON STATION #956 Case Number: H12458-001 Facility Status: Closed Case	540 LA COSTA AVE	NW 1/4 - 1/2 (0.273 mi.)	C12	41
BARRETT AMERICAN Case Number: 226452 Facility Status: Closed Case	236 ANDREW AV	WNW 1/4 - 1/2 (0.452 mi.)	E17	89
EATON BEACH ESTATES, Case Number: H99138-001 Facility Status: Closed Case	224 ANDREW AV	WNW 1/4 - 1/2 (0.467 mi.)	E18	92

LUST: Leaking Underground Storage Tank (LUST) Sites included in GeoTracker. GeoTracker is the Water Boards data management system for sites that impact, or have the potential to impact, water quality in California, with emphasis on groundwater.

A review of the LUST list, as provided by EDR, has revealed that there are 2 LUST sites within approximately 0.5 miles of the target property.

Lower Elevation	Address	Direction / Distance	Map ID	Page
LA COSTA CHEVRON	540 LA COSTA AV	NW 1/4 - 1/2 (0.273 mi.)	C11	39
Database: LUST, Date of Govern	nment Version: 09/07/2021	•		
Status: Completed - Case Close	d			
Global Id: T0607302127				
BARRETT AMERICAN	236 ANDREW AV	WNW 1/4 - 1/2 (0.452 mi.)	E17	89
Database: LUST, Date of Govern	nment Version: 09/07/2021	•		
Status: Completed - Case Close	d			

Status: Completed - Case Closed Global Id: T06019729886

CPS-SLIC: Cleanup Program Sites (CPS; also known as Site Cleanups [SC] and formerly known as Spills, Leaks, Investigations, and Cleanups [SLIC] sites) included in GeoTracker. GeoTracker is the Water Boards data management system for sites that impact, or have the potential to impact, water quality in California, with emphasis on groundwater.

A review of the CPS-SLIC list, as provided by EDR, has revealed that there are 6 CPS-SLIC sites within approximately 0.5 miles of the target property.

Equal/Higher Elevation	Address	Direction / Distance	Map ID	Page
1540 CAUDOR STREET Database: CPS-SLIC, Date of Government Global Id: T10000005778 Facility Status: Completed - Case Closed	1540 CAUDOR STREET nt Version: 09/07/2021	SE 1/8 - 1/4 (0.168 mi.)	3	14
Lower Elevation	Address	Direction / Distance	Map ID	Page
PROPOSED 19 UNIT SUB Database: CPS-SLIC, Date of Government Global Id: T06019732789 Global Id: T10000003208 Facility Status: Completed - Case Closed	1492 HYMETTUS AVENUE nt Version: 09/07/2021	SW 1/8 - 1/4 (0.241 mi.)	A10	30
LA COSTA HOTEL Database: CPS-SLIC, Date of Government Global Id: T10000012696 Facility Status: Open - Site Assessment	516 LA COSTA AVE nt Version: 09/07/2021	NW 1/4 - 1/2 (0.285 mi.)	D13	83
WESTON FAMILY TRUST Database: CPS-SLIC, Date of Government Global Id: T10000010402 Facility Status: Open - Site Assessment	510 LA COSTA AVENUE nt Version: 09/07/2021	NW 1/4 - 1/2 (0.308 mi.)	D14	84
COCA COLA BOTTLING T Database: CPS-SLIC, Date of Government Global Id: SLT19742840 Facility Status: Completed - Case Closed	NONE HWY I5 NORTH OF nt Version: 09/07/2021	NW 1/4 - 1/2 (0.372 mi.)	16	88
EATON BEACH ESTATES, Database: CPS-SLIC, Date of Governmen Global Id: T06019755099 Facility Status: Completed - Case Closed	224 ANDREW AV nt Version: 09/07/2021	WNW 1/4 - 1/2 (0.467 mi.)	E18	92

ADDITIONAL ENVIRONMENTAL RECORDS

Local Land Records

DEED: The use of recorded land use restrictions is one of the methods the DTSC uses to protect the public from unsafe exposures to hazardous substances and wastes .

A review of the DEED list, as provided by EDR, and dated 08/30/2021 has revealed that there is 1 DEED site within approximately 0.5 miles of the target property.

Lower Elevation	Address	Direction / Distance	Map ID	Page
PROPOSED 19 UNIT SUB	1492 HYMETTUS AVENUE	SW 1/8 - 1/4 (0.241 mi.)	A10	30

Status: COMPLETED - CASE CLOSED

Envirostor ID: T10000003208

Other Ascertainable Records

RCRA NonGen / NLR: RCRAInfo is EPA's comprehensive information system, providing access to data supporting the Resource Conservation and Recovery Act (RCRA) of 1976 and the Hazardous and Solid Waste Amendments (HSWA) of 1984. The database includes selective information on sites which generate, transport, store, treat and/or dispose of hazardous waste as defined by the Resource Conservation and Recovery Act (RCRA). Non-Generators do not presently generate hazardous waste.

A review of the RCRA NonGen / NLR list, as provided by EDR, and dated 09/13/2021 has revealed that there are 7 RCRA NonGen / NLR sites within approximately 0.25 miles of the target property.

Equal/Higher Elevation	Address	Direction / Distance	Map ID	Page
ALAIN BAYOUD STEVE & BEVERLY ENEW EPA ID:: CAC003058678	1722 BURGUNDY ROAD 1730 BURGUNDY RD	ENE 1/8 - 1/4 (0.210 mi.) NE 1/8 - 1/4 (0.216 mi.)	B5 B6	17 20
ENEWOLD, STEVEN & BE EPA ID:: CAC002983962	1730 BURGUNDY ROAD	NE 1/8 - 1/4 (0.216 mi.)	B7	22
Lower Elevation	Address	Direction / Distance	Map ID	Page
Lower Elevation GEORGEANNE & ANDRES MELISSA MACKEWIZZ EPA ID:: CAC003057889	Address 511 NANTUCKET CT 1499 HYMETTUS AVENUE	Direction / Distance WNW 1/8 - 1/4 (0.146 mi.) SW 1/8 - 1/4 (0.209 mi.)	<u>-</u>	12 15
GEORGEANNE & ANDRES MELISSA MACKEWIZZ	511 NANTUCKET CT	WNW 1/8 - 1/4 (0.146 mi.)	2 A4	12

Cortese: The sites for the list are designated by the State Water Resource Control Board (LUST), the Integrated Waste Board (SWF/LS), and the Department of Toxic Substances Control (Cal-Sites).

A review of the Cortese list, as provided by EDR, and dated 09/20/2021 has revealed that there are 2 Cortese sites within approximately 0.5 miles of the target property.

Lower Elevation	Address	Direction / Distance	Map ID	Page	
LA COSTA CHEVRON	540 LA COSTA AV	NW 1/4 - 1/2 (0.273 mi.)	C11	39	
Cleanup Status: COMPLETED -	CASE CLOSED				
BARRETT AMERICAN	236 ANDREW AV	WNW 1/4 - 1/2 (0.452 mi.)	E17	89	
Cleanup Status: COMPLETED -	CASE CLOSED				

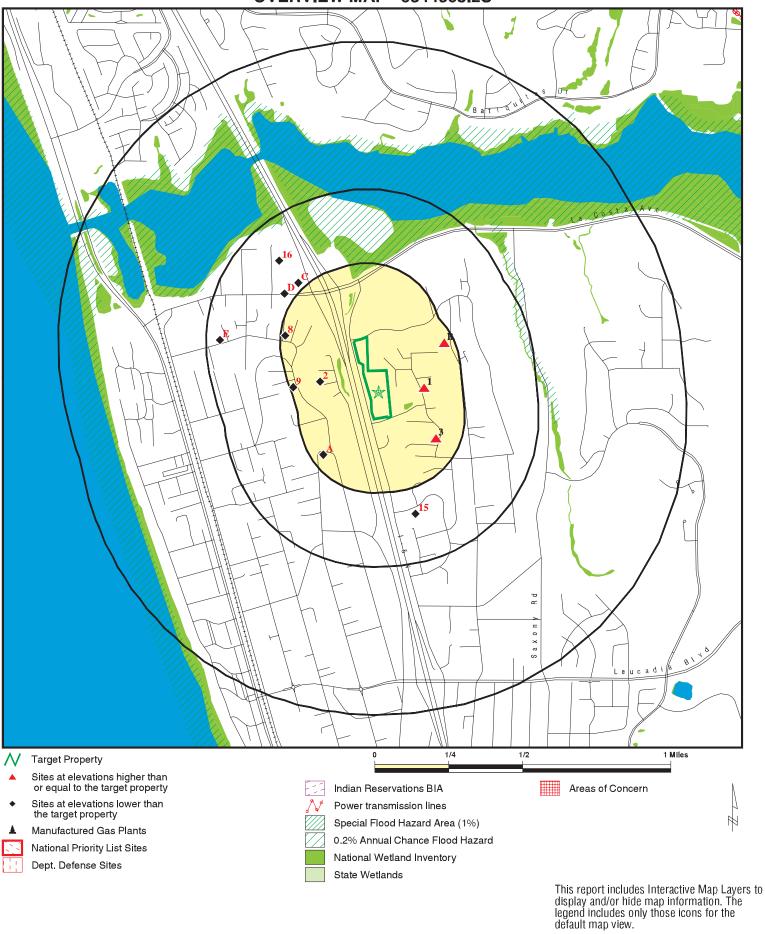
Due to poor or inadequate address information, the following sites were not mapped. Count: 1 records.

Site Name Database(s)

COCA COLA BOTTLING TRUCK SPIL

SAN DIEGO CO. SAM

OVERVIEW MAP - 6844503.2S



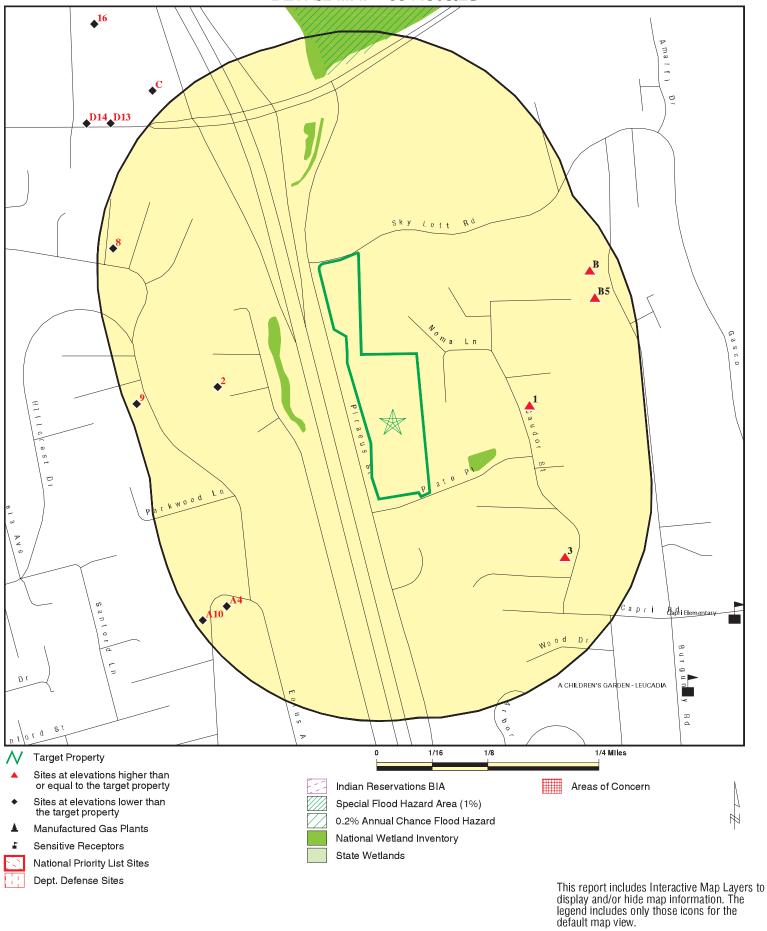
SITE NAME: Piraeus Point

ADDRESS: Piraeus Street/Plato Place
Encinitas CA 92024

CLIENT: Geocon Env. Consultants, Inc. CONTACT: Cole Mikesell
INQUIRY #: 6844503.2s

LAT/LONG: 33.079225 / 117.295148 DATE: February 03, 2022 8:36 am

DETAIL MAP - 6844503.2S



SITE NAME: Piraeus Point CUIENT: Geocon Env. Consultants, Inc.
ADDRESS: Piraeus Street/Plato Place CONTACT: Cole Mikesell INQUIRY #: 6844503.2s
LAT/LONG: 33.079225 / 117.295148 DATE: February 03, 2022 8:37 am

Database	Search Distance (Miles)	Target Property	< 1/8	1/8 - 1/4	1/4 - 1/2	1/2 - 1	>1	Total Plotted
STANDARD ENVIRONMENT	AL RECORDS							
Lists of Federal NPL (Su	perfund) site:	s						
NPL Proposed NPL NPL LIENS	1.000 1.000 1.000		0 0 0	0 0 0	0 0 0	0 0 0	NR NR NR	0 0 0
Lists of Federal Delisted	NPL sites							
Delisted NPL	1.000		0	0	0	0	NR	0
Lists of Federal sites sul CERCLA removals and C		rs						
FEDERAL FACILITY SEMS	0.500 0.500		0 0	0 0	0 0	NR NR	NR NR	0 0
Lists of Federal CERCLA	sites with N	FRAP						
SEMS-ARCHIVE	0.500		0	0	0	NR	NR	0
Lists of Federal RCRA fa undergoing Corrective A								
CORRACTS	1.000		0	0	0	0	NR	0
Lists of Federal RCRA To	SD facilities							
RCRA-TSDF	0.500		0	0	0	NR	NR	0
Lists of Federal RCRA ge	enerators							
RCRA-LQG RCRA-SQG RCRA-VSQG	0.250 0.250 0.250		0 1 0	0 0 0	NR NR NR	NR NR NR	NR NR NR	0 1 0
Federal institutional con engineering controls reg								
LUCIS US ENG CONTROLS US INST CONTROLS	0.500 0.500 0.500		0 0 0	0 0 0	0 0 0	NR NR NR	NR NR NR	0 0 0
Federal ERNS list								
ERNS	0.001		0	NR	NR	NR	NR	0
Lists of state- and tribal (Superfund) equivalent s	ites							
RESPONSE	1.000		0	0	0	0	NR	0
Lists of state- and tribal hazardous waste facilitie	es							
ENVIROSTOR	1.000		0	0	0	0	NR	0
Lists of state and tribal la and solid waste disposal								
SWF/LF	0.500		0	0	1	NR	NR	1

Database	Search Distance (Miles)	Target Property	< 1/8	1/8 - 1/4	1/4 - 1/2	1/2 - 1	> 1	Total Plotted
Lists of state and tribal l	leaking storag	ge tanks						
SAN DIEGO CO. SAM LUST INDIAN LUST CPS-SLIC	0.500 0.500 0.500 0.500		0 0 0 0	1 0 0 2	3 2 0 4	NR NR NR NR	NR NR NR NR	4 2 0 6
Lists of state and tribal I	registered sto	rage tanks						
FEMA UST UST AST INDIAN UST	0.250 0.250 0.250 0.250		0 0 0 0	0 0 0 0	NR NR NR NR	NR NR NR NR	NR NR NR NR	0 0 0 0
Lists of state and tribal	voluntary clea	nup sites						
VCP INDIAN VCP	0.500 0.500		0 0	0 0	0 0	NR NR	NR NR	0 0
Lists of state and tribal l	brownfield sit	es						
BROWNFIELDS	0.500		0	0	0	NR	NR	0
ADDITIONAL ENVIRONMEN	ITAL RECORDS	<u> </u>						
Local Brownfield lists								
US BROWNFIELDS	0.500		0	0	0	NR	NR	0
Local Lists of Landfill / S Waste Disposal Sites	Solid			-				-
WMUDS/SWAT SWRCY HAULERS INDIAN ODI ODI DEBRIS REGION 9 IHS OPEN DUMPS	0.500 0.500 0.001 0.500 0.500 0.500 0.500		0 0 0 0 0 0	0 0 NR 0 0	0 0 NR 0 0	NR NR NR NR NR NR	NR NR NR NR NR NR	0 0 0 0 0
Local Lists of Hazardous Contaminated Sites	s waste /							
US HIST CDL HIST Cal-Sites SCH CDL San Diego Co. HMMD Toxic Pits CERS HAZ WASTE US CDL AQUEOUS FOAM PFAS	0.001 1.000 0.250 0.001 0.001 1.000 0.250 0.001 TP 0.500		0 0 0 0 0 0 0 0 NR 0	NR 0 0 NR NR 0 0 NR NR	NR O NR NR O NR NR NR	NR 0 NR NR NR 0 NR NR NR	NR NR NR NR NR NR NR NR	0 0 0 0 0 0 0
Local Lists of Registered	d Storage Tar	ıks						
SWEEPS UST	0.250		0	0	NR	NR	NR	0

Database	Search Distance (Miles)	Target Property	< 1/8	1/8 - 1/4	1/4 - 1/2	1/2 - 1	> 1	Total Plotted
HIST UST CERS TANKS CA FID UST	0.250 0.250 0.250		0 0 0	0 0 0	NR NR NR	NR NR NR	NR NR NR	0 0 0
Local Land Records								
LIENS LIENS 2 DEED	0.001 0.001 0.500		0 0 0	NR NR 1	NR NR 0	NR NR NR	NR NR NR	0 0 1
Records of Emergency R	elease Repo	rts						
HMIRS CHMIRS LDS MCS SPILLS 90	0.001 0.001 0.001 0.001 0.001		0 0 0 0	NR NR NR NR NR	NR NR NR NR NR	NR NR NR NR NR	NR NR NR NR NR	0 0 0 0
Other Ascertainable Rec	ords							
RCRA NonGen / NLR FUDS DOD SCRD DRYCLEANERS US FIN ASSUR EPA WATCH LIST 2020 COR ACTION TSCA TRIS SSTS ROD RMP RAATS PRP PADS ICIS FTTS	0.250 1.000 1.000 0.500 0.001 0.001 0.001 0.001 1.000 0.001 0.001 0.001 0.001 0.001 0.001 0.001		0 0 0 0 0 0 0 0 0 0	7 0 0 NR NR 0 NR NR NR NR NR NR NR NR NR	NR 0 0 NR NR NR NR NR NR NR NR NR NR	NR 0 0 NR NR NR NR NR NR NR NR NR NR NR NR	NR NR NR NR NR NR NR NR NR NR NR NR NR N	7 0 0 0 0 0 0 0 0 0 0 0
MLTS COAL ASH DOE COAL ASH EPA PCB TRANSFORMER RADINFO HIST FTTS DOT OPS CONSENT INDIAN RESERV FUSRAP UMTRA LEAD SMELTERS US AIRS US MINES ABANDONED MINES FINDS DOCKET HWC	0.001 0.001 0.500 0.001 0.001 0.001 1.000 1.000 1.000 0.500 0.001 0.250 0.250 0.001 0.001		0 0 0 0 0 0 0 0 0 0 0 0 0 0 0 0 0 0 0 0	NR NR O NR NR NR O O O O NR NR O O NR NR	NR NR OR NR NR OOOOR NR NR NR NR NR NR	NR NR NR NR NR NR O O O NR NR NR NR NR NR NR NR	NR NR NR NR NR NR NR NR NR NR NR NR NR N	0 0 0 0 0 0 0 0 0 0

Database	Search Distance (Miles)	Target Property	< 1/8	1/8 - 1/4	1/4 - 1/2	1/2 - 1	> 1	Total Plotted
	(1711100)	Toporty	- 170	170 171	171 172			
UXO	1.000		0	0	0	0	NR	0
ECHO	0.001		Ō	NR	NR	NR	NR	Ö
FUELS PROGRAM	0.250		0	0	NR	NR	NR	Ö
CA BOND EXP. PLAN	1.000		0	Ō	0	0	NR	Ō
Cortese	0.500		Ō	Ö	2	NR	NR	2
CUPA Listings	0.250		0	0	NR	NR	NR	0
DRYCLEANERS	0.250		0	0	NR	NR	NR	0
EMI	0.001		0	NR	NR	NR	NR	0
ENF	0.001		0	NR	NR	NR	NR	0
Financial Assurance	0.001		0	NR	NR	NR	NR	0
HAZNET	0.001		0	NR	NR	NR	NR	0
ICE	0.001		0	NR	NR	NR	NR	0
HIST CORTESE	0.500		0	0	0	NR	NR	0
HWP	1.000		0	0	0	0	NR	0
HWT	0.250		0	0	NR	NR	NR	0
MINES	0.250		0	0	NR	NR	NR	0
MWMP	0.250		0	0	NR	NR	NR	0
NPDES	0.001		0	NR	NR	NR	NR	0
PEST LIC	0.001		0	NR	NR	NR	NR	0
PROC	0.500		0	0	0	NR	NR	0
Notify 65	1.000		0	0	0	0	NR	0
UIC	0.001		0	NR	NR	NR	NR	0
UIC GEO	0.001		0	NR	NR	NR	NR	0
WASTEWATER PITS	0.500		0	0	0	NR	NR	0
WDS WIP	0.001 0.250		0 0	NR 0	NR NR	NR NR	NR NR	0 0
MILITARY PRIV SITES	0.250		0	NR	NR NR	NR NR	NR NR	0
PROJECT	0.001		0	NR	NR	NR	NR	0
WDR	0.001		0	NR	NR	NR	NR	0
SAN DIEGO CO LOP	0.001		0	NR	NR	NR	NR	0
CIWQS	0.001		0	NR	NR	NR	NR	0
CERS	0.001		Ö	NR	NR	NR	NR	0
NON-CASE INFO	0.001		Ö	NR	NR	NR	NR	Ö
OTHER OIL GAS	0.001		0	NR	NR	NR	NR	Ö
PROD WATER PONDS	0.001		0	NR	NR	NR	NR	0
SAMPLING POINT	0.001		0	NR	NR	NR	NR	0
WELL STIM PROJ	0.001		0	NR	NR	NR	NR	0
MINES MRDS	0.001		0	NR	NR	NR	NR	0
HWTS	0.001		0	NR	NR	NR	NR	0
EDR HIGH RISK HISTORICA	L RECORDS							
EDR Exclusive Records								
EDR MGP	1.000		0	0	0	0	NR	0
EDR Hist Auto	0.125		0	NR	NR	NR	NR	0
EDR Hist Cleaner	0.125		0	NR	NR	NR	NR	0
EDR RECOVERED GOVERN	MENT ARCHIV	<u>/ES</u>						
Exclusive Recovered Go	vt. Archives							
RGA LF	0.001		0	NR	NR	NR	NR	0
NO/NEI	0.001		U	1417	1417	1417	1417	0

Database	Search Distance (Miles)	Target Property	< 1/8	1/8 - 1/4	1/4 - 1/2	1/2 - 1	> 1	Total Plotted
RGA LUST	0.001		0	NR	NR	NR	NR	0
- Totals		0	1	11	12	0	0	24

NOTES:

TP = Target Property

NR = Not Requested at this Search Distance

Sites may be listed in more than one database

Map ID MAP FINDINGS

Direction Distance

Elevation Site Database(s) EPA ID Number

 1
 NAYLOR AUTO REPAIR
 RCRA-SQG
 1000290754

 East
 1651 CAUDOR ST
 FINDS
 CAD981451347

 < 1/8</td>
 ENCINITAS, CA 92024
 ECHO

< 1/8 0.121 mi. 640 ft.

Relative: RCRA-SQG:

Higher Date Form Received by Agency: 19860305

Actual: Handler Name: NAYLOR AUTO REPAIR

179 ft. Handler Address: 1651 CAUDOR ST Handler City, State, Zip: ENCINITAS, CA 92024

EPA ID: CAD981451347
Contact Name: ENVIRONMENTAL MANAGER

Contact Address: 1651 CAUDOR ST
Contact City, State, Zip: ENCINITAS, CA 92024

Contact City, State, Zip.

Contact Telephone:

Contact Fax:

Contact Fax:

Not reported

Contact Email:

Contact Title:

Not reported

EPA Region:

ENCINT AS, C

619-753-4237

Not reported

Not reported

O9

Land Type: Not reported

Federal Waste Generator Description: Small Quantity Generator

Non-Notifier: Not reported
Biennial Report Cycle: Not reported
Accessibility: Not reported
Active Site Indicator: Handler Activities

State District Owner: CA
State District: 4

Mailing Address: CAUDOR ST

Mailing City, State, Zip: ENCINITAS, CA 92024
Owner Name: WILFORD NAYLOR

Owner Type: Private

Operator Name: NOT REQUIRED

Operator Type: Private Short-Term Generator Activity: No Importer Activity: No Mixed Waste Generator: No Transporter Activity: No Transfer Facility Activity: No Recycler Activity with Storage: No Small Quantity On-Site Burner Exemption: No Smelting Melting and Refining Furnace Exemption: No **Underground Injection Control:** No Off-Site Waste Receipt: No Universal Waste Indicator: No Universal Waste Destination Facility: No Federal Universal Waste: No

Active Site Fed-Reg Treatment Storage and Disposal Facility:
Active Site Converter Treatment storage and Disposal Facility:
Active Site State-Reg Treatment Storage and Disposal Facility:
Not reported
Not reported

Active Site State-Reg Handler: --Federal Facility Indicator: Not reported

Hazardous Secondary Material Indicator: NN
Sub-Part K Indicator: Not reported

Commercial TSD Indicator:

Treatment Storage and Disposal Type:

2018 GPRA Permit Baseline:

2018 GPRA Renewals Baseline:

Permit Renewals Workload Universe:

No No no the Baseline

Not on the Baseline

EDR ID Number

Distance
Elevation Site

NAYLOR AUTO REPAIR (Continued)

1000290754

EDR ID Number

Permit Workload Universe:

Permit Progress Universe:

Post-Closure Workload Universe:

Closure Workload Universe:

Not reported
Not reported
Not reported

202 GPRA Corrective Action Baseline:

Corrective Action Workload Universe:

No Subject to Corrective Action Universe:

No Non-TSDFs Where RCRA CA has Been Imposed Universe:

TSDFs Potentially Subject to CA Under 3004 (u)/(v) Universe:

No TSDFs Only Subject to CA under Discretionary Auth Universe:

No

Corrective Action Priority Ranking: No NCAPS ranking

Environmental Control Indicator:

Institutional Control Indicator:

Human Exposure Controls Indicator:

Groundwater Controls Indicator:

N/A

N/A

Operating TSDF Universe:

Full Enforcement Universe:

Not reported

Not reported

Significant Non-Complier Universe: No Unaddressed Significant Non-Complier Universe: No Addressed Significant Non-Complier Universe: No Significant Non-Complier With a Compliance Schedule Universe: No

Financial Assurance Required:
Handler Date of Last Change:
Recognized Trader-Importer:
Recognized Trader-Exporter:
Importer of Spent Lead Acid Batteries:
No
Exporter of Spent Lead Acid Batteries:
No
No

Recycler Activity Without Storage:

Manifest Broker:

Not reported

Not reported

Sub-Part P Indicator: No

Handler - Owner Operator:

Owner/Operator Indicator: Owner

Owner/Operator Name: WILFORD NAYLOR

Legal Status: Private
Date Became Current: Not reported
Date Ended Current: Not reported
Owner/Operator Address: NOT REQUIRED

Owner/Operator City, State, Zip: NOT REQUIRED, ME 99999

Owner/Operator Telephone: 415-555-1212
Owner/Operator Telephone Ext: Not reported
Owner/Operator Fax: Not reported
Owner/Operator Email: Not reported

Owner/Operator Indicator: Operator
Owner/Operator Name: NOT REQUIRED

 Legal Status:
 Private

 Date Became Current:
 Not reported

 Date Ended Current:
 Not reported

 Owner/Operator Address:
 NOT REQUIRED

Owner/Operator City, State, Zip: NOT REQUIRED, ME 99999

Owner/Operator Telephone: 415-555-1212
Owner/Operator Telephone Ext: Not reported
Owner/Operator Fax: Not reported
Owner/Operator Email: Not reported

Distance

Elevation Site Database(s) EPA ID Number

NAYLOR AUTO REPAIR (Continued)

1000290754

EDR ID Number

Historic Generators:

Receive Date: 19860305

Handler Name: NAYLOR AUTO REPAIR

Federal Waste Generator Description: Small Quantity Generator

State District Owner:

CA

Large Quantity Handler of Universal Waste:

No

Recognized Trader Importer:

No

Recognized Trader Exporter:

No

Spent Lead Acid Battery Importer:

No

Spent Lead Acid Battery Exporter:

No

Current Record:

Yes

Non Storage Recycler Activity: Not reported Electronic Manifest Broker: Not reported

List of NAICS Codes and Descriptions:

NAICS Codes: No NAICS Codes Found

Facility Has Received Notices of Violations:

Violations: No Violations Found

Evaluation Action Summary:

Evaluations: No Evaluations Found

FINDS:

Registry ID: 110002711664

Click Here:

Environmental Interest/Information System:

RCRAInfo is a national information system that supports the Resource Conservation and Recovery Act (RCRA) program through the tracking of events and activities related to facilities that generate, transport, and treat, store, or dispose of hazardous waste. RCRAInfo allows RCRA program staff to track the notification, permit, compliance, and corrective action activities required under RCRA.

<u>Click this hyperlink</u> while viewing on your computer to access additional FINDS: detail in the EDR Site Report.

ECHO:

Envid: 1000290754 Registry ID: 110002711664

DFR URL: http://echo.epa.gov/detailed-facility-report?fid=110002711664

Name:NAYLOR AUTO REPAIRAddress:1651 CAUDOR STCity,State,Zip:ENCINITAS, CA 92024

Direction Distance

Distance EDR ID Number Elevation Site EDR ID Number Database(s) EPA ID Number

2 GEORGEANNE & ANDRES XAGORARAKIS RCRA NonGen / NLR 1026481705 WNW 511 NANTUCKET CT CAC003087720

WNW 511 NANTUCKET CT 1/8-1/4 ENCINITAS, CA 92024

0.146 mi. 772 ft.

Relative: RCRA NonGen / NLR:

Lower Date Form Received by Agency: 20201009

Actual: GEORGEANNE & ANDRES XAGORARAKIS

61 ft. Handler Address: 511 NANTUCKET CT Handler City, State, Zip: ENCINITAS, CA 92024

EPA ID: CAC003087720

Contact Name: GEORGEANNE & ANDRES XAGORARAKIS

Contact Address: 511 NANTUCKET CT
Contact City, State, Zip: ENCINITAS, CA 92024

Contact Telephone: 949-933-9414
Contact Fax: Not reported

Contact Email: VANESSABRONDSTETTER@ALLIANCE-ENVIRO.COM

Contact Title: Not reported

EPA Region: 09

Land Type: Not reported

Federal Waste Generator Description: Not a generator, verified

Non-Notifier:

Biennial Report Cycle:
Accessibility:
Not reported
Active Site Indicator:
State District Owner:
Not reported

Mailing Address: 511 NANTUCKET CT
Mailing City, State, Zip: ENCINITAS, CA 92024

Owner Name: GEORGEANNE & ANDRES XAGORARAKIS

Owner Type: Other

Operator Name: GEORGEANNE & ANDRES XAGORARAKIS

Operator Type: Other Short-Term Generator Activity: No Importer Activity: No Mixed Waste Generator: No Transporter Activity: No Transfer Facility Activity: No Recycler Activity with Storage: No Small Quantity On-Site Burner Exemption: No Smelting Melting and Refining Furnace Exemption: No **Underground Injection Control:** No Off-Site Waste Receipt: No Universal Waste Indicator: No Universal Waste Destination Facility: No Federal Universal Waste: No

Active Site Fed-Reg Treatment Storage and Disposal Facility:
Active Site Converter Treatment storage and Disposal Facility:
Active Site State-Reg Treatment Storage and Disposal Facility:
Not reported
Not reported

Active Site State-Reg Handler:

Federal Facility Indicator: Not reported

Hazardous Secondary Material Indicator: N

Sub-Part K Indicator: Not reported

Commercial TSD Indicator: No

Treatment Storage and Disposal Type:

2018 GPRA Permit Baseline:

2018 GPRA Renewals Baseline:

Not on the Baseline

Permit Renewals Workload Universe:

Not reported

Not reported

Distance Elevation Site EDR ID Number

Database(s) EPA ID Number

GEORGEANNE & ANDRES XAGORARAKIS (Continued)

1026481705

Permit Workload Universe:

Permit Progress Universe:

Post-Closure Workload Universe:

Closure Workload Universe:

Not reported
Not reported
Not reported

202 GPRA Corrective Action Baseline:

Corrective Action Workload Universe:

Subject to Corrective Action Universe:

No
Non-TSDFs Where RCRA CA has Been Imposed Universe:

TSDFs Potentially Subject to CA Under 3004 (u)/(v) Universe:

TSDFs Only Subject to CA under Discretionary Auth Universe:

No

Corrective Action Priority Ranking: No NCAPS ranking

Environmental Control Indicator:

Institutional Control Indicator:

Human Exposure Controls Indicator:

N/A

Groundwater Controls Indicator:

N/A

Operating TSDF Universe:

Full Enforcement Universe:

Significant Non-Complier Universe:

No

No

Unaddressed Significant Non-Complier Universe:

No Addressed Significant Non-Complier Universe:

No Significant Non-Complier With a Compliance Schedule Universe:

No

Financial Assurance Required: Not reported Handler Date of Last Change: 20201026 Recognized Trader-Importer: No Recognized Trader-Exporter: No Importer of Spent Lead Acid Batteries: No Exporter of Spent Lead Acid Batteries: No Recycler Activity Without Storage: No Manifest Broker: No Sub-Part P Indicator: No

Handler - Owner Operator:

Owner/Operator Indicator: Owner

Owner/Operator Name: GEORGEANNE & ANDRES XAGORARAKIS

Legal Status:OtherDate Became Current:Not reportedDate Ended Current:Not reported

Owner/Operator Address: 511 NANTUCKET CT
Owner/Operator City, State, Zip: ENCINITAS, CA 92024

Owner/Operator Telephone: 949-933-9414
Owner/Operator Telephone Ext: Not reported
Owner/Operator Fax: Not reported
Owner/Operator Email: Not reported

Owner/Operator Indicator: Operator

Owner/Operator Name: GEORGEANNE & ANDRES XAGORARAKIS

Legal Status: Other
Date Became Current: Not reported
Date Ended Current: Not reported

Owner/Operator Address: 511 NANTUCKET CT
Owner/Operator City,State,Zip: ENCINITAS, CA 92024

Owner/Operator Telephone: 949-933-9414
Owner/Operator Telephone Ext: Not reported
Owner/Operator Fax: Not reported
Owner/Operator Email: Not reported

Direction Distance

Elevation Site Database(s) **EPA ID Number**

GEORGEANNE & ANDRES XAGORARAKIS (Continued)

1026481705

EDR ID Number

Historic Generators:

20201009 Receive Date: **GEORGEANNE & ANDRES XAGORARAKIS** Handler Name:

Federal Waste Generator Description: Not a generator, verified

State District Owner: Not reported

Large Quantity Handler of Universal Waste: No Recognized Trader Importer: No Recognized Trader Exporter: No Spent Lead Acid Battery Importer: No Spent Lead Acid Battery Exporter: No Current Record: Yes

Non Storage Recycler Activity: Not reported Electronic Manifest Broker: Not reported

List of NAICS Codes and Descriptions:

NAICS Code: 56299

NAICS Description: ALL OTHER WASTE MANAGEMENT SERVICES

Facility Has Received Notices of Violations:

No Violations Found Violations:

Evaluation Action Summary:

Evaluations: No Evaluations Found

1540 CAUDOR STREET SE **1540 CAUDOR STREET**

ENCINITAS, CA 92024

1/8-1/4 0.168 mi. 889 ft.

Relative: CPS-SLIC: Higher Name:

1540 CAUDOR STREET Address: 1540 CAUDOR STREET Actual: 173 ft. City, State, Zip: ENCINITAS, CA 92024

> Region: STATE

Facility Status: Completed - Case Closed

Status Date: 03/25/2014 Global Id: T10000005778

Lead Agency: SAN DIEGO COUNTY LOP Lead Agency Case Number: DEH2014-LSAM-000237 Latitude: 33.077012929127 -117.292061262566 Longitude: Case Type: Cleanup Program Site

Case Worker: JC

SAN DIEGO COUNTY LOP Local Agency:

RB Case Number: Not reported File Location: Local Agency Potential Media Affected: Not reported Potential Contaminants of Concern: Not reported

Refer to "Site Maps/Documents" tab for Closure Letter. Site History:

Click here to access the California GeoTracker records for this facility:

CERS:

CPS-SLIC

CERS

S116290522

N/A

Direction Distance

EDR ID Number Elevation Site Database(s) **EPA ID Number**

1540 CAUDOR STREET (Continued)

S116290522

Name: 1540 CAUDOR STREET 1540 CAUDOR STREET Address: City,State,Zip: ENCINITAS, CA 92024

Site ID: 198303 CERS ID: T10000005778 **CERS** Description: Cleanup Program Site

Affiliation:

Local Agency Caseworker Affiliation Type Desc:

Entity Name: JAMES CLAY - SAN DIEGO COUNTY LOP

Entity Title: Not reported Affiliation Address: P.O. Box 129261 Affiliation City: San Diego Affiliation State: CA Affiliation Country: Not reported Affiliation Zip: Not reported

Affiliation Phone:

1026051022 **MELISSA MACKEWIZZ** RCRA NonGen / NLR Α4 CAC003057889

SW 1499 HYMETTUS AVENUE 1/8-1/4 **ENCINITAS, CA 92024**

0.209 mi.

Relative:

1105 ft. Site 1 of 2 in cluster A

RCRA NonGen / NLR:

Lower Date Form Received by Agency:

MELISSA MACKEWIZZ Handler Name:

Actual:

1499 HYMETTUS AVENUE Handler Address: 150 ft. Handler City, State, Zip: ENCINITAS, CA 92024 EPA ID: CAC003057889 Contact Name: MELISSA MACKEWIZZ Contact Address: 1499 HYMETTUS AVENUE

ENCINITAS, CA 92024 Contact City, State, Zip: Contact Telephone: 760-429-5657 Contact Fax: Not reported

Contact Email: VANESSAPIZARRO@ALLIANCE-ENVIRO.COM

20200227

Contact Title: Not reported EPA Region: 09

Land Type: Not reported

Federal Waste Generator Description: Not a generator, verified

Non-Notifier: Not reported Biennial Report Cycle: Not reported Accessibility: Not reported Active Site Indicator: Not reported State District Owner: Not reported State District: Not reported

1499 HYMETTUS AVENUE Mailing Address: Mailing City, State, Zip: **ENCINITAS. CA 92024** Owner Name: MELISSA MACKEWIZZ

Owner Type: Other

Operator Name: MELISSA MACKEWIZZ

Operator Type: Other Short-Term Generator Activity: No Importer Activity: No Mixed Waste Generator: No Transporter Activity: No Transfer Facility Activity: Nο

MAP FINDINGS Map ID Direction

Distance Elevation

EDR ID Number Site **EPA ID Number** Database(s)

MELISSA MACKEWIZZ (Continued)

1026051022

Recycler Activity with Storage: No Small Quantity On-Site Burner Exemption: No Smelting Melting and Refining Furnace Exemption: Nο **Underground Injection Control:** No Off-Site Waste Receipt: No Universal Waste Indicator: No Universal Waste Destination Facility: No Federal Universal Waste: Nο

Active Site Fed-Reg Treatment Storage and Disposal Facility: Not reported Active Site Converter Treatment storage and Disposal Facility: Not reported Active Site State-Reg Treatment Storage and Disposal Facility: Not reported

Active Site State-Reg Handler:

Federal Facility Indicator: Not reported

Hazardous Secondary Material Indicator:

Sub-Part K Indicator: Not reported

Commercial TSD Indicator: No Treatment Storage and Disposal Type: Not reported

2018 GPRA Permit Baseline: Not on the Baseline 2018 GPRA Renewals Baseline: Not on the Baseline Permit Renewals Workload Universe: Not reported Permit Workload Universe: Not reported Permit Progress Universe: Not reported Post-Closure Workload Universe: Not reported Closure Workload Universe: Not reported

202 GPRA Corrective Action Baseline: No Corrective Action Workload Universe: No Subject to Corrective Action Universe: No Non-TSDFs Where RCRA CA has Been Imposed Universe: No TSDFs Potentially Subject to CA Under 3004 (u)/(v) Universe: No TSDFs Only Subject to CA under Discretionary Auth Universe:

No Corrective Action Priority Ranking: No NCAPS ranking

Environmental Control Indicator: No Institutional Control Indicator: No Human Exposure Controls Indicator: N/A Groundwater Controls Indicator: N/A

Operating TSDF Universe: Not reported Full Enforcement Universe: Not reported

Significant Non-Complier Universe: No Unaddressed Significant Non-Complier Universe: No Addressed Significant Non-Complier Universe: No Significant Non-Complier With a Compliance Schedule Universe: No

Financial Assurance Required: Not reported Handler Date of Last Change: 20200306 Recognized Trader-Importer: No Recognized Trader-Exporter: No Importer of Spent Lead Acid Batteries: No Exporter of Spent Lead Acid Batteries: No Recycler Activity Without Storage: No Manifest Broker: No Sub-Part P Indicator: Nο

Handler - Owner Operator:

Owner/Operator Indicator: Owner

Owner/Operator Name: MELISSA MACKEWIZZ

Legal Status: Other Date Became Current: Not reported

Direction Distance

Elevation Site Database(s) **EPA ID Number**

MELISSA MACKEWIZZ (Continued)

1026051022

EDR ID Number

Date Ended Current: Not reported

1499 HYMETTUS AVENUE Owner/Operator Address: Owner/Operator City, State, Zip: ENCINITAS, CA 92024

Owner/Operator Telephone: 760-429-5657 Owner/Operator Telephone Ext: Not reported Owner/Operator Fax: Not reported Owner/Operator Email: Not reported

Owner/Operator Indicator: Operator

Owner/Operator Name: MELISSA MACKEWIZZ

Legal Status: Other Date Became Current: Not reported Date Ended Current: Not reported

Owner/Operator Address: 1499 HYMETTUS AVENUE Owner/Operator City, State, Zip: ENCINITAS, CA 92024

Owner/Operator Telephone: 760-429-5657 Owner/Operator Telephone Ext: Not reported Owner/Operator Fax: Not reported Owner/Operator Email: Not reported

Historic Generators:

Receive Date: 20200227

Handler Name: MELISSA MACKEWIZZ

Not a generator, verified Federal Waste Generator Description:

State District Owner: Not reported

Large Quantity Handler of Universal Waste: No Recognized Trader Importer: No Recognized Trader Exporter: No Spent Lead Acid Battery Importer: No Spent Lead Acid Battery Exporter: No Current Record: Yes

Non Storage Recycler Activity: Not reported Electronic Manifest Broker: Not reported

List of NAICS Codes and Descriptions:

NAICS Code: 56299

NAICS Description: ALL OTHER WASTE MANAGEMENT SERVICES

Facility Has Received Notices of Violations:

No Violations Found Violations:

Evaluation Action Summary:

No Evaluations Found Evaluations:

ALAIN BAYOUD RCRA NonGen / NLR 1026806372

1722 BURGUNDY ROAD ENE 1/8-1/4

ENCINITAS, CA 92024

0.210 mi.

B5

Site 1 of 3 in cluster B 1111 ft. Relative: RCRA NonGen / NLR:

Higher Date Form Received by Agency: 20210507

ALAIN BAYOUD Handler Name: Actual:

1722 BURGUNDY ROAD Handler Address: 197 ft. Handler City, State, Zip: ENCINITAS, CA 92024

CAC003118590

Map ID MAP FINDINGS
Direction

Distance Elevation Site

Site Database(s) EPA ID Number

ALAIN BAYOUD (Continued)

1026806372

EDR ID Number

EPA ID: CAC003118590
Contact Name: ALAIN BAYOUD

Contact Address:1722 BURGUNDY ROADContact City, State, Zip:ENCINITAS, CA 92024Contact Telephone:760-634-2271

Contact Fax:

Contact Email:

Not reported

ABAYOUD@GMAIL.COM

Contact Ethali. Aba 1000 est

Contact Little: Not reported EPA Region: 09

Land Type: Not reported

Federal Waste Generator Description: Not a generator, verified

Non-Notifier:

Biennial Report Cycle:

Accessibility:

Active Site Indicator:

State District Owner:

State District:

Not reported

Not reported

Not reported

Not reported

Not reported

Mailing Address: 1722 BURGUNDY ROAD
Mailing City, State, Zip: ENCINITAS, CA 92024
Owner Name: ALAIN BAYOUD

Owner Type: Other

Operator Name: ALAIN BAYOUD

Operator Type: Other Short-Term Generator Activity: No Importer Activity: No Mixed Waste Generator: Nο Transporter Activity: Nο Transfer Facility Activity: No Recycler Activity with Storage: No Small Quantity On-Site Burner Exemption: No Smelting Melting and Refining Furnace Exemption: Nο **Underground Injection Control:** No Off-Site Waste Receipt: No Universal Waste Indicator: No Universal Waste Destination Facility: No Federal Universal Waste: No

Active Site Fed-Reg Treatment Storage and Disposal Facility:
Active Site Converter Treatment storage and Disposal Facility:
Active Site State-Reg Treatment Storage and Disposal Facility:
Not reported
Not reported

Active Site State-Reg Handler: -

Federal Facility Indicator: Not reported

Hazardous Secondary Material Indicator: N
Sub-Part K Indicator: Not reported

Commercial TSD Indicator: No

Treatment Storage and Disposal Type:

2018 GPRA Permit Baseline:

2018 GPRA Renewals Baseline:

Not on the Baseline

Not on the Baseline

Permit Renewals Workload Universe:
Permit Workload Universe:
Permit Progress Universe:
Post-Closure Workload Universe:
Not reported

202 GPRA Corrective Action Baseline:

Corrective Action Workload Universe:

Subject to Corrective Action Universe:

No
Non-TSDFs Where RCRA CA has Been Imposed Universe:

TSDFs Potentially Subject to CA Under 3004 (u)/(v) Universe:

No

Direction Distance Elevation

nce EDR ID Number ation Site Database(s) EPA ID Number

ALAIN BAYOUD (Continued)

1026806372

TSDFs Only Subject to CA under Discretionary Auth Universe: No

Corrective Action Priority Ranking: No NCAPS ranking

Environmental Control Indicator:

Institutional Control Indicator:

No
Human Exposure Controls Indicator:

N/A
Groundwater Controls Indicator:

N/A

Operating TSDF Universe: Not reported Full Enforcement Universe: Not reported

Significant Non-Complier Universe: No Unaddressed Significant Non-Complier Universe: No Addressed Significant Non-Complier Universe: No Significant Non-Complier With a Compliance Schedule Universe: No

Financial Assurance Required: Not reported Handler Date of Last Change: 20210514 Recognized Trader-Importer: No Recognized Trader-Exporter: No Importer of Spent Lead Acid Batteries: No Exporter of Spent Lead Acid Batteries: No Recycler Activity Without Storage: No Manifest Broker: No Sub-Part P Indicator: No

Handler - Owner Operator:

Owner/Operator Indicator: Operator
Owner/Operator Name: ALAIN BAYOUD

Legal Status: Other
Date Became Current: Not reported
Date Ended Current: Not reported

Owner/Operator Address: 1722 BURGUNDY ROAD Owner/Operator City, State, Zip: ENCINITAS, CA 92024

Owner/Operator Telephone: 760-634-2271
Owner/Operator Telephone Ext: Not reported
Owner/Operator Fax: Not reported
Owner/Operator Email: Not reported

Owner/Operator Indicator: Owner

Owner/Operator Name: ALAIN BAYOUD

Legal Status:OtherDate Became Current:Not reportedDate Ended Current:Not reported

Owner/Operator Address: 1722 BURGUNDY ROAD
Owner/Operator City,State,Zip: ENCINITAS, CA 92024

Owner/Operator Telephone: 760-634-2271
Owner/Operator Telephone Ext: Not reported
Owner/Operator Fax: Not reported
Owner/Operator Email: Not reported

Historic Generators:

Receive Date: 20210507

Handler Name: ALAIN BAYOUD

Federal Waste Generator Description: Not a generator, verified

State District Owner: Not reported

Large Quantity Handler of Universal Waste: No Recognized Trader Importer: No Recognized Trader Exporter: No

Direction Distance

EDR ID Number Elevation Site Database(s) **EPA ID Number**

ALAIN BAYOUD (Continued) 1026806372

Spent Lead Acid Battery Importer: No Spent Lead Acid Battery Exporter: No Current Record: Yes Non Storage Recycler Activity: No Electronic Manifest Broker: No

List of NAICS Codes and Descriptions:

NAICS Code:

NAICS Description: ALL OTHER WASTE MANAGEMENT SERVICES

Facility Has Received Notices of Violations:

Violations: No Violations Found

Evaluation Action Summary:

No Evaluations Found **Evaluations:**

B6 STEVE & BEVERLY ENEWOLD RCRA NonGen / NLR 1026051789 1730 BURGUNDY RD CAC003058678 NE

1/8-1/4 **ENCINITAS, CA 92024**

0.216 mi.

1142 ft. Site 2 of 3 in cluster B Relative: RCRA NonGen / NLR:

Higher Date Form Received by Agency: 20200304

STEVE & BEVERLY ENEWOLD Handler Name: Actual:

1730 BURGUNDY RD Handler Address: 202 ft. Handler City, State, Zip: ENCINITAS, CA 92024 EPA ID: CAC003058678

> Contact Name: STEVE & BEVERLY ENEWOLD 5548 SPINNAKER BAY DRIVE Contact Address: Contact City, State, Zip: LONG BEACH, CA 90803

Contact Telephone: 760-529-3997 Contact Fax: Not reported

Contact Email: VANESSAPIZARRO@ALLIANCE-ENVIRO.COM

Contact Title: Not reported EPA Region: 09

Land Type: Not reported

Federal Waste Generator Description: Not a generator, verified

Non-Notifier: Not reported Biennial Report Cycle: Not reported Accessibility: Not reported Active Site Indicator: Not reported State District Owner: Not reported State District: Not reported

Mailing Address: 5548 SPINNAKER BAY DRIVE Mailing City, State, Zip: LONG BEACH, CA 90803 Owner Name: STEVE & BEVERLY ENEWOLD

Owner Type: Other

Operator Name: STEVE & BEVERLY ENEWOLD

Operator Type: Other Short-Term Generator Activity: No Importer Activity: No Mixed Waste Generator: No Transporter Activity: No Transfer Facility Activity: Nο

Distance Elevation

Site Database(s) EPA ID Number

STEVE & BEVERLY ENEWOLD (Continued)

1026051789

EDR ID Number

Recycler Activity with Storage: No Small Quantity On-Site Burner Exemption: No Smelting Melting and Refining Furnace Exemption: Nο **Underground Injection Control:** No Off-Site Waste Receipt: No Universal Waste Indicator: No Universal Waste Destination Facility: No Federal Universal Waste: Nο

Active Site Fed-Reg Treatment Storage and Disposal Facility:
Active Site Converter Treatment storage and Disposal Facility:
Active Site State-Reg Treatment Storage and Disposal Facility:

Not reported
Not reported

Active Site State-Reg Handler: --

Federal Facility Indicator: Not reported

Hazardous Secondary Material Indicator: N

Sub-Part K Indicator: Not reported

Commercial TSD Indicator: No

Treatment Storage and Disposal Type: Not reported 2018 GPRA Permit Baseline: Not on the Baseline 2018 GPRA Renewals Baseline: Not on the Baseline Permit Renewals Workload Universe: Not reported Permit Workload Universe: Not reported Permit Progress Universe: Not reported Post-Closure Workload Universe: Not reported Closure Workload Universe: Not reported

202 GPRA Corrective Action Baseline:

Corrective Action Workload Universe:

No Subject to Corrective Action Universe:

No Non-TSDFs Where RCRA CA has Been Imposed Universe:

TSDFs Potentially Subject to CA Under 3004 (u)/(v) Universe:

No TSDFs Only Subject to CA under Discretionary Auth Universe:

No

TSDFs Only Subject to CA under Discretionary Auth Universe:

No
No NCAPS ranking:

No No NCAPS ranking

Environmental Control Indicator:

Institutional Control Indicator:

Human Exposure Controls Indicator:

Groundwater Controls Indicator:

N/A

Operating TSDF Universe:

Full Enforcement Universe:

Not reported
Not reported

Significant Non-Complier Universe: No
Unaddressed Significant Non-Complier Universe: No
Addressed Significant Non-Complier Universe: No
Significant Non-Complier With a Compliance Schedule Universe: No

Financial Assurance Required: Not reported Handler Date of Last Change: 20200306 Recognized Trader-Importer: No Recognized Trader-Exporter: No Importer of Spent Lead Acid Batteries: No Exporter of Spent Lead Acid Batteries: No Recycler Activity Without Storage: No Manifest Broker: No Sub-Part P Indicator: Nο

Handler - Owner Operator:

Owner/Operator Indicator: Owner

Owner/Operator Name: STEVE & BEVERLY ENEWOLD

Legal Status: Other
Date Became Current: Not reported

Direction Distance

Elevation Site Database(s) **EPA ID Number**

STEVE & BEVERLY ENEWOLD (Continued)

1026051789

EDR ID Number

Date Ended Current: Not reported

5548 SPINNAKER BAY DRIVE Owner/Operator Address: Owner/Operator City, State, Zip: LONG BEACH, CA 90803

Owner/Operator Telephone: 760-529-3997 Owner/Operator Telephone Ext: Not reported Owner/Operator Fax: Not reported Owner/Operator Email: Not reported

Owner/Operator Indicator: Operator

Owner/Operator Name: STEVE & BEVERLY ENEWOLD

Legal Status: Other Date Became Current: Not reported Date Ended Current: Not reported

Owner/Operator Address: 5548 SPINNAKER BAY DRIVE Owner/Operator City, State, Zip: LONG BEACH, CA 90803

760-529-3997 Owner/Operator Telephone: Owner/Operator Telephone Ext: Not reported Owner/Operator Fax: Not reported Owner/Operator Email: Not reported

Historic Generators:

Receive Date: 20200304

Handler Name: STEVE & BEVERLY ENEWOLD

Not a generator, verified Federal Waste Generator Description:

State District Owner: Not reported

Large Quantity Handler of Universal Waste: No Recognized Trader Importer: No Recognized Trader Exporter: No Spent Lead Acid Battery Importer: No Spent Lead Acid Battery Exporter: No Current Record: Yes

Non Storage Recycler Activity: Not reported Electronic Manifest Broker: Not reported

List of NAICS Codes and Descriptions:

NAICS Code: 56299

NAICS Description: ALL OTHER WASTE MANAGEMENT SERVICES

Facility Has Received Notices of Violations:

No Violations Found Violations:

Evaluation Action Summary:

No Evaluations Found Evaluations:

B7 ENEWOLD, STEVEN & BEVERLY RCRA NonGen / NLR 1024764096 **1730 BURGUNDY ROAD** CAC002983962 ΝE

1/8-1/4 0.216 mi.

Relative:

1142 ft. Site 3 of 3 in cluster B

ENCINITAS, CA 92024

RCRA NonGen / NLR:

Higher Date Form Received by Agency: 20181008

ENEWOLD, STEVEN & BEVERLY Handler Name: Actual:

1730 BURGUNDY ROAD Handler Address: 202 ft. Handler City, State, Zip: ENCINITAS, CA 92024

Direction Distance

EDR ID Number Elevation Site Database(s) **EPA ID Number**

ENEWOLD, STEVEN & BEVERLY (Continued)

1024764096

EPA ID: CAC002983962

ENEWOLD, STEVEN & BEVERLY Contact Name:

1730 BURGUNDY ROAD Contact Address: **ENCINITAS, CA 92024** Contact City, State, Zip:

Contact Telephone: 760-616-9792 Contact Fax: Not reported

Contact Email: VANESSAPIZARRO@ALLIANCE-ENVIRO.COM

Contact Title: Not reported

EPA Region: 09

Land Type: Not reported

Not a generator, verified Federal Waste Generator Description:

Non-Notifier: Not reported Biennial Report Cycle: Not reported Accessibility: Not reported Active Site Indicator: Handler Activities State District Owner: Not reported State District: Not reported

1730 BURGUNDY ROAD Mailing Address: Mailing City, State, Zip: ENCINITAS, CA 92024

ENEWOLD, STEVEN & BEVERLY Owner Name:

Owner Type: Other

Operator Name: **ENEWOLD, STEVEN & BEVERLY**

Operator Type: Other Short-Term Generator Activity: No Importer Activity: No Mixed Waste Generator: Nο Transporter Activity: Nο Transfer Facility Activity: No Recycler Activity with Storage: No Small Quantity On-Site Burner Exemption: No Smelting Melting and Refining Furnace Exemption: Nο **Underground Injection Control:** No Off-Site Waste Receipt: No Universal Waste Indicator: Yes Universal Waste Destination Facility: Yes Federal Universal Waste: No

Active Site Fed-Reg Treatment Storage and Disposal Facility: Not reported Active Site Converter Treatment storage and Disposal Facility: Not reported Active Site State-Reg Treatment Storage and Disposal Facility: Not reported

Active Site State-Reg Handler:

Federal Facility Indicator: Not reported

Hazardous Secondary Material Indicator: Ν Sub-Part K Indicator: Not reported

Commercial TSD Indicator: No

Treatment Storage and Disposal Type: Not reported 2018 GPRA Permit Baseline: Not on the Baseline 2018 GPRA Renewals Baseline: Not on the Baseline

Permit Renewals Workload Universe: Not reported Permit Workload Universe: Not reported Permit Progress Universe: Not reported Post-Closure Workload Universe: Not reported Closure Workload Universe: Not reported

202 GPRA Corrective Action Baseline: No Corrective Action Workload Universe: No Subject to Corrective Action Universe: No Non-TSDFs Where RCRA CA has Been Imposed Universe: No TSDFs Potentially Subject to CA Under 3004 (u)/(v) Universe: No

Direction Distance

EDR ID Number Elevation Site Database(s) **EPA ID Number**

ENEWOLD, STEVEN & BEVERLY (Continued)

1024764096

TSDFs Only Subject to CA under Discretionary Auth Universe: No

No NCAPS ranking Corrective Action Priority Ranking:

Environmental Control Indicator: No Institutional Control Indicator: No Human Exposure Controls Indicator: N/A Groundwater Controls Indicator: N/A

Operating TSDF Universe: Not reported Full Enforcement Universe: Not reported

Significant Non-Complier Universe: No Unaddressed Significant Non-Complier Universe: No Addressed Significant Non-Complier Universe: No Significant Non-Complier With a Compliance Schedule Universe: No

Financial Assurance Required: Not reported Handler Date of Last Change: 20181120 Recognized Trader-Importer: No Recognized Trader-Exporter: No Importer of Spent Lead Acid Batteries: Nο Exporter of Spent Lead Acid Batteries: No Recycler Activity Without Storage: No Manifest Broker: No Sub-Part P Indicator: No

Handler - Owner Operator:

Owner/Operator Indicator: Owner

Owner/Operator Name: ENEWOLD, STEVEN & BEVERLY

Legal Status: Other Date Became Current: Not reported Date Ended Current: Not reported

1730 BURGUNDY ROAD Owner/Operator Address: Owner/Operator City, State, Zip: ENCINITAS, CA 92024

Owner/Operator Telephone: 760-616-9792 Owner/Operator Telephone Ext: Not reported Owner/Operator Fax: Not reported Owner/Operator Email: Not reported

Owner/Operator Indicator: Operator

Owner/Operator Name: **ENEWOLD, STEVEN & BEVERLY**

Legal Status: Other Date Became Current: Not reported Date Ended Current: Not reported

Owner/Operator Address: 1730 BURGUNDY ROAD Owner/Operator City, State, Zip: ENCINITAS, CA 92024

Owner/Operator Telephone: 760-616-9792 Owner/Operator Telephone Ext: Not reported Owner/Operator Fax: Not reported Owner/Operator Email: Not reported

Historic Generators:

Receive Date: 20181008 Handler Name: ENEWOLD, STEVEN & BEVERLY

Federal Waste Generator Description: Not a generator, verified

State District Owner: Not reported

Large Quantity Handler of Universal Waste: No Recognized Trader Importer: No Recognized Trader Exporter: No

MAP FINDINGS Map ID Direction

Distance

EDR ID Number Elevation Site Database(s) **EPA ID Number**

ENEWOLD, STEVEN & BEVERLY (Continued)

1024764096

Spent Lead Acid Battery Importer: No Spent Lead Acid Battery Exporter: No Current Record: Yes

Non Storage Recycler Activity: Not reported Electronic Manifest Broker: Not reported

List of NAICS Codes and Descriptions:

NAICS Code:

NAICS Description: ALL OTHER WASTE MANAGEMENT SERVICES

Facility Has Received Notices of Violations:

Violations: No Violations Found

Evaluation Action Summary:

No Evaluations Found **Evaluations:**

NATALIE CAUDILLO RCRA NonGen / NLR 1025852655 WNW **408 ANDREW AVE** CAC003032828

1/8-1/4 **ENCINITAS, CA 92024**

0.233 mi. 1231 ft.

Relative: RCRA NonGen / NLR:

Lower Date Form Received by Agency: 20190909

NATALIE CAUDILLO Handler Name: Actual: Handler Address:

408 ANDREW AVE 122 ft. ENCINITAS, CA 92024-1146 Handler City, State, Zip:

> EPA ID: CAC003032828 Contact Name: NATALIE CAUDILLO

Contact Address: **408 ANDREW AVE** ENCINITAS, CA 92024-1146 Contact City, State, Zip:

Contact Telephone: 760-450-5916 Contact Fax: Not reported

Contact Email: RTRIM@HSABATEMENT.COM

Contact Title: Not reported EPA Region: 09

Land Type: Not reported

Federal Waste Generator Description: Not a generator, verified

Non-Notifier: Not reported Biennial Report Cycle: Not reported Accessibility: Not reported Active Site Indicator: Not reported State District Owner: Not reported State District: Not reported Mailing Address: 408 ANDREW AVE

Mailing City, State, Zip: ENCINITAS, CA 92024-1146

Owner Name: NATALIE CAUDILLO

Owner Type: Other

Operator Name: NATALIE CAUDILLO

Operator Type: Other Short-Term Generator Activity: No Importer Activity: No Mixed Waste Generator: No Transporter Activity: No Transfer Facility Activity: Nο

Distance

Elevation Site Database(s) EPA ID Number

NATALIE CAUDILLO (Continued)

1025852655

EDR ID Number

Recycler Activity with Storage: No Small Quantity On-Site Burner Exemption: No Smelting Melting and Refining Furnace Exemption: Nο **Underground Injection Control:** No Off-Site Waste Receipt: No Universal Waste Indicator: No Universal Waste Destination Facility: No Federal Universal Waste: Nο

Active Site Fed-Reg Treatment Storage and Disposal Facility:
Active Site Converter Treatment storage and Disposal Facility:
Active Site State-Reg Treatment Storage and Disposal Facility:
Not reported
Not reported

Active Site State-Reg Handler: --

Federal Facility Indicator: Not reported

Hazardous Secondary Material Indicator: N

Sub-Part K Indicator: Not reported

Commercial TSD Indicator: No
Treatment Storage and Disposal Type: Not reported

2018 GPRA Permit Baseline:

2018 GPRA Renewals Baseline:

Permit Renewals Workload Universe:

Permit Workload Universe:

Permit Progress Universe:

Post-Closure Workload Universe:

Closure Workload Universe:

Not reported

Not reported

Not reported

Not reported

Not reported

Not reported

202 GPRA Corrective Action Baseline:

Corrective Action Workload Universe:

No Subject to Corrective Action Universe:

No Non-TSDFs Where RCRA CA has Been Imposed Universe:

TSDFs Potentially Subject to CA Under 3004 (u)/(v) Universe:

No TSDFs Only Subject to CA under Discretionary Auth Universe:

No

Corrective Action Priority Ranking: No NCAPS ranking

Environmental Control Indicator:

Institutional Control Indicator:

Human Exposure Controls Indicator:

Groundwater Controls Indicator:

N/A

Operation TCPE University

Operating TSDF Universe:

Full Enforcement Universe:

Not reported

Not reported

Significant Non-Complier Universe:

Unaddressed Significant Non-Complier Universe:

No
Addressed Significant Non-Complier Universe:

No
Significant Non-Complier With a Compliance Schedule Universe:

No
Financial Assurance Required:

No
Not reported

Handler Date of Last Change: 20190910 Recognized Trader-Importer: No Recognized Trader-Exporter: No Importer of Spent Lead Acid Batteries: No Exporter of Spent Lead Acid Batteries: No Recycler Activity Without Storage: No Manifest Broker: No Sub-Part P Indicator: Nο

Handler - Owner Operator:

Owner/Operator Indicator: Owner

Owner/Operator Name: NATALIE CAUDILLO

Legal Status: Other
Date Became Current: Not reported

Direction Distance

EDR ID Number Elevation Site Database(s) **EPA ID Number**

NATALIE CAUDILLO (Continued)

1025852655

Date Ended Current: Not reported 408 ANDREW AVE Owner/Operator Address:

Owner/Operator City, State, Zip: ENCINITAS, CA 92024-1146

Owner/Operator Telephone: 760-550-7739 Owner/Operator Telephone Ext: Not reported Owner/Operator Fax: Not reported Owner/Operator Email: Not reported

Owner/Operator Indicator: Operator

Owner/Operator Name: NATALIE CAUDILLO

Legal Status: Other Date Became Current: Not reported Date Ended Current: Not reported Owner/Operator Address: 408 ANDREW AVE

Owner/Operator City, State, Zip: ENCINITAS, CA 92024-1146

Owner/Operator Telephone: 760-450-5916 Owner/Operator Telephone Ext: Not reported Owner/Operator Fax: Not reported Owner/Operator Email: Not reported

Historic Generators:

Receive Date: 20190909

Handler Name: NATALIE CAUDILLO

Not a generator, verified Federal Waste Generator Description:

State District Owner: Not reported

Large Quantity Handler of Universal Waste: No Recognized Trader Importer: No Recognized Trader Exporter: No Spent Lead Acid Battery Importer: No Spent Lead Acid Battery Exporter: No Current Record: Yes

Non Storage Recycler Activity: Not reported Electronic Manifest Broker: Not reported

List of NAICS Codes and Descriptions:

NAICS Code: 56299

NAICS Description: ALL OTHER WASTE MANAGEMENT SERVICES

Facility Has Received Notices of Violations:

No Violations Found Violations:

Evaluation Action Summary:

No Evaluations Found Evaluations:

JAIME SIMON RCRA NonGen / NLR 1026808092

1714 EOLUS AVE West 1/8-1/4 **ENCINITAS, CA 92024**

0.237 mi. 1254 ft.

Relative: RCRA NonGen / NLR:

Lower Date Form Received by Agency: 20210519

Handler Name: JAIME SIMON Actual:

1714 EOLUS AVE Handler Address: 139 ft. Handler City, State, Zip: ENCINITAS, CA 92024 CAC003120394

Map ID MAP FINDINGS
Direction

Distance
Elevation Site

JAIME SIMON (Continued) 1026808092

 EPA ID:
 CAC003120394

 Contact Name:
 JAIME SIMON

 Contact Address:
 1714 EOLUS AVE

 Contact City, State, Zip:
 ENCINITAS, CA 92024

Contact Telephone: 760-420-3578
Contact Fax: Not reported

Contact Email: HBACCOUNTING@ECOMINDEDSOLUTIONS.COM

Contact Title: Not reported

EPA Region: 09

Land Type: Not reported

Federal Waste Generator Description: Not a generator, verified

Non-Notifier: Not reported Biennial Report Cycle: Not reported Accessibility: Not reported Active Site Indicator: Not reported State District Owner: Not reported State District: Not reported Mailing Address: 1714 EOLUS AVE Mailing City, State, Zip: ENCINITAS, CA 92024

Owner Name: JAIME SIMON

Owner Type: Other

Operator Name: JAIME SIMON

Operator Type: Other Short-Term Generator Activity: No Importer Activity: No Mixed Waste Generator: Nο Transporter Activity: Nο Transfer Facility Activity: No Recycler Activity with Storage: No Small Quantity On-Site Burner Exemption: No Smelting Melting and Refining Furnace Exemption: Nο **Underground Injection Control:** No Off-Site Waste Receipt: No Universal Waste Indicator: No Universal Waste Destination Facility: No

Federal Universal Waste:

Active Site Fed-Reg Treatment Storage and Disposal Facility:

Active Site Converter Treatment storage and Disposal Facility:

Active Site State-Reg Treatment Storage and Disposal Facility:

Not reported

Not reported

Active Site State-Reg Handler: -

Federal Facility Indicator: Not reported

Hazardous Secondary Material Indicator: N

Sub-Part K Indicator: Not reported

Commercial TSD Indicator: No

Treatment Storage and Disposal Type:

2018 GPRA Permit Baseline:

2018 GPRA Renewals Baseline:

Not on the Baseline

Not on the Baseline

Permit Renewals Workload Universe:
Permit Progress Universe:
Permit Progress Universe:
Post-Closure Workload Universe:
Not reported
Post-Closure Workload Universe:
Not reported
Not reported
Not reported
Not reported

202 GPRA Corrective Action Baseline:

Corrective Action Workload Universe:

Subject to Corrective Action Universe:

No
Non-TSDFs Where RCRA CA has Been Imposed Universe:

TSDFs Potentially Subject to CA Under 3004 (u)/(v) Universe:

No

EDR ID Number

EPA ID Number

Database(s)

Direction Distance

Elevation Site Database(s) EPA ID Number

JAIME SIMON (Continued)

TSDFs Only Subject to CA under Discretionary Auth Universe: No

Corrective Action Priority Ranking: No NCAPS ranking

Environmental Control Indicator:

Institutional Control Indicator:

Human Exposure Controls Indicator:

N/A

Groundwater Controls Indicator:

N/A

Operating TSDF Universe: Not reported Full Enforcement Universe: Not reported

Significant Non-Complier Universe: No Unaddressed Significant Non-Complier Universe: No Addressed Significant Non-Complier Universe: No Significant Non-Complier With a Compliance Schedule Universe: No

Financial Assurance Required: Not reported Handler Date of Last Change: 20210521 Recognized Trader-Importer: No Recognized Trader-Exporter: No Importer of Spent Lead Acid Batteries: No Exporter of Spent Lead Acid Batteries: No Recycler Activity Without Storage: No Manifest Broker: No Sub-Part P Indicator: No

Handler - Owner Operator:

Owner/Operator Indicator: Owner
Owner/Operator Name: JAIME SIMON

Legal Status: Other

Date Became Current: Not reported

Date Ended Current: Not reported

Owner/Operator Address: 1714 EOLUS AVE

Owner/Operator City,State,Zip: ENCINITAS, CA 92024

Owner/Operator Telephone: 760-420-3578
Owner/Operator Telephone Ext: Not reported
Owner/Operator Fax: Not reported
Owner/Operator Email: Not reported

Owner/Operator Indicator:
Owner/Operator Name:
Ugal Status:
Other
Date Became Current:
Date Ended Current:
Owner/Operator Address:
Owner/Operator City, State, Zip:
Operator
JAIME SIMON
Other
Not reported
Not reported
Not reported
T714 EOLUS AVE
ENCINITAS, CA 92024

Owner/Operator Telephone: 760-420-3578
Owner/Operator Telephone Ext: Not reported
Owner/Operator Fax: Not reported
Owner/Operator Email: Not reported

Historic Generators:

Receive Date: 20210519

Handler Name: JAIME SIMON

Federal Waste Generator Description: Not a generator, verified

State District Owner: Not reported

Large Quantity Handler of Universal Waste: No Recognized Trader Importer: No Recognized Trader Exporter: No

EDR ID Number

1026808092

Direction Distance

EDR ID Number Elevation Site Database(s) **EPA ID Number**

JAIME SIMON (Continued) 1026808092

Spent Lead Acid Battery Importer: No Spent Lead Acid Battery Exporter: No Current Record: Yes Non Storage Recycler Activity: No Electronic Manifest Broker: No

List of NAICS Codes and Descriptions:

NAICS Code:

NAICS Description: ALL OTHER WASTE MANAGEMENT SERVICES

Facility Has Received Notices of Violations:

Violations: No Violations Found

Evaluation Action Summary:

No Evaluations Found **Evaluations:**

A10 PROPOSED 19 UNIT SUBDIVISION SAN DIEGO CO. SAM S108087033 **1492 HYMETTUS AVENUE** CPS-SLIC SW N/A

1/8-1/4 **ENCINITAS, CA 92024** 0.241 mi.

1270 ft. Site 2 of 2 in cluster A **CIWQS CERS**

Relative:

Lower SAN DIEGO CO. SAM:

Name: **HYMETTUS ESTATE** Actual: Address: 145 ft. 1492 HYMETTUS AV ENCINITAS, CA 92024

City,State,Zip: Case Number: H99106-001

Agency: **DEH Site Assessment & Mitigation**

Funding: Private - VAP Facility Type: Soils Only

Facility Status: Preliminary Assessment

3/22/2006 Date: Date Began: Not reported

CPS-SLIC:

HYMETTUS ESTATE Name: Address: 1492 HYMETTUS AV City, State, Zip: ENCINITAS, CA 92024

Region: STATE

Facility Status: Completed - Case Closed

Status Date: 07/19/2011 Global Id: T06019732789

SAN DIEGO COUNTY LOP Lead Agency:

Lead Agency Case Number: H99106-001 33.076143 Latitude: Longitude: -117.299341

Case Type: Cleanup Program Site

Case Worker: CF

Local Agency: SAN DIEGO COUNTY LOP

RB Case Number: Not reported File Location: Local Agency

Potential Media Affected:

Potential Contaminants of Concern: Chlordane, DDD / DDE / DDT, Other Insecticides / Pesticide / Fumigants

/ Herbicides

DEED CHMIRS Map ID MAP FINDINGS
Direction

Distance Elevation Site

Site Database(s) EPA ID Number

PROPOSED 19 UNIT SUBDIVISION (Continued)

S108087033

EDR ID Number

Site History:

The property at 1492 Hymettus Avenue in Encinitas, California, was formerly used for agricultural purposes (i.e., citrus groves and row crops) in the 1930s and 1940s. Although aerial photographs indicate that the land was unused in the 1950s, greenhouses were constructed on the property in the 1960s or early 1970s for growing flowers. The flowering-growing activities continued until June 2007, when the property was sold to a prospective developer. Past agricultural use of the property is inferred to have involved the application of pesticides to site soils. Site investigations were performed in 2005 and 2006 by Vinje & Middleton in anticipation of residential development that indicated the presence of minor concentrations of the following pesticides: 4,4-DDD, 4,4-DDE, 4,4-DDT, endosulfan, and methoxychlor. However, the pesticide dieldrin was detected in soil samples at concentrations that exceed the California Health Soil Screening Level (CHSSL) for the compound (i.e., 35 micrograms per kilogram [a%g/kg]) and the U.S. EPA Region IX Residential Preliminary Remediation Goal of 30 a%g/kg. The maximum detected concentration of dieldrin in the 66 soil samples analyzed was 920 a%g/kg. The arithmetic mean concentration was for soil to a depth of 5.5 feet was calculated by Vinje & Middleton to be 114.3 a%g/kg for the area investigated. A geotechnical investigation was also performed by Vinje & Middleton in 2005 that identified fill materials in the central area of the property. The fill materials were described as occurring from the ground surface to a depth of approximately five feet. The lateral extent of the fill was not determined due to access limitations (i.e., greenhouses covered nearly 98% of the property). Noting that past agricultural practices usually introduced pesticides to the top 2 to 3 feet of soil, Vinje & Middleton surmised that soils previously impacted with pesticides had been graded and used to fill a drainage swale prior to construction of the greenhouses. [A topographic low does appear on a 1949 map on the western side of the propertyl, A Revised Remedial Action Work Plan to bury the dieldrin-impacted soil and cover it with clean soil excavated at the site, as well as imported fill, was approved on October 26, 2010. Grading operations in association with redevelopment of the site for construction of residential units began March 1, 2011.

Click here to access the California GeoTracker records for this facility:

Name: PROPOSED 19 UNIT SUBDIVISION

Address: 1492 HYMETTUS AVENUE
City, State, Zip: ENCINITAS, CA 92024

Region: STATE

Facility Status: Completed - Case Closed

 Status Date:
 10/24/2011

 Global Id:
 T10000003208

Lead Agency: SAN DIEGO COUNTY LOP

 Lead Agency Case Number:
 H99106-002

 Latitude:
 33.076078

 Longitude:
 -117.299296

Case Type: Cleanup Program Site

Case Worker: CF

Local Agency: SAN DIEGO COUNTY LOP

RB Case Number: Not reported File Location: Local Agency

Potential Media Affected: Soil

Potential Contaminants of Concern: Other Insecticides / Pesticide / Fumigants / Herbicides

Map ID
Direction
Distance

MAP FINDINGS

Database(s)

EDR ID Number EPA ID Number

PROPOSED 19 UNIT SUBDIVISION (Continued)

S108087033

Site History:

Elevation

Site

DEH Case #H99106-002 was opened under the Voluntary Assistance Program (VAP) to address additional remedial work required at 1492 Hymettus Avenue in Encinitas following the closure of Case #H99106-001. Site characterization activities performed in 2006 indicated that the detected concentrations of the pesticide dieldrin in soil beneath the site exceeded its California Human Health Screening Level (CHHSL). Under the original case (#H99106-001), remediation of the dieldrin-impacted soil at the site was performed under a work plan approved by DEH on October 26, 2010. Dieldrin-impacted soil underlying the foundation footprints, front-yards and side-yards of the proposed 19-lot subdivision was excavated to an initial depth of seven feet below design finished grade. The impacted soil was temporarily stockpiled onsite while the excavated areas were deepened to approximately 14 feet. Non-impacted soil removed from the lower portion of the excavated areas was also temporarily stockpiled. [Note; non-impacted soil is used here to designate soil in which organochlorine pesticides were not detected or where analytical results indicated concentrations below CHHSLs]. After the collection of confirmation samples from the base of the excavated areas, the dieldrin-impacted soil was placed in the bottom portions of the excavated areas up to a depth of seven feet below design finished grade. A geotextile liner was placed on top of the dieldrin-impacted soil as a marker in the event any future excavation was performed. Following placement of the liner, stockpiled, non-impacted soil was used to fill the upper portion of the excavated areas. Additional non-impacted soil was imported from offsite locations and placed to augment the final cover at the site. Grading of the site to achieve design final grade was performed under a permit issued by the City of Encinitas to the developer (City Ventures). During the Citys review of the final grading map, it was found that the top of the dieldrin-impacted soil, which was covered with a geotextile marker, was less than seven feet below designed finish grade at front-yard locations of Lots 1 through 10. The sloping front-yards featured drainage swales to channel runoff into planned sediment retention basins. The retention basins were located in an easement between these lots and the road within the interior of the subdivision (Halia Court). Case #H99106-002 was opened to provide regulatory oversight for the additional work needed to provide a uniform, seven-foot-thick, cover fill of non-impacted soil over the entire remediated area. Borings were advanced by the consultant (Stantec) near the drainage swales or planned retention basins to allow collection of soil samples for analysis of organochlorine pesticides, including dieldrin. Detection of dieldrin at concentrations above the remedial action level (35 micrograms per kilogram) at depths of less than seven feet below design finished grade served to indicate the areas requiring additional remedial work. On August 3, 2011, City Ventures began excavating soils from the front-yards of Lots 6 through 10. The area immediately adjoining the easement was excavated a maximum of one-to-three feet below the existing geotextile marker to achieve the required depth. Diedrin-impacted soils were reburied in the disposal area established beneath Lots 15 and 16 and covered with a seven-foot-thick layer of non-impacted soil. A new geotextile marker was placed at the bottom of the excavated front-yard areas at a depth of seven feet, which were then filled with non-impacted soil up to design finished grade. Soil was removed near three sediment retention basins in the easement between the front-yards of Lots 1 through 5 and Halia Court from

Direction Distance

Elevation Site Database(s) EPA ID Number

PROPOSED 19 UNIT SUBDIVISION (Continued)

S108087033

EDR ID Number

September 14 through 26, 2011. The excavation terminated at a depth approximately 0.5 feet below the existing geotextile marker. The excavated soil was temporarily stockpiled onsite. Following placement of a new geotextile marker, non-impacted soil was then placed in the excavated areas to provide a seven-foot-thick cap. The excavated, stockpiled soil was then transported under manifest to an offsite disposal facility. The existing environmental covenant addressing the remediated dieldrin-impacted soil at the site was re-recorded with a revised map that shows the surveyed elevations of the top of the dieldrin-impacted soil in the subsurface. The additional work performed at the site to provide seven feet of non-impacted soil over the entire area underlain by dieldrin-impacted soil brings the site into conformance with the work plan approved in October 2010. Stantec has recommended no further action at the site and case closure. DEH concurs with these recommendations.

Click here to access the California GeoTracker records for this facility:

DEED:

Name: PROPOSED 19 UNIT SUBDIVISION

Address: 1492 HYMETTUS AVENUE City,State,Zip: ENCINITAS, CA 92024

Envirostor ID: T10000003208
Area: Not reported
Sub Area: Not reported
Site Type: SLIC

Status: COMPLETED - CASE CLOSED

Agency: SWRCB Covenant Uploaded: Y Deed Date(s): 10/17/2011

File Name: Geotracker Land Use/Deed Restrictions

CHMIRS:

Name: Not reported Address: 1492 HYMETTUS AVE

City, State, Zip: ENCINITAS, CA 92024

OES Incident Number: 1-2302 OES notification: 04/11/2011 **OES Date:** Not reported **OES Time:** Not reported **Date Completed:** Not reported Property Use: Not reported Not reported Agency Id Number: Agency Incident Number: Not reported Time Notified: Not reported Time Completed: Not reported Surrounding Area: Not reported **Estimated Temperature:** Not reported Not reported Property Management: More Than Two Substances Involved?: Not reported Resp Agncy Personel # Of Decontaminated: Not reported Responding Agency Personel # Of Injuries: Not reported Responding Agency Personel # Of Fatalities: Not reported Others Number Of Decontaminated: Not reported Others Number Of Injuries: Not reported Others Number Of Fatalities: Not reported

Direction Distance

Elevation Site Database(s) EPA ID Number

PROPOSED 19 UNIT SUBDIVISION (Continued)

S108087033

EDR ID Number

Vehicle Make/year: Not reported Vehicle License Number: Not reported Vehicle State: Not reported Vehicle Id Number: Not reported CA DOT PUC/ICC Number: Not reported Not reported Company Name: Not reported Reporting Officer Name/ID: Report Date: Not reported Facility Telephone: Not reported Waterway Involved: Unknown Waterway: None Given Spill Site: Other Cleanup By: Unknown Containment: Not reported What Happened: Not reported Type: Not reported Measure: Lbs. Other: Not reported Date/Time: 1200

 Other:
 Not repor

 Date/Time:
 1200

 Year:
 2011

 Agency:
 NRC

 Incident Date:
 3/2/2011

Admin Agency: San Diego County Health Services Department

UNK

Amount: Not reported
Contained: Unknown
Site Type: None Given
E Date: Not reported
Substance: Heavy Metals

Quantity Released:

Unknown: Not reported Substance #2: Not reported Substance #3: Not reported Evacuations: Not reported Number of Injuries: Not reported Not reported Number of Fatalities: #1 Pipeline: Not reported #2 Pipeline: Not reported #3 Pipeline: Not reported #1 Vessel >= 300 Tons: Not reported #2 Vessel >= 300 Tons: Not reported Not reported #3 Vessel >= 300 Tons: Not reported Evacs: Injuries: Not reported Fatals: Not reported Not reported Comments:

DESTRUCTION OF A GREENHOUSE AND THE GRADING OF THE PROPERTY CAUSED ILLNESS TO MEMBERS OF THE NEARBY NEIGHBORHOOD. CALLER STATED THAT THE LAND THAT THE GREENHOUSE STOOD ON IS CONTAMINATED BY PESTICIDES. SHE BELIEVES THAT STORM RUNOFF FROM THE SITE WAS CONTAMINATED WITH PESTICIDES. SHE ALSO BELIEVES THAT SHE AND THE NEIGHBORS HAVE BEEN EXPOSED TO HEAVY METALS FROM UTILITY LINES.

SHE STATED THAT VIDEO OF ACTIVITY IN THE

NEIGHBORHOOD IS AVAILABLE ON HTTPS://PICASAWEB.GOOGLE.

Direction Distance

EDR ID Number Elevation Site Database(s) **EPA ID Number**

PROPOSED 19 UNIT SUBDIVISION (Continued)

S108087033

COM-JSTRATTMAN-CAMERA?AUTHKEY= GB1SRGCKXQUPBBHCLEAQ#

Name: Not reported Address: 1492 HYMETTUS AVENUE

City, State, Zip: **ENCINITAS, CA 92024**

OES Incident Number: 1-2013 OES notification: 03/29/2011 OES Date: Not reported **OES Time:** Not reported Date Completed: Not reported Property Use: Not reported Agency Id Number: Not reported Agency Incident Number: Not reported Time Notified: Not reported Time Completed: Not reported Not reported Surrounding Area: **Estimated Temperature:** Not reported **Property Management:** Not reported More Than Two Substances Involved?: Not reported Resp Agncy Personel # Of Decontaminated: Not reported Responding Agency Personel # Of Injuries: Not reported Not reported Responding Agency Personel # Of Fatalities: Others Number Of Decontaminated: Not reported Others Number Of Injuries: Not reported Others Number Of Fatalities: Not reported Vehicle Make/year: Not reported Vehicle License Number: Not reported Vehicle State: Not reported Vehicle Id Number: Not reported

Facility Telephone: Not reported Waterway Involved: Yes

CA DOT PUC/ICC Number:

Reporting Officer Name/ID:

Company Name:

Report Date:

Waterway: Storm Drain, runs to Batiguitos Lagoon at the border of Encinitas and

Carlbad

Not reported

Not reported

Not reported

Not reported

Spill Site: Other Cleanup By: None Containment: Not reported What Happened: Not reported Type: Not reported Measure: Lbs.

Other: Not reported Date/Time: 800

Year: 2011 Agency: Private Citizen Incident Date: 3/2/2011

San Diego County Health Services Department Admin Agency:

Amount: Not reported Contained: Unknown

Site Type: Storm Drain, runs to Batiguitos Lagoon at the border of Encinitas and Carlbad

E Date: Not reported

Substance: Volatile Organic Compound

Quantity Released: Unknown Unknown: Not reported

Distance
Elevation Site Distance

Database(s)

PROPOSED 19 UNIT SUBDIVISION (Continued)

S108087033

EDR ID Number

EPA ID Number

Substance #2: Not reported Substance #3: Not reported Evacuations: Not reported

Number of Injuries: 16

Number of Fatalities: Not reported #1 Pipeline: Not reported Not reported #2 Pipeline: #3 Pipeline: Not reported #1 Vessel >= 300 Tons: Not reported #2 Vessel >= 300 Tons: Not reported #3 Vessel >= 300 Tons: Not reported Evacs: Not reported Injuries: Not reported Fatals: Not reported Comments: Not reported

Description: ONGOING RELEASE - Caller states she is concerned

about dust clouds in the area for two weeks from a construction site of an old green house. Caller states there is a high Dieldren count in the soil as well as other pesticides and due to the rain weather event, there was free standing water on-site. Last week, a neighbor advised they noticed the responsible party vacuuming up the water and dumping it into a storm drain off of Parkwood Lane. In addition, 16 people have been

fallen ill and 25 people are complaining of

symptoms in the area.

Not reported

Name: Not reported Address: 1492 HYMETTUS AVE

City,State,Zip: LEUCADIA, CA 92024

OES Incident Number: 1-3605 OES notification: 06/16/2011 **OES Date:** Not reported OES Time: Not reported **Date Completed:** Not reported Property Use: Not reported Agency Id Number: Not reported Agency Incident Number: Not reported Time Notified: Not reported Not reported Time Completed: Surrounding Area: Not reported **Estimated Temperature:** Not reported Property Management: Not reported More Than Two Substances Involved?: Not reported Resp Agncy Personel # Of Decontaminated: Not reported Responding Agency Personel # Of Injuries: Not reported Responding Agency Personel # Of Fatalities: Not reported Others Number Of Decontaminated: Not reported Others Number Of Injuries: Not reported Not reported Others Number Of Fatalities: Vehicle Make/year: Not reported Not reported Vehicle License Number: Vehicle State: Not reported Vehicle Id Number: Not reported CA DOT PUC/ICC Number: Not reported

Company Name:

Direction Distance

Elevation Site Database(s) EPA ID Number

PROPOSED 19 UNIT SUBDIVISION (Continued)

Incident Date:

S108087033

EDR ID Number

Reporting Officer Name/ID:
Report Date:
Report Date:
Facility Telephone:
Waterway Involved:
Not reported
No

Waterway: Not reported
Spill Site: Merchant/Business
Cleanup By: Unknown
Containment: Not reported

What Happened:
Type:
Not reported
Type:
Not reported
Measure:
Unknown
Other:
Not reported
Date/Time:
800
Year:
2011
Agency:
NRC

Admin Agency: San Diego County Health Services Department

2/14/2011

Amount: Not reported Contained: Unknown Site Type: Not reported E Date: Not reported Substance: Dieldrin Quantity Released: Unknown Unknown: Not reported Substance #2: Not reported Not reported Substance #3: Evacuations: Not reported Number of Injuries: Not reported Number of Fatalities: Not reported #1 Pipeline: Not reported #2 Pipeline: Not reported #3 Pipeline: Not reported #1 Vessel >= 300 Tons: Not reported #2 Vessel >= 300 Tons: Not reported #3 Vessel >= 300 Tons: Not reported Evacs: Not reported

Description: Per NRC #979854 "Caller stated that there known

Not reported

Not reported

Not reported

high levels of Dieldren, into the atmosphere due to grading of the soil in the area, the neighbors of the area were complaining because of all of the dust in the area." Remedial actions: "None."

CIWQS:

Injuries:

Fatals:

Comments:

Name: NORTH POINTE

Address: 1492 HYMETTUS AVENUE
City, State, Zip: ENCINITAS, CA 92024
Agency: City Ventures Homebuilding

Agency: City Ventures Homebuilding LLC
Agency Address: 2850 red hill ave suite 200, Santa Ana, CA 92705

Place/Project Type: Construction - Residential

SIC/NAICS: Not reported

Region: 9

Program: CONSTW Regulatory Measure Status: Terminated

Regulatory Measure Type: Storm water construction

Direction Distance

EDR ID Number Elevation Site Database(s) **EPA ID Number**

PROPOSED 19 UNIT SUBDIVISION (Continued)

S108087033

2009-0009-DWQ Order Number: WDID: 9 37C359957 NPDES Number: CAS000002 Adoption Date: Not reported 11/30/2010 Effective Date: 09/26/2013 Termination Date: Expiration/Review Date: Not reported Not reported Design Flow: Major/Minor: Not reported Complexity: Not reported TTWQ: Not reported

Enforcement Actions within 5 years: Violations within 5 years: Latitude: 33.07642 Longitude: -117.29934

CERS:

Name: PROPOSED 19 UNIT SUBDIVISION

Address: 1492 HYMETTUS AVENUE City,State,Zip: ENCINITAS, CA 92024

Site ID: 187027 T10000003208 CERS ID: **CERS** Description: Cleanup Program Site

Affiliation:

Local Agency Caseworker Affiliation Type Desc:

CAROL FENNER - SAN DIEGO COUNTY LOP **Entity Name:**

Entity Title: Not reported Affiliation Address: P.O. Box 129261 Affiliation City: San Diego Affiliation State: CA

Affiliation Country: Not reported Affiliation Zip: Not reported

Affiliation Phone:

Name: **HYMETTUS ESTATE** Address: 1492 HYMETTUS AV City, State, Zip: ENCINITAS, CA 92024

Site ID: 256070 CERS ID: T06019732789 CERS Description: Cleanup Program Site

Affiliation:

Affiliation Type Desc: Local Agency Caseworker

CAROL FENNER - SAN DIEGO COUNTY LOP Entity Name:

Entity Title: Not reported P.O. Box 129261 Affiliation Address: Affiliation City: San Diego Affiliation State: CA Affiliation Country: Not reported

Affiliation Zip: Not reported

Affiliation Phone:

Direction Distance

Elevation Site Database(s) **EPA ID Number**

C11 LA COSTA CHEVRON LUST S111760418 NW N/A

540 LA COSTA AV Cortese **NPDES** 1/4-1/2 **ENCINITAS, CA 92024**

LA COSTA CHEVRON

540 LA COSTA AV

0.273 mi.

1441 ft. Site 1 of 2 in cluster C

LUST: Relative: Lower Name:

Address: Actual: City,State,Zip: 67 ft.

ENCINITAS, CA 920241115 Lead Agency: SAN DIEGO COUNTY LOP Case Type: LUST Cleanup Site

Geo Track: http://geotracker.waterboards.ca.gov/profile_report.asp?global_id=T0607302127

Global Id: T0607302127 Latitude: 33.0842136 Longitude: -117.2995927

Status: Completed - Case Closed

Status Date: 01/04/2001 Case Worker: SW RB Case Number: 9UT3365

SAN DIEGO COUNTY LOP Local Agency:

File Location: Local Agency Local Case Number: H12458-001

Potential Media Affect: Other Groundwater (uses other than drinking water)

Potential Contaminants of Concern: Gasoline Site History: Not reported

LUST:

Global Id: T0607302127

Contact Type: Local Agency Caseworker Contact Name: SCOTT WELDON SAN DIEGO COUNTY LOP Organization Name:

Address: P.O. Box 129261 City: San Diego

Email: scott.weldon@sdcounty.ca.gov

Phone Number: Not reported

LUST:

Global Id: T0607302127 Action Type: Other 03/02/1995 Date: Action: Leak Began

Global Id: T0607302127 Action Type: Other 03/02/1995 Date: Action: Leak Stopped

Global Id: T0607302127 Action Type: **ENFORCEMENT** 12/26/2000 Date:

Action: Closure/No Further Action Letter

Global Id: T0607302127 Action Type: Other 03/02/1995 Date: Action: Leak Discovery

Global Id: T0607302127 **EDR ID Number**

Direction Distance

Elevation Site Database(s) EPA ID Number

LA COSTA CHEVRON (Continued)

S111760418

EDR ID Number

Action Type: Other
Date: 03/07/1995
Action: Leak Reported

LUST:

Global Id: T0607302127

Status: Open - Case Begin Date

Status Date: 03/02/1995

Global Id: T0607302127

Status: Completed - Case Closed

Status Date: 01/04/2001

CORTESE:

Name: LA COSTA CHEVRON Address: 540 LA COSTA AV

City, State, Zip: ENCINITAS, CA 920241115

Region: CORTESE
Envirostor Id: Not reported
Global ID: T0607302127

Site/Facility Type: LUST CLEANUP SITE

Cleanup Status: COMPLETED - CASE CLOSED

Status Date: Not reported Site Code: Not reported Latitude: Not reported Longitude: Not reported Owner: Not reported Enf Type: Not reported Swat R: Not reported Flag: active Order No: Not reported Waste Discharge System No: Not reported Not reported Effective Date: Region 2: Not reported WID Id: Not reported

Solid Waste Id No: Not reported Waste Management Uit Name: Not reported File Name: Active Open

NPDES:

Name: CHEVRON SERVICES STATION

Address: 540 LA COSTA AVE
City, State, Zip: ENCINITAS, CA 92024

Facility Status: Not reported NPDES Number: Not reported Not reported Region: Agency Number: Not reported Regulatory Measure ID: Not reported Place ID: Not reported Order Number: Not reported WDID: Not reported Regulatory Measure Type: Construction Program Type: Not reported Adoption Date Of Regulatory Measure: Not reported Effective Date Of Regulatory Measure: Not reported

Direction Distance

Distance Elevation Site EDR ID Number

EDR ID Number

EPA ID Number

LA COSTA CHEVRON (Continued)

S111760418

S104747343

N/A

SAN DIEGO CO. SAM

San Diego Co. HMMD

CERS HAZ WASTE

CERS TANKS

CERS HWTS

Termination Date Of Regulatory Measure: Not reported Expiration Date Of Regulatory Measure: Not reported Discharge Address: Not reported Discharge Name: Not reported Discharge City: Not reported Discharge State: Not reported Discharge Zip: Not reported Status: Returned Status Date: 04/18/2007 Operator Name: Chevron

Operator Address: 145 S State College Blvd Ste 400

Operator City: Brea
Operator State: California
Operator Zip: 92821

C12 CHEVRON STATION #95664/1943

NW 540 LA COSTA AVE

1/4-1/2 ENCINITAS, CA 92024

0.273 mi.

1441 ft. Site 2 of 2 in cluster C

Relative:

Lower SAN DIEGO CO. SAM:

Actual: Name: LA COSTA CHEVRON 67 ft. Address: 540 LA COSTA AV

City, State, Zip: ENCINITAS, CA 920241115

Case Number: H12458-001

Agency: DEH Site Assessment & Mitigation

Funding: LOP - Federal Fund

Facility Type: GW With No Beneficial Use Designation

Facility Status: Closed Case
Date: 1/4/2001
Date Began: 3/2/1995

HMMD SAN DIEGO:

Name: LA COSTA CHEVRON Address: 540 LA COSTA AV City,State,Zip: ENCINITAS, CA 92024

Permit Number: 112458
Business Type: 6HK29
EPA Id Number: CAL000007354

 APN:
 216-030-51-00

 Last HMMD Inspection:
 08/06/2001

 Facility Telephone:
 760-436-9513

 Permit Status:
 CHNG

 Permit Expiration:
 04/30/2003

 Date Last Updated:
 11/02/2012

Facility Owner: FREDUN HOJABRI
Facility Mailing Address: PO BOX 6004
Facility Mailing City: SAN RAMON

Facility Mailing State: CA Facility Mailing Zip: 94583-

UST Owner: CHEVRON USA INC

Handle Regulated Hazmat: Y
Own Or Operate UST: Y

Subject To APSA: Not reported

Generate Haz Waste: Y

Direction Distance

EDR ID Number Elevation Site Database(s) **EPA ID Number**

CHEVRON STATION #95664/1943 (Continued)

S104747343

Treat Haz Waste: Not reported Generate Medical Waste: Not reported

UST:

UST Name: UNDERGROUND TANK 112458 T001

Last Update: 2012-11-02 14:17:38

112458 Permit Number: SINGLE WALL Tank Type: Additional Id:

Capacity Gallons: 10000 **UST Contents:** Not reported

SEE FILE FOR CONTENTS Other Content Info:

Reg Status: **REMOVED**

Remove Close Date: 1986-11-08 00:00:00 Year Installed: 1967-01-01 00:00:00 Pipe Type: Not reported Delivery System: Not reported

Monitor Code:

UST Monitor Method: NO MONITORING ALTERNATIVE SELECTED. VERIFY AND ENTER MONITORING

ALTERNATIVE DURING INSPECTION.

UST Name: UNDERGROUND TANK 112458 T002

Last Update: 2012-11-02 14:17:38

Permit Number: 112458 Tank Type: SINGLE WALL

Additional Id: Capacity Gallons: 10000 **UST Contents:** Not reported

SEE FILE FOR CONTENTS Other Content Info:

Reg Status: **REMOVED**

1986-11-08 00:00:00 Remove Close Date: Year Installed: 1967-01-01 00:00:00 Pipe Type: Not reported

Monitor Code: 90

Delivery System:

UST Monitor Method: NO MONITORING ALTERNATIVE SELECTED. VERIFY AND ENTER MONITORING

ALTERNATIVE DURING INSPECTION.

UST Name: UNDERGROUND TANK 112458 T003

Not reported

Last Update: 2012-11-02 14:17:38

Permit Number: 112458 Tank Type: SINGLE WALL

Additional Id: Capacity Gallons: 5000 **UST Contents:** Not reported

SEE FILE FOR CONTENTS Other Content Info:

REMOVED Reg Status:

Remove Close Date: 1986-11-08 00:00:00 Year Installed: 1967-01-01 00:00:00 Pipe Type: Not reported Delivery System: Not reported

Monitor Code:

NO MONITORING ALTERNATIVE SELECTED. VERIFY AND ENTER MONITORING **UST Monitor Method:**

ALTERNATIVE DURING INSPECTION.

UNDERGROUND TANK 112458 T004 UST Name:

Last Update: 2012-11-02 14:17:38

Permit Number: 112458

Direction Distance

Elevation Site Database(s) EPA ID Number

CHEVRON STATION #95664/1943 (Continued)

S104747343

EDR ID Number

Tank Type: SINGLE WALL

Additional Id: 4
Capacity Gallons: 1000
UST Contents: Not reported

Other Content Info: SEE FILE FOR CONTENTS

Reg Status: REMOVED

 Remove Close Date:
 1986-11-08 00:00:00

 Year Installed:
 1967-01-01 00:00:00

 Pipe Type:
 Not reported

 Delivery System:
 Not reported

Monitor Code: 90

UST Monitor Method: NO MONITORING ALTERNATIVE SELECTED. VERIFY AND ENTER MONITORING

ALTERNATIVE DURING INSPECTION.

UST Name: UNDERGROUND TANK 201007 T005

Last Update: 2012-11-02 14:17:38

Permit Number: 112458
Tank Type: DOUBLE WALL
Additional Id: RT0851 T3
Capacity Gallons: 10000

UST Contents: REGULAR UNLEADED Other Content Info: REGULAR UNLEADED

Reg Status: ACTIVE
Remove Close Date: Not reported
Year Installed: 1985-10-16 00:00:00
Pipe Type: SINGLE WALL
Delivery System: PRESSURE

Monitor Code: 18

UST Monitor Method: DW TNK SW PRESSURE PIPE W/ SHUTOFF LLD: INTERSTITIAL, PIPE TEST

ANNUALLY 0.1 GAL/HR OR MONTHLY 0.2 GAL/HR.

UST Name: UNDERGROUND TANK 201007 T004

Last Update: 2012-11-02 14:17:38

Permit Number: 112458
Tank Type: DOUBLE WALL
Additional Id: RT0851 T2
Capacity Gallons: 10000

UST Contents: MIDGRADE UNLEADED
Other Content Info: MIDGRADE UNLEADED

Reg Status:ACTIVERemove Close Date:Not reportedYear Installed:1985-10-16 00:00:00Pipe Type:SINGLE WALLDelivery System:PRESSURE

Monitor Code: 18

UST Monitor Method: DW TNK SW PRESSURE PIPE W/ SHUTOFF LLD: INTERSTITIAL, PIPE TEST

ANNUALLY 0.1 GAL/HR OR MONTHLY 0.2 GAL/HR.

UST Name: UNDERGROUND TANK 201007 T003

Last Update: 2012-11-02 14:17:38

Permit Number: 112458
Tank Type: DOUBLE WALL
Additional Id: RT0851 T1
Capacity Gallons: 10000

UST Contents: PREMIUM UNLEADED
Other Content Info: PREMIUM UNLEADED

Reg Status: ACTIVE

Direction Distance

Elevation Site Database(s) EPA ID Number

CHEVRON STATION #95664/1943 (Continued)

S104747343

EDR ID Number

Remove Close Date: Not reported
Year Installed: 1985-10-16 00:00:00
Pipe Type: SINGLE WALL
Delivery System: PRESSURE

Monitor Code: 18

UST Monitor Method: DW TNK SW PRESSURE PIPE W/ SHUTOFF LLD: INTERSTITIAL, PIPE TEST

ANNUALLY 0.1 GAL/HR OR MONTHLY 0.2 GAL/HR.

UST Name: UNDERGROUND TANK 112458 T008

Last Update: 2012-11-02 14:17:38

Permit Number: 112458
Tank Type: DOUBLE WALL
Additional Id: RT0851 T4/AT4809

Capacity Gallons: 1000
UST Contents: Not reported
Other Content Info: WASTE OIL
Reg Status: REMOVED

 Remove Close Date:
 2002-12-27 00:00:00

 Year Installed:
 1985-10-16 00:00:00

 Pipe Type:
 Not reported

 Delivery System:
 GRAVITY

Monitor Code: 21

UST Monitor Method: DW TANK DW SUCTION AND/ OR GRAVITY PIPING WITH INTERSTITIAL

MONITORS: INTERSTITIAL.

Name: CHEVRON STATION #95664/1943

Address: 540 LA COSTA AVE City, State, Zip: ENCINITAS, CA 92024

Permit Number: Not reported Business Type: Not reported EPA Id Number: CAR000119198 APN: Not reported Last HMMD Inspection: Not reported Facility Telephone: 760-479-0826 Permit Status: Permit Renewed Permit Expiration: Not reported Date Last Updated: 06/02/2021 Facility Owner: Not reported

Facility Mailing Address: P.O. BOX 6004, ATTN: PERMIT DESK, SAN RAMON, CA 94583

Facility Mailing City:

Facility Mailing State:

Facility Mailing Zip:

Not reported

Not reported

Not reported

UST Owner: Y

Handle Regulated Hazmat: Not reported Own Or Operate UST: Not reported Subject To APSA: Not reported

Generate Haz Waste: Y
Treat Haz Waste: N

Occasional Madical Mada

Generate Medical Waste: Not reported

Inspection Violation:

Record ID: DEH2002-HUPFP-201007

Permit Status: Permit Renewed

Active Permit: Y

Facility Id Number: 37-000-201007

Program Element: Underground Storage Tank

Inspection Type: Routine

MAP FINDINGS Map ID Direction

Distance

Elevation Site Database(s) **EPA ID Number**

CHEVRON STATION #95664/1943 (Continued)

S104747343

EDR ID Number

Inspection Number: 4112118 2013-05-09 Return To Compliance Date: Nov: No Violation Classification: Not reported Underground Storage Tank Id: 214659 Container/Tank Id: Not reported 2021-06-02 Last Update: Inspection Date: 2013-03-13

Violation Code: 2030033 Failure to maintain on site an approved monitoring plan. 23

CCR 16 2632, 2634, 2711, 2712(i)

DEH2002-HUPFP-201007 Record ID:

Permit Status: Permit Renewed

Active Permit:

Facility Id Number: 37-000-201007

Program Element: Underground Storage Tank

Inspection Type: Routine Inspection Number: 6244738 Return To Compliance Date: 2020-03-30

Nov: No

Violation Classification: Not reported Underground Storage Tank Id: 21469 Container/Tank Id: Not reported Last Update: 2021-06-02 Inspection Date: 2019-09-11

Violation Code: 2060020 (TCR 9a) Failure to meet one or more of the following

requirements: Install or maintain a liquid-tight spill container. Have a minimum capacity of 5 gallons. Have a functional drain valve or other method for the removal of liquid from the spill container. Be resistant to galvanic corrosion. Perform a tightness test at installation, every 12 months thereafter, or within 30 days after a repair to the spill container, tested using applicable manufacturer quidelines, industry codes, engineering standards, or a method approved by a professional engineer. Tested by a certified UST service

technician. Maintain records of spill containment testing for 36 months. 23 CCR 2635(b), 2637.1(a-c), 2665(a-b), 2712(b)(1)(F); HSC

25284.2

DEH2002-HUPFP-201007 Record ID:

Permit Status: Permit Renewed

Active Permit:

37-000-201007 Facility Id Number:

Program Element: Underground Storage Tank

Inspection Type: Routine Inspection Number: 5499121 Return To Compliance Date: 2016-10-28 Nov: No

Violation Classification: Not reported Underground Storage Tank Id: 21471 Container/Tank Id: Not reported Last Update: 2021-06-02 Inspection Date: 2016-09-28

Violation Code: 2030025 (RD) Failure of the pressurized piping to meet one or more of

> the following requirements: monitored at least hourly with the capability of detecting a release of 3.0 gallons per hour, and will restrict the flow or product through the piping or trigger an alarm

when a release occurs. 23 CCR 2636(f)(2)

Direction Distance

Elevation Site Database(s) EPA ID Number

CHEVRON STATION #95664/1943 (Continued)

S104747343

EDR ID Number

Record ID: DEH2002-HUPFP-201007

Permit Status: Permit Renewed

Active Permit: Y

Facility Id Number: 37-000-201007

Program Element: Underground Storage Tank

Inspection Type: Routine
Inspection Number: 5727689
Return To Compliance Date: 2017-09-25
Nov: No

Violation Classification:
Underground Storage Tank Id:
Container/Tank Id:
Last Update:
Unspection Date:
Not reported
2021-06-02
2017-09-25

Violation Code: 2060020 (RP) Failure to comply with one or more of the following:

Failure to install or maintain a liquid-tight spill bucket, have a minimum capacity of 5 gallons, have a functional drain valve or other

method for the removal of liquid from the spill bucket/spill

container, and/or be resistant to galvanic corrosion. 23 CCR 2635(b),

2665

Record ID: DEH2002-HUPFP-201007

Permit Status: Permit Renewed Active Permit: Y

Facility Id Number: 37-000-201007
Program Element: Underground Storage Tank

Inspection Type: Routine
Inspection Number: 5727689
Return To Compliance Date: 2017-09-26

Return To Compliance Date: 201 Nov: No

Violation Classification:

Underground Storage Tank Id:

Container/Tank Id:

Last Update:

Inspection Date:

Not reported

88166

Not reported

2021-06-02

2017-09-25

Violation Code: 2060023 Failure of a UST system installed on or after July 1, 2004 to

be designed and constructed with a monitoring system capable of detecting the entry of the liquid or vapor-phase of the hazardous substance stored in the primary containment into the secondary containment and capable of detecting water intrusion into the

secondary containment. HSC 25290.1(d)

Record ID: DEH2002-HUPFP-201007

Permit Status: Permit Renewed

Active Permit: Y

Facility Id Number: 37-000-201007

Program Element: Underground Storage Tank

Inspection Type:
Inspection Number:
S984868
Return To Compliance Date:
Nov:
No
Violation Classification:
Underground Storage Tank Id:
Container/Tank Id:
Routine
5984868
2018-09-21
No
Class II
21469
Not reported

Container/Tank Id: Not reported 2021-06-02 Inspection Date: 2018-09-21

Violation Code: 2060020 (RP) Failure to comply with one or more of the following:

Direction Distance Elevation

ion Site Database(s) EPA ID Number

CHEVRON STATION #95664/1943 (Continued)

S104747343

EDR ID Number

Failure to install or maintain a liquid-tight spill bucket, have a minimum capacity of 5 gallons, have a functional drain valve or other

method for the removal of liquid from the spill bucket/spill

container, and/or be resistant to galvanic corrosion. 23 CCR 2635(b),

2665

Record ID: DEH2002-HUPFP-201007

Permit Status: Permit Renewed

Active Permit: Y

Facility Id Number: 37-000-201007

Program Element: Underground Storage Tank

Inspection Type: Routine
Inspection Number: 5984868
Return To Compliance Date: 2018-09-21
Nov: No

Violation Classification:
Underground Storage Tank Id:
Container/Tank Id:
Last Update:
Unspection Date:
Not reported
2021-06-02
2018-09-21

Violation Code: 2030025 (RD) Failure of the line leak detector (LLD) monitoring

pressurized piping to meet one or more of the following requirements: Monitored at least hourly. with the capability of detecting a release of 3.0 gallons per hour leak at 10 p.s.i.g. and restrict or shut off the flow of product through the piping when a leak is detected. 23 CCR

2636(f)(2)

Record ID: DEH2002-HUPFP-201007

Permit Status: Permit Renewed

Active Permit: Y

Facility Id Number: 37-000-201007

Program Element: Underground Storage Tank

Inspection Type: Routine
Inspection Number: 5157313
Return To Compliance Date: 2015-11-19
Nov: No

Violation Classification:
Underground Storage Tank Id:
Container/Tank Id:
Last Update:
Unspection Date:
Not reported
2021-06-02
2015-09-28

Violation Code: 2030001 (RD) Failure to maintain leak detection alarm logs and/or maintain records of appropriate follow-up actions. 23 CCR 2632, 2634

Record ID: DEH2002-HUPFP-201007

Permit Status: Permit Renewed

Active Permit:

Facility Id Number: 37-000-201007

Program Element: Underground Storage Tank

Inspection Type: Routine
Inspection Number: 4112118
Return To Compliance Date: 2013-05-09
Nov: Not reported
Violation Classification: Not reported

Underground Storage Tank Id: 0

Container/Tank Id: Not reported Last Update: 2021-06-02

MAP FINDINGS Map ID

Direction Distance

Elevation Site Database(s) **EPA ID Number**

CHEVRON STATION #95664/1943 (Continued)

S104747343

EDR ID Number

Inspection Date: 2013-03-13

Violation Code: 2030013 Failure to comply with one or more of the designated operator

monthly inspection requirements: failed to inspect the monthly alarm history report; attach a copy of the alarm history; failed to inspect for the presence of liquid or debris in the spill container/spill bucket and under dispenser containment; failed to inspect the under dispenser containment to ensure that monitoring equipment is placed in

the proper position; failure to inspect for liquid or debris in the containment sump where an alarm occurred or for which there is no record of a service visit; or failure to check that all testing and maintenance has been completed and documented. 23 CCR 16 2715

Record ID: DEH2002-HUPFP-201007

Permit Status: Permit Renewed

Active Permit:

Facility Id Number: 37-000-201007

Program Element: Underground Storage Tank

Inspection Type: Routine Inspection Number: 5157313 Return To Compliance Date: 2015-10-02 Nov: No

Violation Classification: Not reported Underground Storage Tank Id: 21470 Container/Tank Id: Not reported Last Update: 2021-06-02 2015-09-28 Inspection Date:

Violation Code: 2060020 (RP) Failure to comply with one or more of the following:

failure to install a spill bucket, have a functional drain valve or other method for the removal of liquid from the spill bucket/spill container, and/or be resistant to galvanic corrosion. 23 CCR 2635(b),

2665

Record ID: DEH2002-HUPFP-201007

Permit Status: Permit Renewed

Active Permit:

Facility Id Number: 37-000-201007

Program Element: Underground Storage Tank

Inspection Type: Routine Inspection Number: 4811849 Return To Compliance Date: 2013-10-02 Nov: Nο

Violation Classification: Not reported

Underground Storage Tank Id: 87

Not reported Container/Tank Id: 2021-06-02 Last Update: Inspection Date: 2013-10-02

Violation Code: 2060020 Failure to comply with one or more of the following: failure

to install a spill bucket, have a functional drain valve or other method for the removal of liquid from the spill bucket/spill container, and/or be resistant to galvanic corrosion.

Record ID: DEH2002-HUPFP-201007

Permit Status: Permit Renewed

Active Permit:

Facility Id Number: 37-000-201007

Program Element: Underground Storage Tank

Inspection Type: Routine

Direction Distance

Elevation Site Database(s) EPA ID Number

CHEVRON STATION #95664/1943 (Continued)

S104747343

EDR ID Number

Inspection Number: 5121186
Return To Compliance Date: 2014-10-02

Nov: No

Violation Classification: Not reported

Underground Storage Tank Id: 87

Container/Tank Id: Not reported Last Update: 2021-06-02 Inspection Date: 2014-10-02

Violation Code: 2060020 Failure to comply with one or more of the following: failure

to install a spill bucket, have a functional drain valve or other method for the removal of liquid from the spill bucket/spill container, and/or be resistant to galvanic corrosion.

UST DTL:

Record ID: DEH2002-HUPFP-201007

Permit Status: Permit Renewed

Active Permit:

Facility Id Number: 37-000-201007
Facility Type (Ust Facility): Motor Vehicle Fueling

Tank Owner Name: CHEVRON STATION# 95664/1943

Tankid: 21469
Tank Status: Active
Date Ust Permanently Closed: Not reported
Tank Use: 1a
Piping System Type: Pressure
Last Updated: 2021-06-02
Tank Capacityin Gallons: 10000

Tank Contents: Regular Unleaded Type Of Tank: Double Wall

Record ID: DEH2002-HUPFP-201007

Permit Status: Permit Renewed Active Permit: Y

Facility Id Number: 37-000-201007 Facility Type (Ust Facility): Motor Vehicle Fueling

Tank Owner Name: CHEVRON STATION# 95664/1943
Tankid: 21470

Tank Status: Active
Date Ust Permanently Closed: Not reported
Tank Use: 1a
Piping System Type: Pressure

Last Updated: 2021-06-02 Tank Capacityin Gallons: 10000

Tank Contents: Regular Unleaded Type Of Tank: Double Wall

Record ID: DEH2002-HUPFP-201007

Permit Status: Permit Renewed

Active Permit: Y

Facility Id Number: 37-000-201007
Facility Type (Ust Facility): Motor Vehicle Fueling

Tank Owner Name: CHEVRON STATION# 95664/1943

Tankid: 21471
Tank Status: Active
Date Ust Permanently Closed: Not reported
Tank Use: 1a

Tank Use: 1a
Piping System Type: Pressure

MAP FINDINGS Map ID

Direction Distance

Elevation Site Database(s) **EPA ID Number**

CHEVRON STATION #95664/1943 (Continued)

S104747343

EDR ID Number

Last Updated: 2021-06-02 Tank Capacityin Gallons: 10000

Tank Contents: Premium Unleaded Type Of Tank: Double Wall

DEH2002-HUPFP-201007 Record ID:

Permit Renewed Permit Status:

Active Permit:

Facility Id Number: 37-000-201007 Facility Type (Ust Facility): Motor Vehicle Fueling

CHEVRON STATION# 95664/1943 Tank Owner Name: Tankid:

86186

Tank Status: Active Date Ust Permanently Closed: Not reported Tank Use: 1a Piping System Type: Pressure Last Updated: 2021-06-02 Tank Capacityin Gallons: 8000 Tank Contents: Diesel Type Of Tank: Double Wall

Record ID: DEH2002-HUPFP-201007

Permit Status: Permit Renewed

Active Permit:

Facility Id Number: 37-000-201007 Facility Type (Ust Facility): Motor Vehicle Fueling

Tank Owner Name: CHEVRON STATION# 95664/1943

Tankid: 88166 Tank Status: Active Date Ust Permanently Closed: Not reported Tank Use: 99 Piping System Type: Gravity

Last Updated: 2021-06-02 Tank Capacityin Gallons: 1500

Other Non-Petroleum Tank Contents:

Double Wall Type Of Tank:

Waste and Materials:

DEH2002-HUPFP-201007 Record ID:

Permit Status: Permit Renewed

Active Permit:

Child Record Id: DEH2017-HCHEM-0144885

Trade Secret: Hazardous Material Type: Mixture Last Updated: 2018-05-09

Chemical Name: PREMIUM UNLEADED

Common Name: UNDERGROUND TANK 112458 T007 - SUPREME UNLEADED

Case Number: 86290-81-5

DEH2002-HUPFP-201007 Record ID:

Permit Status: Permit Renewed

Active Permit:

DEH2017-HCHEM-0144886 Child Record Id:

Trade Secret: Ν Hazardous Material Type: Mixture Last Updated: 2018-05-09 Chemical Name: **DIESEL FUEL**

Direction Distance

Elevation Site Database(s) EPA ID Number

CHEVRON STATION #95664/1943 (Continued)

S104747343

EDR ID Number

Common Name: DIESEL UNDERGROUND TANK 201007 T001

Case Number: 68476-34-6

Record ID: DEH2002-HUPFP-201007

Permit Status: Permit Renewed

Active Permit: Y

Child Record Id: DEH2017-HWAST-0123530

Trade Secret: N

Hazardous Material Type: Not reported Last Updated: 2018-05-09

Chemical Name: WASTE 223 UNSPEC OIL CONTAINING WASTE Common Name: STORMWATER TANK / WASTE WATER

Case Number: Not reported

Record ID: DEH2002-HUPFP-201007

Permit Status: Permit Renewed

Active Permit: Y

Child Record Id: DEH2017-HWAST-0123531

Trade Secret: N

Hazardous Material Type: Not reported Last Updated: 2018-05-09

Chemical Name: Spill Bucket/Sump Water - Waste Gasoline/Water Common Name: Spill Bucket/Sump Water - Waste Gasoline/Water

Case Number: Not reported

Record ID: DEH2002-HUPFP-201007

Permit Status: Permit Renewed

Active Permit: Y

Child Record Id: DEH2017-HWAST-0123532

Trade Secret: N

Hazardous Material Type: Not reported Last Updated: 2018-05-09

Chemical Name: Absorbent Spill Pads - Waste Polypropylene Absorbent Spill Pads
Common Name: Absorbent Spill Pads - Waste Polypropylene Absorbent Spill Pads

Case Number: Not reported

Record ID: DEH2002-HUPFP-201007

Permit Status: Permit Renewed

Active Permit: Y

Child Record Id: DEH2019-HCHEM-0230466

Trade Secret: N
Hazardous Material Type: Mixture
Last Updated: 2020-04-14

Chemical Name: Supreme Unleaded Gasoline (91 Octane) - Petroleum Hydrocarbons
Common Name: Supreme Unleaded Gasoline (91 Octane) - Petroleum Hydrocarbons

Case Number: 86290-81-5

Record ID: DEH2002-HUPFP-201007

Permit Status: Permit Renewed

Active Permit:

Child Record Id: DEH2019-HCHEM-0230467

Trade Secret: N
Hazardous Material Type: Mixture
Last Updated: 2020-04-14

Chemical Name: Diesel Fuel - Middle Distillates
Common Name: Diesel Fuel - Middle Distillates

Case Number: 68476-34-6

Direction Distance

Elevation Site Database(s) EPA ID Number

CHEVRON STATION #95664/1943 (Continued)

S104747343

EDR ID Number

Record ID: DEH2002-HUPFP-201007

Permit Status: Permit Renewed

Active Permit:

Child Record Id: DEH2019-HWAST-0200548

Trade Secret: N

Hazardous Material Type: Not reported Last Updated: 2020-04-14

Chemical Name: Spill Bucket/Sump Water - Waste Gasoline/Water Common Name: Spill Bucket/Sump Water - Waste Gasoline/Water

Case Number: Not reported

Record ID: DEH2002-HUPFP-201007

Permit Status: Permit Renewed

Active Permit: Y

Child Record Id: DEH2019-HWAST-0200549

Trade Secret:

Hazardous Material Type: Not reported Last Updated: 2020-04-14

Chemical Name: Absorbent Spill Pads - Waste Polypropylene Absorbent Spill Pads
Common Name: Absorbent Spill Pads - Waste Polypropylene Absorbent Spill Pads

Case Number: Not reported

Record ID: DEH2002-HUPFP-201007

Permit Status: Permit Renewed

Active Permit:

Child Record Id: DEH2021-HCHEM-0298074

Trade Secret: N
Hazardous Material Type: Mixture
Last Updated: 2021-05-06

Chemical Name: Unleaded Gasoline - Petroleum Hydrocarbons
Common Name: Unleaded Gasoline - Petroleum Hydrocarbons

Case Number: 86290-81-5

Record ID: DEH2002-HUPFP-201007

Permit Status: Permit Renewed

Active Permit: Y

Child Record Id: DEH2021-HCHEM-0298075

Trade Secret: N
Hazardous Material Type: Mixture
Last Updated: 2021-05-06

Chemical Name: Diesel Fuel - Middle Distillates
Common Name: Diesel Fuel - Middle Distillates

Case Number: 68476-34-6

Record ID: DEH2002-HUPFP-201007

Permit Status: Permit Renewed

Active Permit: Y

Child Record Id: DEH2021-HWAST-0265968

Trade Secret: N

Hazardous Material Type: Not reported Last Updated: 2021-05-06

Chemical Name: Spill Bucket/Sump Water - Waste Gasoline/Water Common Name: Spill Bucket/Sump Water - Waste Gasoline/Water

Case Number: Not reported

Record ID: DEH2002-HUPFP-201007

Permit Status: Permit Renewed

Direction Distance

Elevation Site Database(s) EPA ID Number

CHEVRON STATION #95664/1943 (Continued)

S104747343

EDR ID Number

Active Permit:

Child Record Id: DEH2021-HWAST-0265969

Trade Secret:

Hazardous Material Type: Not reported Last Updated: 2021-05-06

Chemical Name: Absorbent Spill Pads - Waste Polypropylene Absorbent Spill Pads
Common Name: Absorbent Spill Pads - Waste Polypropylene Absorbent Spill Pads

Case Number: Not reported

Record ID: DEH2002-HUPFP-201007

Permit Status: Permit Renewed

Active Permit: Y

Child Record Id: DEH2021-HWAST-0265970

Trade Secret: N

Hazardous Material Type: Not reported Last Updated: 2021-05-06

Chemical Name: Used Filters, Hoses and Nozzles - Waste Metal Solids
Common Name: Used Filters, Hoses and Nozzles - Waste Metal Solids

Case Number: Not reported

Record ID: DEH2002-HUPFP-201007

Permit Status: Permit Renewed

Active Permit:

Child Record Id: DEH2017-HCHEM-0144884

Trade Secret: N
Hazardous Material Type: Mixture
Last Updated: 2018-05-09

Chemical Name: 87 REGULAR UNLEADED

Common Name: UNDERGROUND TANK 112458 T004 REGULAR UNLEADED

Case Number: 86290-81-5

Record ID: DEH2002-HUPFP-201007

Permit Status: Permit Renewed

Active Permit: Y

Child Record Id: DEH2021-HCHEM-0290320

Trade Secret: N
Hazardous Material Type: Mixture
Last Updated: 2021-03-11

Chemical Name: Unleaded Gasoline - Petroleum Hydrocarbons
Common Name: Unleaded Gasoline - Petroleum Hydrocarbons

Case Number: 86290-81-5

Record ID: DEH2002-HUPFP-201007

Permit Status: Permit Renewed

Active Permit: Y

Child Record Id: DEH2021-HCHEM-0290321

Trade Secret: N
Hazardous Material Type: Mixture
Last Updated: 2021-03-11

Chemical Name: Diesel Fuel - Middle Distillates
Common Name: Diesel Fuel - Middle Distillates

Case Number: 68476-34-6

Record ID: DEH2002-HUPFP-201007

Permit Status: Permit Renewed

Active Permit: Y

Child Record Id: DEH2021-HWAST-0259214

MAP FINDINGS Map ID

Direction Distance

EDR ID Number Elevation Site Database(s) **EPA ID Number**

CHEVRON STATION #95664/1943 (Continued)

S104747343

Trade Secret: Ν

Hazardous Material Type: Not reported Last Updated: 2021-03-11

Chemical Name: Spill Bucket/Sump Water - Waste Gasoline/Water Common Name: Spill Bucket/Sump Water - Waste Gasoline/Water

Case Number: Not reported

DEH2002-HUPFP-201007 Record ID:

Permit Status: Permit Renewed

Active Permit:

DEH2021-HWAST-0259215 Child Record Id:

Trade Secret:

Hazardous Material Type: Not reported Last Updated: 2021-03-11

Chemical Name: Absorbent Spill Pads - Waste Polypropylene Absorbent Spill Pads Common Name: Absorbent Spill Pads - Waste Polypropylene Absorbent Spill Pads

Case Number: Not reported

DEH2002-HUPFP-201007 Record ID:

Permit Renewed Permit Status:

Active Permit:

Child Record Id: DEH2021-HWAST-0259216

Trade Secret: Ν

Hazardous Material Type: Not reported 2021-03-11 Last Updated:

Chemical Name: Used Filters, Hoses and Nozzles - Waste Metal Solids Common Name: Used Filters, Hoses and Nozzles - Waste Metal Solids

Case Number: Not reported

DEH2002-HUPFP-201007 Record ID:

Permit Status: Permit Renewed

Active Permit:

Child Record Id: DEH2017-HWAST-0123533

Trade Secret:

Hazardous Material Type: Not reported 2018-05-09 Last Updated:

Used Filters, Hoses and Nozzles - Waste Metal Solids Chemical Name: Common Name: Used Filters, Hoses and Nozzles - Waste Metal Solids

Case Number: Not reported

Record ID: DEH2002-HUPFP-201007

Permit Status: Permit Renewed

Active Permit:

DEH2018-HCHEM-0185741 Child Record Id:

Trade Secret: Ν Hazardous Material Type: Mixture Last Updated: 2019-03-19

Chemical Name: Diesel Fuel - Middle Distillates Common Name: Diesel Fuel - Middle Distillates

Case Number: 68476-34-6

Record ID: DEH2002-HUPFP-201007

Permit Status: Permit Renewed

Active Permit:

Child Record Id: DEH2018-HCHEM-0185740

Trade Secret: Hazardous Material Type: Mixture

Direction Distance

EDR ID Number Elevation **EPA ID Number** Site Database(s)

CHEVRON STATION #95664/1943 (Continued)

S104747343

Last Updated: 2019-03-19

Chemical Name: Supreme Unleaded Gasoline (91 Octane) - Petroleum Hydrocarbons Supreme Unleaded Gasoline (91 Octane) - Petroleum Hydrocarbons Common Name:

86290-81-5 Case Number:

DEH2002-HUPFP-201007 Record ID:

Permit Status: Permit Renewed

Active Permit:

DEH2018-HWAST-0160479 Child Record Id:

Trade Secret:

Hazardous Material Type: Not reported Last Updated: 2019-03-19

Chemical Name: Absorbent Spill Pads - Waste Polypropylene Absorbent Spill Pads Common Name: Absorbent Spill Pads - Waste Polypropylene Absorbent Spill Pads

Case Number: Not reported

Record ID: DEH2002-HUPFP-201007

Permit Status: Permit Renewed

Active Permit:

DEH2020-HCHEM-0265727 Child Record Id:

Trade Secret: Ν Hazardous Material Type: Mixture Last Updated: 2020-09-30

Chemical Name: Regular Unleaded Gasoline (87 Octane) - Petroleum Hydrocarbons Common Name: Regular Unleaded Gasoline (87 Octane) - Petroleum Hydrocarbons

Case Number: 86290-81-5

Record ID: DEH2002-HUPFP-201007

Permit Status: Permit Renewed

Active Permit:

DEH2020-HCHEM-0265728 Child Record Id:

Trade Secret: Ν Hazardous Material Type: Mixture Last Updated:

Supreme Unleaded Gasoline (91 Octane) - Petroleum Hydrocarbons Chemical Name: Common Name: Supreme Unleaded Gasoline (91 Octane) - Petroleum Hydrocarbons

86290-81-5 Case Number:

DEH2002-HUPFP-201007 Record ID:

Permit Status: Permit Renewed

Active Permit:

DEH2018-HCHEM-0185739 Child Record Id:

Trade Secret: Hazardous Material Type: Mixture Last Updated: 2019-03-19

Chemical Name: Regular Unleaded Gasoline (87 Octane) - Petroleum Hydrocarbons Common Name: Regular Unleaded Gasoline (87 Octane) - Petroleum Hydrocarbons

Case Number: 86290-81-5

Record ID: DEH2002-HUPFP-201007

Permit Status: Permit Renewed

Active Permit:

DEH2018-HWAST-0160478 Child Record Id:

Trade Secret:

Hazardous Material Type: Not reported Last Updated: 2019-03-19

Chemical Name: Spill Bucket/Sump Water - Waste Gasoline/Water

Direction Distance

Elevation Site Database(s) EPA ID Number

CHEVRON STATION #95664/1943 (Continued)

S104747343

EDR ID Number

Common Name: Spill Bucket/Sump Water - Waste Gasoline/Water

Case Number: Not reported

Record ID: DEH2002-HUPFP-201007

Permit Status: Permit Renewed

Active Permit: Y

Child Record Id: DEH2019-HCHEM-0230465

Trade Secret: N
Hazardous Material Type: Mixture
Last Updated: 2020-04-14

Chemical Name: Regular Unleaded Gasoline (87 Octane) - Petroleum Hydrocarbons
Common Name: Regular Unleaded Gasoline (87 Octane) - Petroleum Hydrocarbons

Case Number: 86290-81-5

Record ID: DEH2002-HUPFP-201007

Permit Status: Permit Renewed

Active Permit: Y

Child Record Id: DEH2018-HWAST-0160480

Trade Secret: N

Hazardous Material Type: Not reported Last Updated: 2019-03-19

Chemical Name: Used Filters, Hoses and Nozzles - Waste Metal Solids
Common Name: Used Filters, Hoses and Nozzles - Waste Metal Solids

Case Number: Not reported

Record ID: DEH2002-HUPFP-201007

Permit Status: Permit Renewed

Active Permit:

Child Record Id: DEH2016-HCHEM-0103678

Trade Secret: N
Hazardous Material Type: Mixture
Last Updated: 2017-02-14

Chemical Name: PREMIUM UNLEADED

Common Name: UNDERGROUND TANK 112458 T007 - SUPREME UNLEADED

Case Number: 86290-81-5

Record ID: DEH2002-HUPFP-201007

Permit Status: Permit Renewed

Active Permit: Y

Child Record Id: DEH2016-HWAST-0085599

Trade Secret: N

Hazardous Material Type: Not reported Last Updated: 2017-02-14

Chemical Name: WASTE 223 UNSPEC OIL CONTAINING WASTE Common Name: STORMWATER TANK / WASTE WATER

Case Number: Not reported

Record ID: DEH2002-HUPFP-201007

Permit Status: Permit Renewed

Active Permit: Y

Child Record Id: DEH2016-HWAST-0085600

Trade Secret: N

Hazardous Material Type: Not reported Last Updated: 2017-02-14

Chemical Name: Spill Bucket/Sump Water - Waste Gasoline/Water Common Name: Spill Bucket/Sump Water - Waste Gasoline/Water

Case Number: Not reported

Direction Distance

Elevation Site Database(s) EPA ID Number

CHEVRON STATION #95664/1943 (Continued)

S104747343

EDR ID Number

Record ID: DEH2002-HUPFP-201007

Permit Status: Permit Renewed

Active Permit:

Child Record Id: DEH2016-HWAST-0085601

Trade Secret:

Hazardous Material Type: Not reported Last Updated: 2017-02-14

Chemical Name: Absorbent Spill Pads - Waste Polypropylene Absorbent Spill Pads
Common Name: Absorbent Spill Pads - Waste Polypropylene Absorbent Spill Pads

Case Number: Not reported

Record ID: DEH2002-HUPFP-201007

Permit Status: Permit Renewed

Active Permit: Y

Child Record Id: DEH2016-HWAST-0085602

Trade Secret: N

Hazardous Material Type: Not reported Last Updated: 2017-02-14

Chemical Name: Used Filters, Hoses and Nozzles - Waste Metal Solids
Common Name: Used Filters, Hoses and Nozzles - Waste Metal Solids

Case Number: Not reported

Record ID: DEH2002-HUPFP-201007

Permit Status: Permit Renewed

Active Permit:

Child Record Id: DEH2021-HWAST-0268428

Trade Secret: N

Hazardous Material Type: Not reported Last Updated: 2021-06-02

Chemical Name: Spill Bucket/Sump Water - Waste Gasoline/Water Common Name: Spill Bucket/Sump Water - Waste Gasoline/Water

Case Number: Not reported

Record ID: DEH2002-HUPFP-201007

Permit Status: Permit Renewed

Active Permit: Y

Child Record Id: DEH2021-HCHEM-0300719

Trade Secret: N
Hazardous Material Type: Mixture
Last Updated: 2021-06-02

Chemical Name: Unleaded Gasoline - Petroleum Hydrocarbons
Common Name: Unleaded Gasoline - Petroleum Hydrocarbons

Case Number: 86290-81-5

Record ID: DEH2002-HUPFP-201007

Permit Status: Permit Renewed

Active Permit:

Child Record Id: DEH2021-HCHEM-0300720

Trade Secret: N
Hazardous Material Type: Mixture
Last Updated: 2021-06-02

Chemical Name: Diesel Fuel - Middle Distillates
Common Name: Diesel Fuel - Middle Distillates

Case Number: 68476-34-6

Record ID: DEH2002-HUPFP-201007

Permit Status: Permit Renewed

Direction Distance

Elevation Site Database(s) EPA ID Number

CHEVRON STATION #95664/1943 (Continued)

S104747343

EDR ID Number

Active Permit:

Child Record Id: DEH2021-HWAST-0268429

Trade Secret: N

Hazardous Material Type: Not reported Last Updated: 2021-06-02

Chemical Name: Absorbent Spill Pads - Waste Polypropylene Absorbent Spill Pads
Common Name: Absorbent Spill Pads - Waste Polypropylene Absorbent Spill Pads

Case Number: Not reported

Record ID: DEH2002-HUPFP-201007

Permit Status: Permit Renewed

Active Permit: Y

Child Record Id: DEH2021-HWAST-0268430

Trade Secret: N

Hazardous Material Type: Not reported Last Updated: 2021-06-02

Chemical Name: Used Filters, Hoses and Nozzles - Waste Metal Solids
Common Name: Used Filters, Hoses and Nozzles - Waste Metal Solids

Case Number: Not reported

Record ID: DEH2002-HUPFP-201007

Permit Status: Permit Renewed

Active Permit:

Child Record Id: DEH2019-HWAST-0200550

Trade Secret: N

Hazardous Material Type: Not reported Last Updated: 2020-04-14

Chemical Name: Used Filters, Hoses and Nozzles - Waste Metal Solids
Common Name: Used Filters, Hoses and Nozzles - Waste Metal Solids

Case Number: Not reported

Record ID: DEH2002-HUPFP-201007

Permit Status: Permit Renewed

Active Permit: Y

Child Record Id: DEH2020-HCHEM-0262142

Trade Secret: N Hazardous Material Type: Mixture Last Updated: 2020-05-01

Chemical Name: Regular Unleaded Gasoline (87 Octane) - Petroleum Hydrocarbons
Common Name: Regular Unleaded Gasoline (87 Octane) - Petroleum Hydrocarbons

Case Number: 86290-81-5

Record ID: DEH2002-HUPFP-201007

Permit Status: Permit Renewed

Active Permit: Y

Child Record Id: DEH2020-HCHEM-0262143

Trade Secret: N
Hazardous Material Type: Mixture
Last Updated: 2020-05-01

Chemical Name: Supreme Unleaded Gasoline (91 Octane) - Petroleum Hydrocarbons Common Name: Supreme Unleaded Gasoline (91 Octane) - Petroleum Hydrocarbons

Case Number: 86290-81-5

Record ID: DEH2002-HUPFP-201007

Permit Status: Permit Renewed

Active Permit: Y

Child Record Id: DEH2020-HCHEM-0262144

Direction Distance Elevation

evation Site Database(s) EPA ID Number

CHEVRON STATION #95664/1943 (Continued)

S104747343

EDR ID Number

Trade Secret: N
Hazardous Material Type: Mixture
Last Updated: 2020-05-01

Chemical Name: Diesel Fuel - Middle Distillates
Common Name: Diesel Fuel - Middle Distillates

Case Number: 68476-34-6

Record ID: DEH2002-HUPFP-201007

Permit Status: Permit Renewed

Active Permit: Y

Child Record Id: DEH2020-HWAST-0233078

Trade Secret: N

Hazardous Material Type: Not reported Last Updated: 2020-05-01

Chemical Name: Spill Bucket/Sump Water - Waste Gasoline/Water Common Name: Spill Bucket/Sump Water - Waste Gasoline/Water

Case Number: Not reported

Record ID: DEH2002-HUPFP-201007

Permit Status: Permit Renewed

Active Permit: Y

Child Record Id: DEH2020-HWAST-0233079

Trade Secret: N

Hazardous Material Type: Not reported Last Updated: 2020-05-01

Chemical Name: Absorbent Spill Pads - Waste Polypropylene Absorbent Spill Pads
Common Name: Absorbent Spill Pads - Waste Polypropylene Absorbent Spill Pads

Case Number: Not reported

Record ID: DEH2002-HUPFP-201007

Permit Status: Permit Renewed

Active Permit: Y

Child Record Id: DEH2020-HWAST-0233080

Trade Secret: N

Hazardous Material Type: Not reported Last Updated: 2020-05-01

Chemical Name: Used Filters, Hoses and Nozzles - Waste Metal Solids
Common Name: Used Filters, Hoses and Nozzles - Waste Metal Solids

Case Number: Not reported

Record ID: DEH2002-HUPFP-201007

Permit Status: Permit Renewed

Active Permit: Y

Child Record Id: DEH2020-HCHEM-0265729

Trade Secret: N
Hazardous Material Type: Mixture
Last Updated: 2020-09-30

Chemical Name: Diesel Fuel - Middle Distillates
Common Name: Diesel Fuel - Middle Distillates

Case Number: 68476-34-6

Record ID: DEH2002-HUPFP-201007

Permit Status: Permit Renewed

Active Permit: Y

Child Record Id: DEH2020-HWAST-0236164

Trade Secret: N

Hazardous Material Type: Not reported

Direction Distance

Elevation Site Database(s) EPA ID Number

CHEVRON STATION #95664/1943 (Continued)

S104747343

EDR ID Number

Last Updated: 2020-09-30

Chemical Name: Spill Bucket/Sump Water - Waste Gasoline/Water Common Name: Spill Bucket/Sump Water - Waste Gasoline/Water

Case Number: Not reported

Record ID: DEH2002-HUPFP-201007

Permit Status: Permit Renewed

Active Permit: Y

Child Record Id: DEH2020-HWAST-0236165

Trade Secret:

Hazardous Material Type: Not reported Last Updated: 2020-09-30

Chemical Name: Absorbent Spill Pads - Waste Polypropylene Absorbent Spill Pads
Common Name: Absorbent Spill Pads - Waste Polypropylene Absorbent Spill Pads

Case Number: Not reported

Record ID: DEH2002-HUPFP-201007

Permit Status: Permit Renewed

Active Permit: Y

Child Record Id: DEH2020-HWAST-0236166

Trade Secret: N

Hazardous Material Type: Not reported Last Updated: 2020-09-30

Chemical Name: Used Filters, Hoses and Nozzles - Waste Metal Solids
Common Name: Used Filters, Hoses and Nozzles - Waste Metal Solids

Case Number: Not reported

 Name:
 CHEVRON #95664

 Address:
 540 LA COSTA AV

 City, State, Zip:
 ENCINITAS, CA 92024

Permit Number: 201007 Business Type: 6HK28

 EPA Id Number:
 CAR000119198

 APN:
 216-030-51-00

 Last HMMD Inspection:
 03/02/2012

 Facility Telephone:
 760-479-0826

 Permit Status:
 OPEN

 Permit Expiration:
 04/30/2013

 Date Last Updated:
 11/02/2012

Facility Owner: CHEVRON PRODUCTS COMPANY

Facility Mailing Address: PO BOX 6004 Facility Mailing City: SAN RAMON

Facility Mailing State: CA Facility Mailing Zip: 94583

UST Owner: CHEVRON PRODUCTS COMPANY

Handle Regulated Hazmat: Y
Own Or Operate UST: Y

Subject To APSA: Not reported

Generate Haz Waste: Y

Treat Haz Waste: Not reported

Generate Medical Waste: Y

Inventory Active Permits (not SQG Medical):
Permit Number: 201007
Update Date: 11/02/2012
Case Number: 86290-81-5

Name: 87 REGULAR UNLEADED

Direction Distance

Elevation Site Database(s) EPA ID Number

CHEVRON STATION #95664/1943 (Continued)

S104747343

EDR ID Number

Other Information: UNDERGROUND TANK 112458 T004 REGULAR UNLEADED

Material Waste: Material Hazardous Categories 1: FIRE Hazardous Categories 2: ACUTE

 Permit Number:
 201007

 Update Date:
 11/02/2012

 Case Number:
 68476-34-6

 Name:
 DIESEL FUEL

Other Information: DIESEL UNDERGROUND TANK 201007 T001

Material Waste: Material Hazardous Categories 1: FIRE Hazardous Categories 2: ACUTE

 Permit Number:
 201007

 Update Date:
 11/02/2012

 Case Number:
 86290-81-5

Name: PREMIUM UNLEADED

Other Information: UNDERGROUND TANK 112458 T007 - SUPREME UNLEADED

Material Waste: Material Hazardous Categories 1: FIRE Hazardous Categories 2: ACUTE

 Permit Number:
 201007

 Update Date:
 11/02/2012

 Case Number:
 86290-81-5

Name: REGULAR UNLEADED

Other Information: UNDERGROUND TANK 112458 T005

Material Waste: Material Hazardous Categories 1: FIRE Hazardous Categories 2: Not reported

Permit Number: 201007 Update Date: 11/02/2012 Case Number: Not reported

Name: WASTE 134 AQUEOUS SOL'N W/LESS 10% ORG

Other Information: WATER & FUEL / SUMP WATER

Material Waste: Waste
Hazardous Categories 1: Not reported
Hazardous Categories 2: Not reported

Permit Number: 201007 Update Date: 11/02/2012 Case Number: Not reported

Name: WASTE 223 UNSPEC OIL CONTAINING WASTE

Other Information: STORMWATER TANK / WASTE WATER

Material Waste: Waste
Hazardous Categories 1: Not reported
Hazardous Categories 2: Not reported

Permit Number: 201007 Update Date: 11/02/2012 Case Number: Not reported

Name: WASTE 352 ORGANIC SOLIDS (OTHER)

Other Information: GAS FILTERS/HOSES/PADS

Material Waste: Waste
Hazardous Categories 1: Not reported

MAP FINDINGS Map ID

Direction Distance

EDR ID Number Elevation Site Database(s) **EPA ID Number**

CHEVRON STATION #95664/1943 (Continued)

S104747343

Hazardous Categories 2: Not reported

Violations Active Permits:

Permit Number: 201007 Update Date: 11/02/2012 03/16/2010 Inspection Date: Violation Code: 6HV3254

UST SYSTEM W/O APPROVED OVERFILL PROTECT Violation:

Violation Citation: UST system does not have an approved overfill protection system.

2635(b)(2)

Activity: **ACTIVE**

Permit Number: 201007 Update Date: 11/02/2012 Inspection Date: 03/16/2010 Violation Code: 6HV3164

MONITOR EQUIP NOT PER MANUF. SPECS Violation:

Violation Citation: All monitoring equipment not installed, calibrated, operated, and/or

maintained per manufacturer instructions. 2638(a), 2641(j)

Activity: **ACTIVE**

Permit Number: 201007 Update Date: 11/02/2012 Inspection Date: 11/15/2006 Violation Code: 6HV3263

Violation: MONITOR SYSTEM NOT ALL FUNCTIONAL

Violation Citation: Monitoring system components &/or devices are not all functional.

2630, 2641(j), 2632

Activity: **ACTIVE**

Permit Number: 201007 Update Date: 11/02/2012 Inspection Date: 11/15/2006 Violation Code: 6HV0135

MANIFESTS/RECEIPTS FOR 3 YEARS NOT ONSIT Violation:

Violation Citation: Hazardous waste manifests/receipts for 3 years are not maintained

onsite to document proper disposal of hazardous waste. CCR 66262.40(a)

& 25160.2(b)(3)

Activity: **ACTIVE**

Permit Number: 201007 Update Date: 11/02/2012 Inspection Date: 03/11/2009 Violation Code: 6HV3256

NO FUNCTIONAL DRAIN BOX/BACKUP Violation:

Violation Citation: Fill box drain not functional and backup system is not available.

2635(b)(1)(C)

Activity: **ACTIVE**

Permit Number: 201007 Update Date: 11/02/2012 Inspection Date: 03/11/2009 Violation Code: 6HV3411

LLD NOT INSTALLED/NOT FUNCTIONAL Violation:

Violation Citation: DOUBLE WALLED PRESSURIZED PIPING-Including Under Dispenser Containment

(UDC):Line leak detector is not installed, not functional, or not

tested. 2636(f)(2), 25284.1(a)(4)(C), 2641(j)

MAP FINDINGS Map ID

Direction Distance

EDR ID Number Elevation Site Database(s) **EPA ID Number**

CHEVRON STATION #95664/1943 (Continued)

S104747343

ACTIVE Activity:

Permit Number: 201007 Update Date: 11/02/2012 Inspection Date: 03/02/2012 Violation Code: 6HV0138

Violation: NO TSDF SIGNED MANIFEST ONSITE

Violation Citation: Generator has not maintained the required signed copy of the hazardous

waste manifest from the TSD facility on site for review. CCR

66262.40(a)

Activity: **ACTIVE**

Permit Number: 201007 Update Date: 11/02/2012 Inspection Date: 11/15/2004 Violation Code: 6HV3152

ALL MAINT/MONITOR RECORDS NOT AVAILABLE Violation:

Violation Citation: All maintenance/monitoring/calibration/ repair records not available.

25293; 2712 (b)

Activity: **ACTIVE**

Permit Number: 201007 Update Date: 11/02/2012 Inspection Date: 11/15/2004 Violation Code: 6HV3258

SENSORS NOT AT LOW POINT OR ADEQUATELY Violation:

Violation Citation: Sensors not placed adequately and/or at low point in sumps. 2641(a),

25291(a)(7)(C)

ACTIVE Activity:

Permit Number: 201007 Update Date: 11/02/2012 Inspection Date: 11/15/2004 Violation Code: 6HV3263

MONITOR SYSTEM NOT ALL FUNCTIONAL Violation:

Violation Citation: Monitoring system components &/or devices are not all functional.

2630, 2641(j), 2632

Activity: **ACTIVE**

201007 Permit Number: Update Date: 11/02/2012 Inspection Date: 11/09/2005 Violation Code: 6HV0202

WASTE CONTAINER W/O LABELS Violation:

Violation Citation: Hazardous waste containers &/or tanks are missing labels, accumulation

date and/or are improperly labeled. CCR 66262.34(a)(2);

66262.34(a)(3) & 66262.34(f)

Activity: **ACTIVE**

Permit Number: 201007 Update Date: 11/02/2012 Inspection Date: 11/09/2005 Violation Code: 6HV3158

ALL OPERATING CONDITIONS NOT MET Violation: Violation Citation: All permit operating conditions not met. 25284; 2712

ACTIVE Activity:

Direction Distance

Elevation Site Database(s) EPA ID Number

CHEVRON STATION #95664/1943 (Continued)

S104747343

EDR ID Number

 Permit Number:
 201007

 Update Date:
 11/02/2012

 Inspection Date:
 11/09/2005

 Violation Code:
 6HV3255

Violation: SPILL CONTAIN. NOT DRY/IN GOOD CONDITION
Violation Citation: Spill container is not in good condition and/or liquid free.

2635(b)(1), 2636(a)(1)

Activity: ACTIVE

 Permit Number:
 201007

 Update Date:
 11/02/2012

 Inspection Date:
 11/09/2005

 Violation Code:
 6HV3255

Violation: SPILL CONTAIN. NOT DRY/IN GOOD CONDITION
Violation Citation: Spill container is not in good condition and/or liquid free.

2635(b)(1), 2636(a)(1)

Activity: ACTIVE

 Permit Number:
 201007

 Update Date:
 11/02/2012

 Inspection Date:
 11/09/2005

 Violation Code:
 6HV0201

Violation: WASTE CONTAINER NOT CLOSED

Violation Citation: Hazardous waste containers are not kept closed while in storage. CCR

66265.173(a)

Activity: ACTIVE

 Permit Number:
 201007

 Update Date:
 11/02/2012

 Inspection Date:
 03/22/2011

 Violation Code:
 6HV3411

Violation: LLD NOT INSTALLED/NOT FUNCTIONAL

Violation Citation: DOUBLE WALLED PRESSURIZED PIPING-Including Under Dispenser Containment

(UDC):Line leak detector is not installed, not functional, or not

tested. 2636(f)(2), 25284.1(a)(4)(C), 2641(j)

Activity: ACTIVE

UST:

UST Name: UNDERGROUND TANK 201007 T005

Last Update: 2012-11-02 14:17:38

Permit Number: 201007
Tank Type: DOUBLE WALL

Additional Id: RT0851 TANK ID#1/RT3681, RT3827,RT5077,RT5553

Capacity Gallons: 10000

UST Contents: REGULAR UNLEADED Other Content Info: REGULAR UNLEADED

Reg Status: ACTIVE
Remove Close Date: Not reported
Year Installed: 1985-10-16 00:00:00
Pipe Type: DOUBLE WALL
Delivery System: PRESSURE
Monitor Code: 31A

UST Monitor Method: DW TANK, DW PRESSURIZED PIPE W/ DRY TANK ANNULAR; POSITIVE SHUT-OFF &

FAILSAFE, 3.0 LLD; UDC W/ POSITIVE SHUT-OFF

UST Name: UNDERGROUND TANK 201007 T004

Last Update: 2012-11-02 14:17:38

Direction Distance

Elevation Site Database(s) EPA ID Number

CHEVRON STATION #95664/1943 (Continued)

S104747343

EDR ID Number

Permit Number: 201007
Tank Type: DOUBLE WALL

Additional Id: RT0851 TANK ID#2/RT3681,RT3827,RT5077,RT5553

Capacity Gallons: 10000

UST Contents: REGULAR UNLEADED Other Content Info: REGULAR UNLEADED

Reg Status: ACTIVE
Remove Close Date: Not reported
Year Installed: 1985-10-16 00:00:00
Pipe Type: DOUBLE WALL
Delivery System: PRESSURE
Monitor Code: 31A

UST Monitor Method: DW TANK, DW PRESSURIZED PIPE W/ DRY TANK ANNULAR; POSITIVE SHUT-OFF &

FAILSAFE, 3.0 LLD; UDC W/ POSITIVE SHUT-OFF

UST Name: UNDERGROUND TANK 201007 T003

Last Update: 2012-11-02 14:17:38

Permit Number: 201007

Tank Type: DOUBLE WALL

Additional Id: RT0851 TANK ID#3/RT3681, RT3827,RT5077,RT5553

Capacity Gallons: 10000

UST Contents: PREMIUM UNLEADED
Other Content Info: SUPREME UNLEADED

Reg Status: ACTIVE
Remove Close Date: Not reported
Year Installed: 1985-10-16 00:00:00
Pipe Type: DOUBLE WALL
Delivery System: PRESSURE

Monitor Code: 31A

UST Monitor Method: DW TANK, DW PRESSURIZED PIPE W/ DRY TANK ANNULAR; POSITIVE SHUT-OFF &

FAILSAFE, 3.0 LLD; UDC W/ POSITIVE SHUT-OFF

UST Name: UNDERGROUND TANK 112458 T008

Last Update: 2012-11-02 14:17:38

Permit Number: 201007
Tank Type: DOUBLE WALL

Additional Id: RT0851 TANK ID#4; AT4809

Capacity Gallons: 1000
UST Contents: OTHER
Other Content Info: USED OIL
Reg Status: REMOVED
Remove Close Date: 2001-09-17

 Remove Close Date:
 2001-09-17 00:00:00

 Year Installed:
 1985-10-16 00:00:00

 Pipe Type:
 DOUBLE WALL

 Delivery System:
 PRESSURE

Monitor Code: 21

UST Monitor Method: DW TANK DW SUCTION AND/ OR GRAVITY PIPING WITH INTERSTITIAL

MONITORS: INTERSTITIAL

UST Name: UNDERGROUND TANK 201007 T002

Last Update: 2012-11-02 14:17:38

Permit Number: 201007
Tank Type: DOUBLE WALL

Additional Id: NT2483 (POST JULY 2004 INSTALLATION),RT5077,RT5553

Capacity Gallons: 1500
UST Contents: OTHER
Other Content Info: WASTE WATER

TC6844503.2s Page 65

Direction Distance

Elevation Site Database(s) EPA ID Number

CHEVRON STATION #95664/1943 (Continued)

S104747343

EDR ID Number

Reg Status: ACTIVE
Remove Close Date: Not reported
Year Installed: 2007-10-03 00:00:00
Pipe Type: DOUBLE WALL
Delivery System: GRAVITY

Monitor Code: 41

UST Monitor Method: DW TANK DW PRESSURIZED PIPE W/INTERSTITIAL HYDROSTATIC TANK; PIPING,

SUMPS & UDCS UNDER CONSTANT VACUUM, WITH SHUT-OFF & ALARM

UST Name: UNDERGROUND TANK 201007 T001

Last Update: 2012-11-02 14:17:38

Permit Number: 201007 Tank Type: DOUBLE WALL

Additional Id: NT2483 (POST JULY 1, 2004 INSTALLATION), RT4189,RT

Capacity Gallons: 8000 DIESEL **UST Contents:** Other Content Info: DIESEL Reg Status: **ACTIVE** Remove Close Date: Not reported Year Installed: Not reported Pipe Type: DOUBLE WALL Delivery System: **PRESSURE**

Monitor Code: 4

UST Monitor Method: DW TANK DW PRESSURIZED PIPE W/INTERSTITIAL HYDROSTATIC TANK; PIPING,

SUMPS & UDCS UNDER CONSTANT VACUUM, WITH SHUT-OFF & ALARM

 Name:
 CHEVRON #95664

 Address:
 540 LA COSTA AV

 City, State, Zip:
 ENCINITAS, CA 92024

Permit Number: 201007 Business Type: 6HK28

 EPA Id Number:
 CAR000119198

 APN:
 216-030-51-00

 Last HMMD Inspection:
 03/02/2012

 Facility Telephone:
 760-479-0826

 Permit Status:
 OPEN

 Permit Expiration:
 04/30/2013

 Date Last Updated:
 11/02/2012

Facility Owner: CHEVRON PRODUCTS COMPANY

Facility Mailing Address: PO BOX 6004
Facility Mailing City: SAN RAMON

Facility Mailing State: CA Facility Mailing Zip: 94583

UST Owner: CHEVRON PRODUCTS COMPANY

Handle Regulated Hazmat: Y
Own Or Operate UST: Y

Subject To APSA: Not reported Generate Haz Waste: Y
Treat Haz Waste: Not reported

Generate Medical Waste: Y

Inventory Active Permits (not SQG Medical):
Permit Number: 201007
Update Date: 11/02/2012
Case Number: 86290-81-5

Name: 87 REGULAR UNLEADED

Other Information: UNDERGROUND TANK 112458 T004 REGULAR UNLEADED

Direction Distance

Elevation Site Database(s) EPA ID Number

CHEVRON STATION #95664/1943 (Continued)

S104747343

EDR ID Number

Material Waste: Material Hazardous Categories 1: FIRE Hazardous Categories 2: ACUTE

 Permit Number:
 201007

 Update Date:
 11/02/2012

 Case Number:
 68476-34-6

 Name:
 DIESEL FUEL

Other Information: DIESEL UNDERGROUND TANK 201007 T001

Material Waste: Material Hazardous Categories 1: FIRE Hazardous Categories 2: ACUTE

 Permit Number:
 201007

 Update Date:
 11/02/2012

 Case Number:
 86290-81-5

Name: PREMIUM UNLEADED

Other Information: UNDERGROUND TANK 112458 T007 - SUPREME UNLEADED

Material Waste: Material Hazardous Categories 1: FIRE Hazardous Categories 2: ACUTE

 Permit Number:
 201007

 Update Date:
 11/02/2012

 Case Number:
 86290-81-5

Name: REGULAR UNLEADED

Other Information: UNDERGROUND TANK 112458 T005

Material Waste: Material Hazardous Categories 1: FIRE Hazardous Categories 2: Not reported

Permit Number: 201007 Update Date: 11/02/2012 Case Number: Not reported

Name: WASTE 134 AQUEOUS SOL'N W/LESS 10% ORG

Other Information: WATER & FUEL / SUMP WATER

Material Waste: Waste
Hazardous Categories 1: Not reported
Hazardous Categories 2: Not reported

Permit Number: 201007 Update Date: 11/02/2012 Case Number: Not reported

Name: WASTE 223 UNSPEC OIL CONTAINING WASTE

Other Information: STORMWATER TANK / WASTE WATER

Material Waste: Waste
Hazardous Categories 1: Not reported
Hazardous Categories 2: Not reported

Permit Number: 201007 Update Date: 11/02/2012 Case Number: Not reported

Name: WASTE 352 ORGANIC SOLIDS (OTHER)

Other Information: GAS FILTERS/HOSES/PADS

Material Waste: Waste
Hazardous Categories 1: Not reported
Hazardous Categories 2: Not reported

MAP FINDINGS Map ID

Direction Distance

EDR ID Number Elevation Site Database(s) **EPA ID Number**

CHEVRON STATION #95664/1943 (Continued)

S104747343

Violations Active Permits:

Permit Number: 201007 Update Date: 11/02/2012 Inspection Date: 03/16/2010 Violation Code: 6HV3254

UST SYSTEM W/O APPROVED OVERFILL PROTECT Violation:

Violation Citation: UST system does not have an approved overfill protection system.

2635(b)(2)

Activity: **ACTIVE**

Permit Number: 201007 Update Date: 11/02/2012 Inspection Date: 03/16/2010 Violation Code: 6HV3164

MONITOR EQUIP NOT PER MANUF. SPECS Violation:

All monitoring equipment not installed, calibrated, operated, and/or Violation Citation:

maintained per manufacturer instructions. 2638(a), 2641(j)

ACTIVE Activity:

Permit Number: 201007 11/02/2012 Update Date: Inspection Date: 11/15/2006 Violation Code: 6HV3263

MONITOR SYSTEM NOT ALL FUNCTIONAL Violation:

Violation Citation: Monitoring system components &/or devices are not all functional.

2630, 2641(j), 2632

ACTIVE Activity:

Permit Number: 201007 11/02/2012 Update Date: Inspection Date: 11/15/2006 Violation Code: 6HV0135

Violation: MANIFESTS/RECEIPTS FOR 3 YEARS NOT ONSIT

Violation Citation: Hazardous waste manifests/receipts for 3 years are not maintained

onsite to document proper disposal of hazardous waste. CCR 66262.40(a)

& 25160.2(b)(3)

ACTIVE Activity:

Permit Number: 201007 Update Date: 11/02/2012 Inspection Date: 03/11/2009 Violation Code: 6HV3256

Violation: NO FUNCTIONAL DRAIN BOX/BACKUP

Violation Citation: Fill box drain not functional and backup system is not available.

2635(b)(1)(C)

ACTIVE Activity:

Permit Number: 201007 Update Date: 11/02/2012 Inspection Date: 03/11/2009 Violation Code: 6HV3411

Violation: LLD NOT INSTALLED/NOT FUNCTIONAL

DOUBLE WALLED PRESSURIZED PIPING-Including Under Dispenser Containment Violation Citation:

(UDC):Line leak detector is not installed, not functional, or not

tested. 2636(f)(2), 25284.1(a)(4)(C), 2641(j)

Activity: **ACTIVE**

Direction Distance

Elevation Site Database(s) EPA ID Number

CHEVRON STATION #95664/1943 (Continued)

S104747343

EDR ID Number

 Permit Number:
 201007

 Update Date:
 11/02/2012

 Inspection Date:
 03/02/2012

 Violation Code:
 6HV0138

Violation: NO TSDF SIGNED MANIFEST ONSITE

Violation Citation: Generator has not maintained the required signed copy of the hazardous

waste manifest from the TSD facility on site for review. CCR

66262.40(a)

Activity: ACTIVE

 Permit Number:
 201007

 Update Date:
 11/02/2012

 Inspection Date:
 11/15/2004

 Violation Code:
 6HV3152

Violation: ALL MAINT/MONITOR RECORDS NOT AVAILABLE

Violation Citation: All maintenance/monitoring/calibration/ repair records not available.

25293; 2712 (b)

Activity: ACTIVE

 Permit Number:
 201007

 Update Date:
 11/02/2012

 Inspection Date:
 11/15/2004

 Violation Code:
 6HV3258

Violation: SENSORS NOT AT LOW POINT OR ADEQUATELY

Violation Citation: Sensors not placed adequately and/or at low point in sumps. 2641(a),

25291(a)(7)(C)

Activity: ACTIVE

 Permit Number:
 201007

 Update Date:
 11/02/2012

 Inspection Date:
 11/15/2004

 Violation Code:
 6HV3263

Violation: MONITOR SYSTEM NOT ALL FUNCTIONAL

Violation Citation: Monitoring system components &/or devices are not all functional.

2630, 2641(j), 2632

Activity: ACTIVE

 Permit Number:
 201007

 Update Date:
 11/02/2012

 Inspection Date:
 11/09/2005

 Violation Code:
 6HV0202

Violation: WASTE CONTAINER W/O LABELS

Violation Citation: Hazardous waste containers &/or tanks are missing labels, accumulation

date and/or are improperly labeled. CCR 66262.34(a)(2);

66262.34(a)(3) & 66262.34(f)

Activity: ACTIVE

 Permit Number:
 201007

 Update Date:
 11/02/2012

 Inspection Date:
 11/09/2005

 Violation Code:
 6HV3158

Violation: ALL OPERATING CONDITIONS NOT MET
Violation Citation: All permit operating conditions not met. 25284; 2712

Activity: ACTIVE

Permit Number: 201007 Update Date: 11/02/2012

Direction Distance

Elevation Site Database(s) EPA ID Number

CHEVRON STATION #95664/1943 (Continued)

S104747343

EDR ID Number

Inspection Date: 11/09/2005 Violation Code: 6HV3255

Violation: SPILL CONTAIN. NOT DRY/IN GOOD CONDITION
Violation Citation: Spill container is not in good condition and/or liquid free.

2635(b)(1), 2636(a)(1)

Activity: ACTIVE

 Permit Number:
 201007

 Update Date:
 11/02/2012

 Inspection Date:
 11/09/2005

 Violation Code:
 6HV3255

Violation: SPILL CONTAIN. NOT DRY/IN GOOD CONDITION
Violation Citation: Spill container is not in good condition and/or liquid free.

2635(b)(1), 2636(a)(1)

Activity: ACTIVE

 Permit Number:
 201007

 Update Date:
 11/02/2012

 Inspection Date:
 11/09/2005

 Violation Code:
 6HV0201

Violation: WASTE CONTAINER NOT CLOSED

Violation Citation: Hazardous waste containers are not kept closed while in storage. CCR

66265.173(a)

Activity: ACTIVE

 Permit Number:
 201007

 Update Date:
 11/02/2012

 Inspection Date:
 03/22/2011

 Violation Code:
 6HV3411

Violation: LLD NOT INSTALLED/NOT FUNCTIONAL

Violation Citation: DOUBLE WALLED PRESSURIZED PIPING-Including Under Dispenser Containment

(UDC):Line leak detector is not installed, not functional, or not

tested. 2636(f)(2), 25284.1(a)(4)(C), 2641(j)

Activity: ACTIVE

UST:

UST Name: UNDERGROUND TANK 201007 T005

Last Update: 2012-11-02 14:17:38

Permit Number: 201007
Tank Type: DOUBLE WALL

Additional Id: RT0851 TANK ID#1/RT3681, RT3827,RT5077,RT5553

Capacity Gallons: 10000

UST Contents: REGULAR UNLEADED Other Content Info: REGULAR UNLEADED

Reg Status: ACTIVE
Remove Close Date: Not reported
Year Installed: 1985-10-16 00:00:00
Pipe Type: DOUBLE WALL
Delivery System: PRESSURE
Monitor Code: 31A

UST Monitor Method: DW TANK, DW PRESSURIZED PIPE W/ DRY TANK ANNULAR; POSITIVE SHUT-OFF &

FAILSAFE, 3.0 LLD; UDC W/ POSITIVE SHUT-OFF

UST Name: UNDERGROUND TANK 201007 T004

Last Update: 2012-11-02 14:17:38

Permit Number: 201007
Tank Type: DOUBLE WALL

Direction Distance

Elevation Site Database(s) EPA ID Number

CHEVRON STATION #95664/1943 (Continued)

S104747343

EDR ID Number

Additional Id: RT0851 TANK ID#2/RT3681,RT3827,RT5077,RT5553

Capacity Gallons: 10000

UST Contents: REGULAR UNLEADED
Other Content Info: REGULAR UNLEADED

Reg Status: ACTIVE
Remove Close Date: Not reported
Year Installed: 1985-10-16 00:00:00
Pipe Type: DOUBLE WALL
Delivery System: PRESSURE
Monitor Code: 31A

UST Monitor Method: DW TANK, DW PRESSURIZED PIPE W/ DRY TANK ANNULAR; POSITIVE SHUT-OFF &

FAILSAFE, 3.0 LLD; UDC W/ POSITIVE SHUT-OFF

UST Name: UNDERGROUND TANK 201007 T003

Last Update: 2012-11-02 14:17:38

Permit Number: 201007
Tank Type: DOUBLE WALL

Additional Id: RT0851 TANK ID#3/RT3681, RT3827,RT5077,RT5553

Capacity Gallons: 10000

UST Contents: PREMIUM UNLEADED
Other Content Info: SUPREME UNLEADED

Reg Status: ACTIVE
Remove Close Date: Not reported

Year Installed: 1985-10-16 00:00:00
Pipe Type: DOUBLE WALL
Delivery System: PRESSURE

Monitor Code: 31A

UST Monitor Method: DW TANK, DW PRESSURIZED PIPE W/ DRY TANK ANNULAR; POSITIVE SHUT-OFF &

FAILSAFE, 3.0 LLD; UDC W/ POSITIVE SHUT-OFF

UST Name: UNDERGROUND TANK 112458 T008

Last Update: 2012-11-02 14:17:38

Permit Number: 201007 Tank Type: DOUBLE WALL

Additional Id: RT0851 TANK ID#4; AT4809

Capacity Gallons: 1000
UST Contents: OTHER
Other Content Info: USED OIL
Reg Status: REMOVED

 Remove Close Date:
 2001-09-17 00:00:00

 Year Installed:
 1985-10-16 00:00:00

 Pipe Type:
 DOUBLE WALL

 Delivery System:
 PRESSURE

Monitor Code: 21

UST Monitor Method: DW TANK DW SUCTION AND/ OR GRAVITY PIPING WITH INTERSTITIAL

MONITORS: INTERSTITIAL

UST Name: UNDERGROUND TANK 201007 T002

Last Update: 2012-11-02 14:17:38

Permit Number: 201007
Tank Type: DOUBLE WALL

Additional Id: NT2483 (POST JULY 2004 INSTALLATION),RT5077,RT5553

Capacity Gallons: 1500
UST Contents: OTHER
Other Content Info: WASTE WATER
Reg Status: ACTIVE

Reg Status: ACTIVE
Remove Close Date: Not reported

Direction Distance

Elevation Site Database(s) EPA ID Number

CHEVRON STATION #95664/1943 (Continued)

S104747343

EDR ID Number

Year Installed: 2007-10-03 00:00:00
Pipe Type: DOUBLE WALL
Delivery System: GRAVITY

Monitor Code: 41

UST Monitor Method: DW TANK DW PRESSURIZED PIPE W/INTERSTITIAL HYDROSTATIC TANK; PIPING,

SUMPS & UDCS UNDER CONSTANT VACUUM, WITH SHUT-OFF & ALARM

UST Name: UNDERGROUND TANK 201007 T001

Last Update: 2012-11-02 14:17:38

Permit Number: 201007
Tank Type: DOUBLE WALL

Additional Id: NT2483 (POST JULY 1, 2004 INSTALLATION), RT4189,RT

Capacity Gallons: 8000 **UST Contents:** DIESEL Other Content Info: DIESEL Reg Status: **ACTIVE** Remove Close Date: Not reported Year Installed: Not reported Pipe Type: DOUBLE WALL **PRESSURE** Delivery System:

Monitor Code: 41

UST Monitor Method: DW TANK DW PRESSURIZED PIPE W/INTERSTITIAL HYDROSTATIC TANK; PIPING,

SUMPS & UDCS UNDER CONSTANT VACUUM, WITH SHUT-OFF & ALARM

CERS HAZ WASTE:

Name: CHEVRON STATION #95664/1943

Address: 540 LA COSTA AVE City,State,Zip: ENCINITAS, CA 92024

Site ID: 104963 CERS ID: 10367323

CERS Description: Hazardous Waste Generator

CERS TANKS:

Name: CHEVRON STATION #95664/1943

Address: 540 LA COSTA AVE City, State, Zip: ENCINITAS, CA 92024

Site ID: 104963 CERS ID: 10367323

CERS Description: Underground Storage Tank

CERS:

Name: CHEVRON STATION #95664/1943

Address: 540 LA COSTA AVE
City, State, Zip: ENCINITAS, CA 92024

Site ID: 104963 CERS ID: 10367323

CERS Description: Chemical Storage Facilities

Violations:

Site ID: 104963

Site Name: CHEVRON STATION #95664/1943

Violation Date: 10-02-2014

Citation: 23 CCR 16 2665 - California Code of Regulations, Title 23, Chapter 16,

Section(s) 2665

Violation Description: Failure to comply with one or more of the following: failure to

Distance EDR ID Number
Elevation Site EPA ID Number

CHEVRON STATION #95664/1943 (Continued)

S104747343

install a spill bucket, have a functional drain valve or other method

for the removal of liquid from the spill bucket/spill container,

and/or be resistant to galvanic corrosion.

Violation Notes: Returned to compliance on 10/02/2014. Inspection Sequence

ID:5121186; Tank ID:87,87,91; Violation Description: Failure to comply with one or more of the following: failure to install a spill bucket, have a functional drain valve or other method for the removal of liquid from the spill bucket/spill container, and/or be resistant to

galvanic corrosion.

Violation Division: San Diego County Department of Env Health

Violation Program: UST Violation Source: CERS,

Site ID: 104963

Site Name: CHEVRON STATION #95664/1943

Violation Date: 09-21-2018

Citation: 23 CCR 16 2665 - California Code of Regulations, Title 23, Chapter 16,

Section(s) 2665

Violation Description: Failure to comply with one or more of the following: Failure to

install or maintain a liquid-tight spill bucket. Have a minimum capacity of five gallons. Have a functional drain valve or other method for the removal of liquid from the spill bucket/spill

container. Be resistant to galvanic corrosion.

Violation Notes: Returned to compliance on 09/21/2018. Inspection Sequence

ID:5984868; Tank ID:21469,21470; Violation Description: (RP) Failure to

comply with one or more of the following: Failure to install or maintain a liquid-tight spill bucket, have a minimum capacity of 5 gallons, have a functional drain valve or other method for the removal of liquid from the spill bucket/spill container, and/or be resistant

to galvanic corrosion. 23 CCR 2635(b), 2665

Violation Division: San Diego County Department of Env Health

Violation Program: UST Violation Source: CERS,

Site ID: 104963

Site Name: CHEVRON STATION #95664/1943

Violation Date: 09-25-2017

Citation: HSC 6.7 25290.1(d) - California Health and Safety Code, Chapter 6.7,

Section(s) 25290.1(d)

Violation Description: Failure of a UST system installed on or after July 1, 2004 to be

designed and constructed with a monitoring system capable of detecting the entry of the liquid or vapor-phase of the hazardous substance stored in the primary containment into the secondary containment and capable of detecting water intrusion into the secondary containment.

Violation Notes: Returned to compliance on 09/26/2017.
Violation Division: San Diego County Department of Env Health

Violation Program: UST Violation Source: CERS,

Site ID: 104963

Site Name: CHEVRON STATION #95664/1943

Violation Date: 09-11-2019

Citation: HSC 6.7 25284.2 - California Health and Safety Code, Chapter 6.7,

Section(s) 25284.2

Violation Description: "Failure to meet one or more of the following requirements: Install or

maintain a liquid-tight spill container. Have a minimum capacity of five gallons. Have a functional drain valve or other method for the

Distance EDR ID Number Elevation Site EDR ID Number Database(s) EPA ID Number

CHEVRON STATION #95664/1943 (Continued)

S104747343

removal of liquid from the spill container. Be resistant to galvanic corrosion. Perform a tightness test at installation, every 12 months thereafter, or within 30 days after a repair to the spill container. Tested using applicable manufacturer guidelines, industry codes, engineering standards, or a method approved by a professional engineer. Tested by a certified UST service technician. Maintain

records of spill containment testing for 36 months. "

Violation Notes: Returned to compliance on 03/30/2020. Inspection Sequence

ID:6244738; Tank ID:21469,21470,21471,86186; Violation Description: (TCR 9a) Failure to meet one or more of the following requirements: Install or maintain a liquid-tight spill container. Have a minimum capacity of 5 gallons. Have a functional drain valve or other method for the removal of liquid from the spill container. Be resistant to galvanic corrosion. Perform a tightness test at installation, every 12 months thereafter, or within 30 days after a repair to the spill container, tested using applicable manufacturer guidelines, industry codes, engineering standards, or a method approved by a professional engineer. Tested by a certified UST service technician. Maintain records of spill containment testing for 36 months. 23 CCR 2635(b),

 $2637.1(a\hbox{-c}),\,2665(a\hbox{-b}),\,2712(b)(1)(F);\,HSC\,\,25284.2$

Violation Division: San Diego County Department of Env Health

Violation Program: UST Violation Source: CERS,

Site ID: 104963

Site Name: CHEVRON STATION #95664/1943

Violation Date: 09-25-2017

Citation: 23 CCR 16 2665 - California Code of Regulations, Title 23, Chapter 16,

Section(s) 2665

Violation Description: Failure to comply with one or more of the following: Failure to

install or maintain a liquid-tight spill bucket. Have a minimum capacity of five gallons. Have a functional drain valve or other method for the removal of liquid from the spill bucket/spill

container. Be resistant to galvanic corrosion. Returned to compliance on 09/25/2017.

Violation Notes: Returned to compliance on 09/25/2017.
Violation Division: San Diego County Department of Env Health

Violation Program: UST Violation Source: CERS,

Site ID: 104963

Site Name: CHEVRON STATION #95664/1943

Violation Date: 09-28-2016

Citation: 23 CCR 16 2636(f)(2) - California Code of Regulations, Title 23,

Chapter 16, Section(s) 2636(f)(2)

Violation Description: Failure of the line leak detector (LLD) monitoring pressurized piping

to meet one or more of the following requirements:Monitor at least hourly.Be capable of detecting a release of 3.0 gallons per hour at 10 p.s.i.g. Restrict or shut off the flow of product through the piping

when a leak is detected.

Violation Notes: Returned to compliance on 10/28/2016.

Violation Division: San Diego County Department of Env Health

Violation Program: UST Violation Source: CERS,

Site ID: 104963

Site Name: CHEVRON STATION #95664/1943

Violation Date: 09-28-2015

Distance EDR ID Number
Elevation Site EPA ID Number

CHEVRON STATION #95664/1943 (Continued)

S104747343

Citation: 23 CCR 16 2665 - California Code of Regulations, Title 23, Chapter 16,

Section(s) 2665

Violation Description: Failure to comply with one or more of the following: failure to

install a spill bucket, have a functional drain valve or other method for the removal of liquid from the spill bucket/spill container,

and/or be resistant to galvanic corrosion.

Violation Notes: Returned to compliance on 10/02/2015. Inspection Sequence

ID:5157313; Tank ID:21470,21471,86186; Violation Description: (RP) Failure to comply with one or more of the following: failure to install a spill bucket, have a functional drain valve or other method for the removal of liquid from the spill bucket/spill container, and/or be resistant to galvanic corrosion. 23 CCR 2635(b), 2665

Violation Division: San Diego County Department of Env Health

Violation Program: UST Violation Source: CERS,

Site ID: 104963

Site Name: CHEVRON STATION #95664/1943

Violation Date: 09-28-2015

Citation: 23 CCR 16 2712(b) - California Code of Regulations, Title 23, Chapter

16, Section(s) 2712(b)

Violation Description: Failure to maintain leak detection alarm logs and/or maintain records

of appropriate follow-up actions

Violation Notes: Returned to compliance on 11/19/2015. Inspection Sequence

ID:5157313; Tank ID:88166; Violation Description: (RD) Failure to maintain leak detection alarm logs and/or maintain records of

appropriate follow-up actions. 23 CCR 2632, 2634 San Diego County Department of Env Health

Violation Program: UST Violation Source: CERS,

Violation Division:

Site ID: 104963

Site Name: CHEVRON STATION #95664/1943

Violation Date: 10-02-2013

Citation: 23 CCR 16 2665 - California Code of Regulations, Title 23, Chapter 16,

Section(s) 2665

Violation Description: Failure to comply with one or more of the following: failure to

install a spill bucket, have a functional drain valve or other method for the removal of liquid from the spill bucket/spill container,

and/or be resistant to galvanic corrosion.

Violation Notes: Returned to compliance on 10/02/2013. Inspection Sequence

ID:4811849; Tank ID:87,87,91,03; Violation Description: Failure to comply with one or more of the following: failure to install a spill bucket, have a functional drain valve or other method for the removal of liquid from the spill bucket/spill container, and/or be resistant

to galvanic corrosion.

Violation Division: San Diego County Department of Env Health

Violation Program: UST Violation Source: UST CERS,

Site ID: 104963

Site Name: CHEVRON STATION #95664/1943

Violation Date: 09-21-2018

Citation: 23 CCR 16 2636(f)(2) - California Code of Regulations, Title 23,

Chapter 16, Section(s) 2636(f)(2)

Violation Description: Failure of the functional line leak detector (LLD) monitoring

pressurized piping to meet one or more of the following requirements:

Distance

Elevation Site Database(s) EPA ID Number

CHEVRON STATION #95664/1943 (Continued)

S104747343

EDR ID Number

of 3.0 gallons per hour leak at 10 p.s.i.g. and restrict or shut off the flow of product through the piping when a leak is detected. Returned to compliance on 09/21/2018. Inspection Sequence ID:5984868;Tank ID:86186;Violation Description:(RD) Failure of the line leak detector (LLD) monitoring pressurized piping to meet one or more of the following requirements: Monitored at least hourly. with the capability of detecting a release of 3.0 gallons per hour leak at

Monitored at least hourly with the capability of detecting a release

10 p.s.i.g. and restrict or shut off the flow of product through the piping when a leak is detected. 23 CCR 2636(f)(2)

Violation Division: San Diego County Department of Env Health

Violation Program: UST Violation Source: CERS,

Evaluation:

Violation Notes:

Eval General Type: Compliance Evaluation Inspection

Eval Date: 09-11-2019 Violations Found: Yes

Eval Type: Routine done by local agency

Eval Notes: Inspector: Fernandez Juan Inspection ID:6244738
Eval Division: San Diego County Department of Env Health

Eval Program: UST Eval Source: CERS,

Eval General Type: Compliance Evaluation Inspection

Eval Date: 09-25-2017

Violations Found: No

Eval Type: Routine done by local agency

Eval Notes: Inspector: Fernandez Juan Inspection ID:5727689
Eval Division: San Diego County Department of Env Health

Eval Program: HW Eval Source: CERS,

Eval General Type: Compliance Evaluation Inspection

Eval Date: 09-28-2015

Violations Found: No

Eval Type: Routine done by local agency

Eval Notes: Inspector: Beacon Ellen Inspection ID:5157313
Eval Division: San Diego County Department of Env Health

Eval Program: HW Eval Source: CERS,

Eval General Type: Compliance Evaluation Inspection

Eval Date: 09-28-2016 Violations Found: Yes

Eval Type: Routine done by local agency

Eval Notes: Inspector: Beacon Ellen Inspection ID:5499121
Eval Division: San Diego County Department of Env Health

Eval Program: UST
Eval Source: CERS,

Eval General Type: Compliance Evaluation Inspection

Eval Date: 10-02-2014

Violations Found: No

Eval Type: Routine done by local agency

Eval Notes: Inspector: Tank HT202 Inspection ID:5121186
Eval Division: San Diego County Department of Env Health

Direction Distance

Elevation Site Database(s) EPA ID Number

CHEVRON STATION #95664/1943 (Continued)

S104747343

EDR ID Number

Eval Program: HW Eval Source: CERS,

Eval General Type: Compliance Evaluation Inspection

Eval Date: 09-25-2017 Violations Found: No

Eval Type: Routine done by local agency

Eval Notes: Inspector: Fernandez Juan Inspection ID:5727689
Eval Division: San Diego County Department of Env Health

Eval Program: HMRRP Eval Source: CERS,

Eval General Type: Compliance Evaluation Inspection

Eval Date: 09-25-2017 Violations Found: Yes

Eval Type: Routine done by local agency

Eval Notes: Inspector: Fernandez Juan Inspection ID:5727689
Eval Division: San Diego County Department of Env Health

Eval Program: UST Eval Source: CERS,

Eval General Type: Other/Unknown Eval Date: 09-10-2020

Violations Found: No

Eval Type: Other, not routine, done by local agency

Eval Notes: "No On-site Inspection" Inspector: Fernandez Juan Inspection

ID:6493756

Eval Division: San Diego County Department of Env Health

Eval Program: UST Eval Source: CERS,

Eval General Type: Compliance Evaluation Inspection

Eval Date: 09-11-2019

Violations Found: No

Eval Type: Routine done by local agency

Eval Notes: Inspector: Fernandez Juan Inspection ID:6244738
Eval Division: San Diego County Department of Env Health

Eval Program: HMRRP Eval Source: CERS,

Eval General Type: Compliance Evaluation Inspection

Eval Date: 09-11-2019

Violations Found: No

Eval Type: Routine done by local agency

Eval Notes: Inspector: Fernandez Juan Inspection ID:6244738
Eval Division: San Diego County Department of Env Health

Eval Program: HW Eval Source: CERS,

Eval General Type: Compliance Evaluation Inspection

Eval Date: 09-28-2015

Violations Found: No

Eval Type: Routine done by local agency

Eval Notes: Inspector: Beacon Ellen Inspection ID:5157313
Eval Division: San Diego County Department of Env Health

Eval Program: HMRRP
Eval Source: CERS,

Direction Distance

Elevation Site Database(s) EPA ID Number

CHEVRON STATION #95664/1943 (Continued)

S104747343

EDR ID Number

Eval General Type: Compliance Evaluation Inspection

Eval Date: 09-28-2016

Violations Found: No

Eval Type: Routine done by local agency

Eval Notes: Inspector: Beacon Ellen Inspection ID:5499121
Eval Division: San Diego County Department of Env Health

Eval Program: HMRRP Eval Source: CERS,

Eval General Type: Compliance Evaluation Inspection

Eval Date: 10-02-2013

Violations Found: No

Eval Type: Routine done by local agency

Eval Notes: Inspector: Fernandez Juan Inspection ID:4811849
Eval Division: San Diego County Department of Env Health

Eval Program: HW Eval Source: CERS,

Eval General Type: Compliance Evaluation Inspection

Eval Date: 10-02-2014

Violations Found: No

Eval Type: Routine done by local agency

Eval Notes: Inspector: Tank HT202 Inspection ID:5121186
Eval Division: San Diego County Department of Env Health

Eval Program: HMRRP Eval Source: CERS,

Eval General Type: Compliance Evaluation Inspection

Eval Date: 09-21-2018

Violations Found: No

Eval Type: Routine done by local agency

Eval Notes: Inspector: Fernandez Juan Inspection ID:5984868
Eval Division: San Diego County Department of Env Health

Eval Program: HW Eval Source: CERS,

Eval General Type: Compliance Evaluation Inspection

Eval Date: 09-28-2015 Violations Found: Yes

Eval Type: Routine done by local agency

Eval Notes: Inspector: Beacon Ellen Inspection ID:5157313
Eval Division: San Diego County Department of Env Health

Eval Program: UST Eval Source: CERS,

Eval General Type: Compliance Evaluation Inspection

Eval Date: 09-28-2016

Violations Found: No

Eval Type: Routine done by local agency

Eval Notes: Inspector: Beacon Ellen Inspection ID:5499121
Eval Division: San Diego County Department of Env Health

Eval Program: HW Eval Source: CERS,

Eval General Type: Compliance Evaluation Inspection

Eval Date: 10-02-2013 Violations Found: Yes

Direction Distance

Elevation Site Database(s) EPA ID Number

CHEVRON STATION #95664/1943 (Continued)

S104747343

EDR ID Number

Eval Type: Routine done by local agency

Eval Notes: Inspector: Fernandez Juan Inspection ID:4811849
Eval Division: San Diego County Department of Env Health

Eval Program: UST Eval Source: CERS,

Eval General Type: Compliance Evaluation Inspection

Eval Date: 10-02-2014 Violations Found: Yes

Eval Type: Routine done by local agency

Eval Notes: Inspector: Tank HT202 Inspection ID:5121186
Eval Division: San Diego County Department of Env Health

Eval Program: UST Eval Source: CERS,

Eval General Type: Compliance Evaluation Inspection

Eval Date: 09-01-2021

Violations Found: No

Eval Type: Routine done by local agency

Eval Notes: Inspector: Halsey Christopher Inspection ID:6797687

Eval Division: San Diego County Department of Env Health

Eval Program: UST Eval Source: CERS,

Eval General Type: Compliance Evaluation Inspection

Eval Date: 09-21-2018

Violations Found: No

Eval Type: Routine done by local agency

Eval Notes: Inspector: Fernandez Juan Inspection ID:5984868
Eval Division: San Diego County Department of Env Health

Eval Program: HMRRP Eval Source: CERS,

Eval General Type: Compliance Evaluation Inspection

Eval Date: 09-21-2018 Violations Found: Yes

Eval Type: Routine done by local agency

Eval Notes: Inspector: Fernandez Juan Inspection ID:5984868
Eval Division: San Diego County Department of Env Health

Eval Program: UST Eval Source: CERS,

Eval General Type: Compliance Evaluation Inspection

Eval Date: 10-02-2013

Violations Found: No

Eval Type: Routine done by local agency

Eval Notes: Inspector: Fernandez Juan Inspection ID:4811849
Eval Division: San Diego County Department of Env Health

Eval Program: HMRRP Eval Source: CERS,

Coordinates:

Site ID: 104963

Facility Name: CHEVRON STATION #95664/1943

Env Int Type Code: HWG
Program ID: 10367323
Coord Name: Not reported

Direction Distance

Elevation Site Database(s) EPA ID Number

CHEVRON STATION #95664/1943 (Continued)

S104747343

EDR ID Number

Ref Point Type Desc: Center of a facility or station.,

Latitude: 33.084120 Longitude: -117.299420

Affiliation:

Affiliation Type Desc: **Document Preparer** Entity Name: Pedro R Carranza Entity Title: Not reported Affiliation Address: Not reported Affiliation City: Not reported Affiliation State: Not reported Affiliation Country: Not reported Affiliation Zip: Not reported

Affiliation Phone: ,

Affiliation Type Desc: Identification Signer Entity Name: Pedro R Carranza

Entity Title: RETAIL HES SPECIALIST

Affiliation Address: Not reported Affiliation City: Not reported Affiliation State: Not reported Affiliation Country: Not reported Affiliation Zip: Not reported

Affiliation Phone:

Affiliation Type Desc: Property Owner

Entity Name: CHEVRON PRODUCTS COMPANY (A DIVISION OF CHEVRON U.S.A. INC.)

Entity Title: Not reported

Affiliation Address: P.O. BOX 6004, ATTN: PERMIT DESK

Affiliation City: SAN RAMON

Affiliation State: CA

Affiliation Country: United States
Affiliation Zip: 94583

Affiliation Phone: (925) 842-9002,

Affiliation Type Desc: UST Permit Applicant

Entity Name: CHARLES BITTLE - 12/1/2016

Entity Title: RETAIL HES
Affiliation Address: Not reported
Affiliation City: Not reported
Affiliation State: Not reported
Affiliation Country: Not reported
Affiliation Zip: Not reported
Affiliation Phone: (925) 842-9002,

Affiliation Type Desc: UST Tank Operator

Entity Name: CHEVRON PRODUCTS COMPANY (A DIVISION OF CHEVRON U.S.A. INC.)

Entity Title: Not reported

Affiliation Address: P.O. BOX 6004, ATTN: PERMIT DESK

Affiliation City: SAN RAMON

Affiliation State: CA

Affiliation Country: United States
Affiliation Zip: 94583

Affiliation Phone: (925) 842-9002,

Affiliation Type Desc: CUPA District

Entity Name: San Diego County Env Health Qlty

Direction Distance

Elevation Site Database(s) EPA ID Number

CHEVRON STATION #95664/1943 (Continued)

S104747343

EDR ID Number

Entity Title:

Affiliation Address:

Affiliation City:

Affiliation State:

Affiliation Country:

Affiliation Country:

Affiliation Zip:

Affiliation Phone:

Not reported

92112-9261

Affiliation Phone:

(858) 505-6880,

Affiliation Type Desc: Environmental Contact

Entity Name: CHEVRON PRODUCTS COMPANY (A DIVISION OF CHEVRON U.S.A. INC.)

Entity Title: Not reported

Affiliation Address: P.O. BOX 6004, ATTN: PERMIT DESK

Affiliation City: SAN RAMON

Affiliation State: CA

Affiliation Country: Not reported Affiliation Zip: 94583
Affiliation Phone: ,

Affiliation Type Desc: Parent Corporation

Entity Name: CHEVRON PRODUCTS COMPANY (A DIVISION OF CHEVRON U.S.A. INC.)

Entity Title: Not reported
Affiliation Address: Not reported
Affiliation City: Not reported
Affiliation State: Not reported
Affiliation Country: Not reported
Affiliation Zip: Not reported

Affiliation Phone: ,

Affiliation Type Desc: UST Property Owner Name

Entity Name: CHEVRON PRODUCTS COMPANY (A DIVISION OF CHEVRON U.S.A. INC.)

Entity Title: Not reported

Affiliation Address: P.O. BOX 6004, ATTN: PERMIT DESK

Affiliation City: SAN RAMON

Affiliation State: CA

Affiliation Country: United States
Affiliation Zip: 94583

Affiliation Phone: (925) 842-9002,

Affiliation Type Desc: Facility Mailing Address
Entity Name: Mailing Address
Entity Title: Not reported

Affiliation Address: P.O. BOX 6004, ATTN: PERMIT DESK

Affiliation City: SAN RAMON

Affiliation State: CA

Affiliation Country: Not reported Affiliation Zip: 94583
Affiliation Phone:

Affiliation Type Desc: Legal Owner

Entity Name: CHEVRON PRODUCTS COMPANY (A DIVISION OF CHEVRON U.S.A. INC.)

Entity Title: Not reported

Affiliation Address: P.O. BOX 6004, ATTN: PERMIT DESK

Affiliation City: SAN RAMON

Affiliation State: TX

Affiliation Country: United States
Affiliation Zip: 77001

Affiliation Phone: (925) 842-9002,

Direction Distance

Elevation Site Database(s) EPA ID Number

CHEVRON STATION #95664/1943 (Continued)

S104747343

EDR ID Number

Affiliation Type Desc: Operator

Entity Name: CHEVRON STATION# 95664/1943

Entity Title: Not reported
Affiliation Address: Not reported
Affiliation City: Not reported
Affiliation State: Not reported
Affiliation Country: Not reported
Affiliation Zip: Not reported
Affiliation Phone: (760) 479-0826,

Affiliation Type Desc: UST Tank Owner

Entity Name: CHEVRON PRODUCTS COMPANY (A DIVISION OF CHEVRON U.S.A. INC.)

Entity Title: Not reported

Affiliation Address: P.O. BOX 6004, ATTN: PERMIT DESK

Affiliation City: SAN RAMON

Affiliation State: CA

Affiliation Country: United States
Affiliation Zip: 94583

Affiliation Phone: (925) 842-9002,

Name: LA COSTA CHEVRON Address: 540 LA COSTA AV

City, State, Zip: ENCINITAS, CA 920241115

 Site ID:
 234109

 CERS ID:
 T0607302127

CERS Description: Leaking Underground Storage Tank Cleanup Site

Affiliation:

Affiliation Type Desc: Local Agency Caseworker

Entity Name: SCOTT WELDON - SAN DIEGO COUNTY LOP

Entity Title: Not reported
Affiliation Address: P.O. Box 129261
Affiliation City: San Diego
Affiliation State: CA

Affiliation Country: Not reported Affiliation Zip: Not reported

Affiliation Phone:

HWTS:

Name: CHEVRON 95664 Address: 540 LA COSTA AVE

Address 2: Not reported

City, State, Zip: ENCINITAS, CA 920241115

EPA ID: CAR000119198
Inactive Date: Not reported
Create Date: 09/23/2002
Last Act Date: 07/28/2020
Mailing Name: Not reported
Mailing Address: PO BOX 6004
Mailing Address 2: Not reported

Mailing City, State, Zip: SAN RAMON, CA 945830000

Owner Name: CHEVRON
Owner Address: PO BOX 6004
Owner Address 2: Not reported

Owner City, State, Zip: SAN RAMON, CA 945830000

Direction Distance

EDR ID Number Elevation Site Database(s) **EPA ID Number**

CHEVRON STATION #95664/1943 (Continued)

S104747343

Contact Name: KWAME AWUKU

6001 BOLLINGER CANYON RD. Contact Address:

Contact Address 2: Not reported

City,State,Zip: SAN RAMON, CA 94583

NAICS:

EPA ID: CAR000119198

Create Date: 2002-09-23 07:27:48.530

NAICS Code: 44711

NAICS Description: Gasoline Stations with Convenience Stores

Issued EPA ID Date: 2002-09-23 07:27:48.51300

Inactive Date: Not reported Facility Name: CHEVRON 95664 Facility Address: 540 LA COSTA AVE Facility Address 2: Not reported

Facility City: **ENCINITAS** Facility County: Not reported Facility State: CA

Facility Zip: 920241115

EPA ID: CAR000119198

Create Date: 2011-08-17 14:36:26.000

NAICS Code: 447110

NAICS Description: Gasoline Stations with Convenience Stores

Issued EPA ID Date: 2002-09-23 07:27:48.51300

Inactive Date: Not reported CHEVRON 95664 Facility Name: Facility Address: 540 LA COSTA AVE

Facility Address 2: Not reported Facility City: **ENCINITAS** Facility County: Not reported

Facility State: CA

Facility Zip: 920241115

LA COSTA HOTEL D13 CPS-SLIC S123531209 **516 LA COSTA AVE CERS** N/A

NW 1/4-1/2 **ENCINITAS, CA 92024**

0.285 mi.

1506 ft. Site 1 of 2 in cluster D

Relative: CPS-SLIC: Lower

LA COSTA HOTEL Name: 516 LA COSTA AVE Address: Actual: ENCINITAS, CA 92024 City,State,Zip: 78 ft.

> Region: STATE

Facility Status: Open - Site Assessment

Status Date: 01/31/2019 Global Id: T10000012696

SAN DIEGO COUNTY LOP Lead Agency: Lead Agency Case Number: DEH2019-LSAM-000534 Latitude: 33.0845946373618 Longitude: -117.300229755685 Case Type: Cleanup Program Site

Case Worker:

SAN DIEGO COUNTY LOP Local Agency:

RB Case Number: Not reported File Location: Not reported

Direction Distance

EDR ID Number Elevation Site Database(s) **EPA ID Number**

LA COSTA HOTEL (Continued)

S123531209

Potential Media Affected: Not reported Potential Contaminants of Concern: Not reported Site History: Not reported

Click here to access the California GeoTracker records for this facility:

CERS:

Name: LA COSTA HOTEL Address: 516 LA COSTA AVE City,State,Zip: ENCINITAS, CA 92024 Site ID: 515704 CERS ID: T10000012696 **CERS** Description: Cleanup Program Site

Affiliation:

Affiliation Type Desc: Local Agency Caseworker

EWAN MOFFAT - SAN DIEGO COUNTY LOP **Entity Name:**

Entity Title: Not reported P.O. Box 129261 Affiliation Address: Affiliation City: San Diego Affiliation State: CA

Affiliation Country: Not reported Affiliation Zip: Not reported

Affiliation Phone:

CPS-SLIC S120762622 D14 **WESTON FAMILY TRUST 510 LA COSTA AVENUE** NW **HAZNET** N/A

1/4-1/2 **ENCINITAS, CA 92024** 0.308 mi.

1625 ft. Site 2 of 2 in cluster D

CPS-SLIC: Relative:

Lower LA COSTA 48 Name: 510 LA COSTA AVENUE Address:

Actual: ENCINITAS, CA 92024 City,State,Zip: 80 ft.

Region: STATE

Facility Status: Open - Site Assessment

Status Date: 05/19/2017 Global Id: T10000010402

Lead Agency: SAN DIEGO COUNTY LOP Lead Agency Case Number: DEH2017-LSAM-000439

Latitude: 33.08668 Longitude: -117.30141

Case Type: Cleanup Program Site

Case Worker:

Local Agency: SAN DIEGO COUNTY LOP

RB Case Number: Not reported Not reported File Location: Potential Media Affected: Not reported Potential Contaminants of Concern: Not reported Not reported Site History:

Click here to access the California GeoTracker records for this facility:

HAZNET:

Name: WESTON FAMILY TRUST **CERS**

HWTS

Direction Distance

EDR ID Number Elevation Site Database(s) **EPA ID Number**

WESTON FAMILY TRUST (Continued)

S120762622

Address: 510 LA COSTA AVENUE

Address 2: Not reported

ENCINITAS, CA 92024 City,State,Zip: Contact: DAVID MEYER Telephone: 7603108836 Mailing Name: Not reported Mailing Address: P.O. BOX 234293

2017 Year:

Gepaid: CAC002897558 CAT080013352 TSD EPA ID:

133 - Aqueous solution with total organic residues 10 percent or more CA Waste Code: H039 - Other Recovery Of Reclamation For Reuse Including Acid Disposal Method:

Regeneration, Organics Recovery Ect

Tons: 0.834

Additional Info:

Year: 2017

Gen EPA ID: CAC002897558

Shipment Date: 20170224

Creation Date: 5/19/2017 18:30:21 Receipt Date: 20170303 Manifest ID: 009712137FLE Trans EPA ID: CAT080016116

NIETO AND SONS TRUCKING INC Trans Name:

Trans 2 EPA ID: Not reported Trans 2 Name: Not reported CAT080013352 TSDF EPA ID: Trans Name: **DEMENNO KERDOON**

TSDF Alt EPA ID: Not reported TSDF Alt Name: Not reported

Waste Code Description: 133 - Aqueous solution with 10% or more total organic residues

RCRA Code: Not reported

Meth Code: H039 - Other Recovery Of Reclamation For Reuse Including Acid

Regeneration, Organics Recovery Ect

Quantity Tons: 0.834 200 Waste Quantity: Quantity Unit: G

Additional Code 1: Not reported Additional Code 2: Not reported Additional Code 3: Not reported Additional Code 4: Not reported Additional Code 5: Not reported

CERS:

Name: LA COSTA 48

Address: 510 LA COSTA AVENUE City,State,Zip: **ENCINITAS, CA 92024**

Site ID: 421732 CERS ID: T10000010402 **CERS** Description: Cleanup Program Site

Affiliation:

Affiliation Type Desc: Local Agency Caseworker

JAMES CLAY - SAN DIEGO COUNTY LOP **Entity Name:**

Direction Distance

Elevation Site Database(s) **EPA ID Number**

WESTON FAMILY TRUST (Continued)

S120762622

EDR ID Number

Entity Title: Not reported P.O. Box 129261 Affiliation Address: Affiliation City: San Diego Affiliation State: CA Affiliation Country: Not reported Not reported Affiliation Zip:

Affiliation Phone:

HWTS:

Name: WESTON FAMILY TRUST Address: 510 LA COSTA AVENUE

Address 2: Not reported

City,State,Zip: ENCINITAS, CA 92024 EPA ID: CAC002897558 Inactive Date: 05/18/2017 Create Date: 02/15/2017 Last Act Date: 05/18/2017 Mailing Name: Not reported

Mailing Address: P.O. BOX 234293 Mailing Address 2: Not reported Mailing City, State, Zip:

ENCINITAS, CA 92024

Owner Name: WESTON FAMILY TRUST C/O DAVID MEYER

Owner Address: 510 LA COSTA AVENUE

Owner Address 2: Not reported

Owner City, State, Zip: **ENCINITAS, CA 92024** DAVID MEYER Contact Name: Contact Address: P.O. BOX 234293 Contact Address 2: Not reported

ENCINITAS, CA 92024 City, State, Zip:

15 **OLYMPUS ROAD BURNSITE** SSE **600 BLK OLYMPUS ROAD** 1/4-1/2

LEUCADIA (IN ENCINITAS), CA 92024

0.336 mi. 1775 ft.

Relative: SWF/LF (SWIS):

Lower **OLYMPUS ROAD BURNSITE** Name: 600 BLK OLYMPUS ROAD Address: Actual:

142 ft. City, State, Zip: LEUCADIA (IN ENCINITAS), CA 92024

> Region: STATE Facility ID: 37-CR-0061 SWIS Number: 37-CR-0061

Point of Contact: Abel Martinez-Centeno

Is Archived: No Is Closed Illegal Abandoned: Yes Is Site Inert Debris Engineered Fill: No Is Financial Assurances Responsible: No

Absorbed On: Not reported Operational Status: Closed Absorbed By: Not reported Closed Illegal Abandoned Category: C1

Not reported EPA Federal Registry ID: ARB District: San Diego SWRCB Region: San Diego

Local Government: San Diego County (Unincorporated) S109821572

N/A

SWF/LF

CERS

Distance
Elevation Site Database(s)

OLYMPUS ROAD BURNSITE (Continued)

S109821572

EDR ID Number

EPA ID Number

Reporting Agency Legal Name: County of San Diego

Reporting Agency Department: Department of Environmental Health

Enforcing Agency Legal Name: County of San Diego

Enforcing Agency Department: Department of Environmental Health

Regulation Status: Pre-regulation

Activity:

SWIS Number: 37-CR-0061

Site Name: Olympus Road Burnsite
Activity: Solid Waste Disposal Site

Activity Is Archived: No

Category: Disposal

Activity Classification: Solid Waste Disposal Site WDR Number: Not reported

WDR Landfill Class: Not reported Cease Operation: Not reported Cease Operation Type: Not reported Inspection Frequency: None Throughput: Not reported Throughput Units: Not reported Remaining Capacity: Not reported Remaining Capacity Date: Not reported

Capacity: Not reported Capacity Units: Not reported

Total Acreage: 0
Disposal Acreage: 0

Permitted Elevation:
Permitted Elevation Type:
Permitted Depth:
Permitted Depth:
Permitted Depth Type:
Not reported
Not reported
Not reported

Point of Contact: Abel Martinez-Centeno

Site Operational Status: Closed
Site Regulatory Status: Pre-regulation

Site Is Archived: No Is Closed Illegal Abandoned: Yes Is Site Inert Debris Engineered Fill: No Is Financial Assurances Responsible: No

Absorbed On: Not reported Absorbed By: Not reported

Closed Illegal Abandoned Category: C1

EPA Federal Registry ID:

County:

ARB District:

Sun Diego
SWRCB Region:

Sun Diego
Sun Diego

Local Government: San Diego County (Unincorporated)

Street Address: 600 Blk Olympus Road City: Leucadia (In Encinitas)

State: CA ZIP Code: 92024

Reporting Agency Legal Name: County of San Diego

Reporting Agency Department: Department of Environmental Health

Enforcing Agency Legal Name: County of San Diego

Enforcing Agency Department: Department of Environmental Health

CERS:

Name: OLYMPUS ROAD BURNSITE

Direction Distance

Elevation Site Database(s) EPA ID Number

OLYMPUS ROAD BURNSITE (Continued)

S109821572

S121475965

N/A

CPS-SLIC

CERS

EDR ID Number

Address: 600 BLK OLYMPUS ROAD
City,State,Zip: LEUCADIA (IN ENCINITAS), CA

Site ID: 510664 CERS ID: 37-CR-0061

CERS Description: Solid Waste and Recycle Sites

16 COCA COLA BOTTLING TRUCK SPILL NW NONE HWY I5 NORTH OF LA COSTA EXIT,

1/4-1/2 CARLSBAD, CA 92011

0.372 mi. 1966 ft.

Relative: CPS-SLIC: Lower Name:

 Lower
 Name:
 COCA COLA BOTTLING TRUCK SPILL

 Actual:
 Address:
 NONE HWY I5 NORTH OF LA COSTA EXIT,

68 ft. City,State,Zip: CARLSBAD, CA 92011

Region: STATE

Facility Status: Completed - Case Closed

 Status Date:
 07/19/2017

 Global Id:
 SLT19742840

Lead Agency: SAN DIEGO COUNTY LOP

 Lead Agency Case Number:
 H39722-001

 Latitude:
 33.0857167353842

 Longitude:
 -117.300939559937

 Case Type:
 Cleanup Program Site

Case Worker: JC

Local Agency: SAN DIEGO COUNTY LOP

RB Case Number: Not reported
File Location: Local Agency
Potential Media Affected: Not reported
Potential Contaminants of Concern: Not reported

Site History: The case involves a release of diesel fuel from a tractor trailer

owned by Coca Cola Company of Southern California that veered off Highway 5 in Carlsbad, and crashed on the embankment beside Highway

5. The location was about 200 feet from the edge of Batiquitos

Lagoon. Two saddle tanks of about 70 gallons each lost their contents of diesel fuel. A Notice was issued to Coca Cola Company to clean up the impacted soil so that diesel concentrations were less than 1,000 ppm in soil. A clean-up company excavated about 20 yards of contaminated soil and hauled it away. Two soil samples were collected about a foot below finish grade of the excavation. The estimated amount of soil excavated for disposal and recycling is approximately 37 tons. The soil was sent to Filter Recycling in Rialto, CA. A

Voluntary Assistance Program (VAP) application was submitted to DEH on February 19. 2008 and case H39722-001 was opened. Even though an official report was never submitted documenting the clean-up, the

data submitted demonstrates that diesel contamination was removed to acceptable levels. Provided that the information presented to DEH was complete, accurate, and representative of existing site conditions, this agency concurs that the cleanup goals established for the

subject site have been met.

Click here to access the California GeoTracker records for this facility:

CERS:

Name: COCA COLA BOTTLING TRUCK SPILL
Address: NONE HWY I5 NORTH OF LA COSTA EXIT,

Direction Distance

EDR ID Number Elevation Site Database(s) **EPA ID Number**

COCA COLA BOTTLING TRUCK SPILL (Continued)

City, State, Zip: CARLSBAD, CA 92011

Site ID: 257298 CERS ID: SLT19742840 **CERS** Description: Cleanup Program Site

Affiliation:

Affiliation Type Desc: Local Agency Caseworker

JAMES CLAY - SAN DIEGO COUNTY LOP Entity Name:

Entity Title: Not reported Affiliation Address: P.O. Box 129261 Affiliation City: San Diego Affiliation State: CA Affiliation Country: Not reported Affiliation Zip: Not reported

Affiliation Phone:

S107619741 E17 **BARRETT AMERICAN** LUST

BARRETT AMERICAN

WNW 236 ANDREW AV SAN DIEGO CO. SAM N/A

1/4-1/2 **ENCINITAS, CA 92024** Cortese

SAN DIEGO CO LOP 0.452 mi.

2389 ft. Site 1 of 2 in cluster E

LUST: Relative: Lower Name:

Address: 236 ANDREW AV Actual: City, State, Zip: ENCINITAS, CA 92024 76 ft. SAN DIEGO COUNTY LOP Lead Agency:

Case Type: LUST Cleanup Site

Geo Track: http://geotracker.waterboards.ca.gov/profile_report.asp?global_id=T06019729886

Global Id: T06019729886 Latitude: 33.082392 Longitude: -117.30424

Completed - Case Closed Status:

05/04/2006 Status Date: Case Worker: ΕM RB Case Number: Not reported

SAN DIEGO COUNTY LOP Local Agency:

File Location: Local Agency Local Case Number: 199128-001 Potential Media Affect: Soil Potential Contaminants of Concern: Diesel Site History: Not reported

LUST:

T06019729886 Global Id:

Contact Type: Local Agency Caseworker

EWAN MOFFAT Contact Name:

Organization Name: SAN DIEGO COUNTY LOP

Address: P.O. Box 129261 San Diego City:

Email: ewan.moffat@sdcounty.ca.gov

Phone Number: Not reported

LUST:

Global Id: T06019729886 Action Type: Other 06/07/2005 Date:

S121475965

Direction Distance

Elevation Site Database(s) EPA ID Number

BARRETT AMERICAN (Continued)

S107619741

EDR ID Number

Action: Leak Began

 Global Id:
 T06019729886

 Action Type:
 Other

 Date:
 08/04/2005

 Action:
 Leak Reported

 Global Id:
 T06019729886

 Action Type:
 ENFORCEMENT

 Date:
 08/05/2005

Action: Notice of Responsibility

 Global Id:
 T06019729886

 Action Type:
 Other

 Date:
 06/07/2005

 Action:
 Leak Stopped

 Global Id:
 T06019729886

 Action Type:
 ENFORCEMENT

 Date:
 05/04/2006

Action: Closure/No Further Action Letter

 Global Id:
 T06019729886

 Action Type:
 Other

 Date:
 06/07/2005

 Action:
 Leak Discovery

LUST:

Global Id: T06019729886

Status: Open - Case Begin Date

Status Date: 06/07/2005

Global Id: T06019729886

Status: Completed - Case Closed

Status Date: 05/04/2006

SAN DIEGO CO. SAM:

Name: BARRETT AMERICAN Address: 236 ANDREW AV City,State,Zip: ENCINITAS, CA 92024

Case Number: 226452

Agency: DEH Site Assessment & Mitigation

Funding: LOP - Federal Fund

Facility Type: Soils Only
Facility Status: Closed Case
Date: 5/4/2006
Date Began: 6/7/2005

CORTESE:

Name: BARRETT AMERICAN Address: 236 ANDREW AV City,State,Zip: ENCINITAS, CA 92024

Region: CORTESE
Envirostor Id: Not reported
Global ID: T06019729886

Direction Distance

Elevation Site Database(s) EPA ID Number

BARRETT AMERICAN (Continued)

S107619741

EDR ID Number

Site/Facility Type: LUST CLEANUP SITE

Cleanup Status: COMPLETED - CASE CLOSED

Status Date: Not reported Site Code: Not reported Latitude: Not reported Longitude: Not reported Owner: Not reported Enf Type: Not reported Swat R: Not reported Flag: active Order No: Not reported Not reported Waste Discharge System No: Not reported Effective Date: Region 2: Not reported WID Id: Not reported Not reported Solid Waste Id No: Waste Management Uit Name: Not reported File Name: Active Open

SAN DIEGO CO LOP:

 Name:
 BARRETT AMERICAN

 Address:
 236 ANDREW AVE

 City,State,Zip:
 ENCINITAS, CA 92024

 Record ID:
 DEH2005-LSAM-199128-001

 Record Status:
 Completed

 Opened Date:
 08/04/2005

 Parcel Number:
 216-052-09-00

Case Type: LOP - Local Oversight Program Historical Name: BARRETT AMERICAN

SWRCB Global ID: T06019729886
Funding: F - LOP Federal Fund

Lead Agency: DEH/SAM Lead Agency Date: 08/04/2005 Census Tract: Not reported Community: Not reported Jurisdiction: Not reported Watershed Basin Number: Not reported Water Purveyor: Not reported Not reported Fire Agency: Latitude: Not reported Longitude: Not reported X MapCoord: Not reported Y MapCoord: Not reported

CERS:

Name: BARRETT AMERICAN Address: 236 ANDREW AV City,State,Zip: ENCINITAS, CA 92024

 Site ID:
 226498

 CERS ID:
 T06019729886

CERS Description: Leaking Underground Storage Tank Cleanup Site

Affiliation:

Affiliation Type Desc: Local Agency Caseworker

Entity Name: EWAN MOFFAT - SAN DIEGO COUNTY LOP

Entity Title: Not reported
Affiliation Address: P.O. Box 129261

Direction Distance

Distance Elevation Site EDR ID Number

EDR ID Number

EPA ID Number

BARRETT AMERICAN (Continued)

S107619741

Affiliation City: San Diego
Affiliation State: CA
Affiliation Country: Not reported
Affiliation Zip: Not reported

Affiliation Phone: ,

E18 EATON BEACH ESTATES, INC. SAN DIEGO CO. SAM S104761204

WNW 224 ANDREW AV CPS-SLIC N/A

1/4-1/2 ENCINITAS, CA 92024 San Diego Co. HMMD

0.467 mi. 2467 ft. Site 2 of 2 in cluster E CERS

Relative: SAN DIEGO CO. SAM:

Lower Name: EATON BEACH ESTATES, INC.

Actual: Address: 224 ANDREW AV 74 ft. City,State,Zip: ENCINITAS, CA 92024

Case Number: H99138-001

Agency: DEH Site Assessment & Mitigation

Funding:Private - VAPFacility Type:Soils OnlyFacility Status:Closed CaseDate:9/6/2006Date Began:3/15/2005

CPS-SLIC:

Name: EATON BEACH ESTATES, INC.

Address: 224 ANDREW AV
City, State, Zip: ENCINITAS, CA 92024

Region: STATE

Facility Status: Completed - Case Closed

 Status Date:
 09/06/2006

 Global Id:
 T06019755099

Lead Agency: SAN DIEGO COUNTY LOP

 Lead Agency Case Number:
 H99138-001

 Latitude:
 33.082185

 Longitude:
 -117.304957

Case Type: Cleanup Program Site

Case Worker: Not reported Local Agency: Not reported RB Case Number: Not reported File Location: Local Agency

Potential Media Affected: Soil

Potential Contaminants of Concern: Not reported Site History: Not reported

Click here to access the California GeoTracker records for this facility:

HMMD SAN DIEGO:

Name: HAGEN-RENAKER
Address: 224 ANDREW AV
City,State,Zip: ENCINITAS, CA 92024

 Permit Number:
 199138

 Business Type:
 6HKAG

 EPA Id Number:
 Not reported

 APN:
 216-052-10-00

 Last HMMD Inspection:
 07/12/1989

Direction Distance

Elevation Site Database(s) EPA ID Number

EATON BEACH ESTATES, INC. (Continued)

S104761204

EDR ID Number

Facility Telephone: 619-753-1495
Permit Status: INAC
Permit Expiration: 07/12/1989
Date Last Updated: 11/02/2012
Facility Owner: JOHN RENAKER
Facility Mailing Address: 351 UNION ST
Facility Mailing City: ENCINITAS

Facility Mailing State: CA

Facility Mailing Zip: 92024-2640 UST Owner: Not reported Handle Regulated Hazmat: Not reported Own Or Operate UST: Not reported Subject To APSA: Not reported Generate Haz Waste: Not reported Not reported Treat Haz Waste: Generate Medical Waste: Not reported

CIWQS:

Name: EATON BEACH ESTATES
Address: 224 ANDREW AVENUE
City,State,Zip: LEUCADIA, CA 92024

Agency: Shea Homes Limited Partnership

Agency Address: 9990 Mesa Rim Road Suite 200, San Diego, CA 92121

Place/Project Type: Construction - Residential

SIC/NAICS: Not reported

Region: 9

Program: CONSTW
Regulatory Measure Status: Terminated

Regulatory Measure Type: Storm water construction

Order Number: 2009-0009-DWQ WDID: 9 37C368212 NPDES Number: CAS000002 Adoption Date: Not reported 11/12/2013 Effective Date: Termination Date: 03/10/2016 Expiration/Review Date: Not reported Design Flow: Not reported Major/Minor: Not reported Complexity: Not reported TTWQ: Not reported

Enforcement Actions within 5 years: 0
Violations within 5 years: 0
Latitude: 33.08219
Longitude: -117.30496

CERS:

Name: EATON BEACH ESTATES, INC.

Address: 224 ANDREW AV
City,State,Zip: ENCINITAS, CA 92024

 Site ID:
 209825

 CERS ID:
 T06019755099

 CERS Description:
 Cleanup Program Site

Count: 1 records. ORPHAN SUMMARY

City	EDR ID	Site Name	Site Address	Zip	Database(s)
CARLSBAD	S109348922		0 HWY I5 NORTH OF LA COSTA EXI	92011	SAN DIEGO CO. SAM

To maintain currency of the following federal and state databases, EDR contacts the appropriate governmental agency on a monthly or quarterly basis, as required.

Number of Days to Update: Provides confirmation that EDR is reporting records that have been updated within 90 days from the date the government agency made the information available to the public.

STANDARD ENVIRONMENTAL RECORDS

Lists of Federal NPL (Superfund) sites

NPL: National Priority List

National Priorities List (Superfund). The NPL is a subset of CERCLIS and identifies over 1,200 sites for priority cleanup under the Superfund Program. NPL sites may encompass relatively large areas. As such, EDR provides polygon coverage for over 1,000 NPL site boundaries produced by EPA's Environmental Photographic Interpretation Center (EPIC) and regional EPA offices.

Date of Government Version: 10/20/2021 Source: EPA
Date Data Arrived at EDR: 11/05/2021 Telephone: N/A

Date Made Active in Reports: 11/29/2021 Last EDR Contact: 01/13/2022

Number of Days to Update: 24 Next Scheduled EDR Contact: 04/11/2022
Data Release Frequency: Quarterly

NPL Site Boundaries

Sources

EPA's Environmental Photographic Interpretation Center (EPIC)

Telephone: 202-564-7333

EPA Region 1 EPA Region 6

Telephone 617-918-1143 Telephone: 214-655-6659

EPA Region 3 EPA Region 7

Telephone 215-814-5418 Telephone: 913-551-7247

EPA Region 4 EPA Region 8

Telephone 404-562-8033 Telephone: 303-312-6774

EPA Region 5 EPA Region 9

Telephone 312-886-6686 Telephone: 415-947-4246

EPA Region 10

Telephone 206-553-8665

Proposed NPL: Proposed National Priority List Sites

A site that has been proposed for listing on the National Priorities List through the issuance of a proposed rule in the Federal Register. EPA then accepts public comments on the site, responds to the comments, and places on the NPL those sites that continue to meet the requirements for listing.

Date of Government Version: 10/20/2021 Source: EPA
Date Data Arrived at EDR: 11/05/2021 Telephone: N/A

Date Made Active in Reports: 11/29/2021 Last EDR Contact: 01/13/2022

Next Scheduled EDR Contact: 04/11/2022
Data Release Frequency: Quarterly

NPL LIENS: Federal Superfund Liens

Number of Days to Update: 24

Federal Superfund Liens. Under the authority granted the USEPA by CERCLA of 1980, the USEPA has the authority to file liens against real property in order to recover remedial action expenditures or when the property owner received notification of potential liability. USEPA compiles a listing of filed notices of Superfund Liens.

Date of Government Version: 10/15/1991 Date Data Arrived at EDR: 02/02/1994 Date Made Active in Reports: 03/30/1994

Number of Days to Update: 56

Source: EPA

Telephone: 202-564-4267 Last EDR Contact: 08/15/2011

Next Scheduled EDR Contact: 11/28/2011 Data Release Frequency: No Update Planned

Lists of Federal Delisted NPL sites

Delisted NPL: National Priority List Deletions

The National Oil and Hazardous Substances Pollution Contingency Plan (NCP) establishes the criteria that the EPA uses to delete sites from the NPL. In accordance with 40 CFR 300.425.(e), sites may be deleted from the NPL where no further response is appropriate.

Date of Government Version: 10/20/2021 Date Data Arrived at EDR: 11/05/2021 Date Made Active in Reports: 11/29/2021

Number of Days to Update: 24

Source: EPA Telephone: N/A

Last EDR Contact: 01/13/2022

Next Scheduled EDR Contact: 04/11/2022 Data Release Frequency: Quarterly

Lists of Federal sites subject to CERCLA removals and CERCLA orders

FEDERAL FACILITY: Federal Facility Site Information listing

A listing of National Priority List (NPL) and Base Realignment and Closure (BRAC) sites found in the Comprehensive Environmental Response, Compensation and Liability Information System (CERCLIS) Database where EPA Federal Facilities Restoration and Reuse Office is involved in cleanup activities.

Date of Government Version: 05/25/2021 Date Data Arrived at EDR: 06/24/2021 Date Made Active in Reports: 09/20/2021

Number of Days to Update: 88

Source: Environmental Protection Agency Telephone: 703-603-8704

Last EDR Contact: 12/29/2021

Next Scheduled EDR Contact: 04/11/2022 Data Release Frequency: Varies

SEMS: Superfund Enterprise Management System

SEMS (Superfund Enterprise Management System) tracks hazardous waste sites, potentially hazardous waste sites, and remedial activities performed in support of EPA's Superfund Program across the United States. The list was formerly know as CERCLIS, renamed to SEMS by the EPA in 2015. The list contains data on potentially hazardous waste sites that have been reported to the USEPA by states, municipalities, private companies and private persons, pursuant to Section 103 of the Comprehensive Environmental Response, Compensation, and Liability Act (CERCLA). This dataset also contains sites which are either proposed to or on the National Priorities List (NPL) and the sites which are in the screening and assessment phase for possible inclusion on the NPL.

Date of Government Version: 10/20/2021 Date Data Arrived at EDR: 11/05/2021 Date Made Active in Reports: 11/29/2021

Number of Days to Update: 24

Source: EPA

Telephone: 800-424-9346 Last EDR Contact: 01/13/2022

Next Scheduled EDR Contact: 04/25/2022 Data Release Frequency: Quarterly

Lists of Federal CERCLA sites with NFRAP

SEMS-ARCHIVE: Superfund Enterprise Management System Archive

SEMS-ARCHIVE (Superfund Enterprise Management System Archive) tracks sites that have no further interest under the Federal Superfund Program based on available information. The list was formerly known as the CERCLIS-NFRAP, renamed to SEMS ARCHIVE by the EPA in 2015. EPA may perform a minimal level of assessment work at a site while it is archived if site conditions change and/or new information becomes available. Archived sites have been removed and archived from the inventory of SEMS sites. Archived status indicates that, to the best of EPA's knowledge, assessment at a site has been completed and that EPA has determined no further steps will be taken to list the site on the National Priorities List (NPL), unless information indicates this decision was not appropriate or other considerations require a recommendation for listing at a later time. The decision does not necessarily mean that there is no hazard associated with a given site; it only means that based upon available information, the location is not judged to be potential NPL site.

Date of Government Version: 10/20/2021 Date Data Arrived at EDR: 11/05/2021 Date Made Active in Reports: 11/29/2021

Number of Days to Update: 24

Source: EPA

Telephone: 800-424-9346 Last EDR Contact: 01/13/2022

Next Scheduled EDR Contact: 04/25/2022 Data Release Frequency: Quarterly

Lists of Federal RCRA facilities undergoing Corrective Action

CORRACTS: Corrective Action Report

CORRACTS identifies hazardous waste handlers with RCRA corrective action activity.

Date of Government Version: 09/13/2021 Date Data Arrived at EDR: 09/15/2021 Date Made Active in Reports: 10/12/2021

Number of Days to Update: 27

Source: EPA

Telephone: 800-424-9346 Last EDR Contact: 12/17/2021

Next Scheduled EDR Contact: 04/04/2022 Data Release Frequency: Quarterly

Lists of Federal RCRA TSD facilities

RCRA-TSDF: RCRA - Treatment, Storage and Disposal

RCRAInfo is EPA's comprehensive information system, providing access to data supporting the Resource Conservation and Recovery Act (RCRA) of 1976 and the Hazardous and Solid Waste Amendments (HSWA) of 1984. The database includes selective information on sites which generate, transport, store, treat and/or dispose of hazardous waste as defined by the Resource Conservation and Recovery Act (RCRA). Transporters are individuals or entities that move hazardous waste from the generator offsite to a facility that can recycle, treat, store, or dispose of the waste. TSDFs treat, store, or dispose of the waste.

Date of Government Version: 09/13/2021 Date Data Arrived at EDR: 09/15/2021 Date Made Active in Reports: 10/12/2021

Number of Days to Update: 27

Source: Environmental Protection Agency

Telephone: (415) 495-8895 Last EDR Contact: 12/17/2021

Next Scheduled EDR Contact: 04/04/2022 Data Release Frequency: Quarterly

Lists of Federal RCRA generators

RCRA-LQG: RCRA - Large Quantity Generators

RCRAInfo is EPA's comprehensive information system, providing access to data supporting the Resource Conservation and Recovery Act (RCRA) of 1976 and the Hazardous and Solid Waste Amendments (HSWA) of 1984. The database includes selective information on sites which generate, transport, store, treat and/or dispose of hazardous waste as defined by the Resource Conservation and Recovery Act (RCRA). Large quantity generators (LQGs) generate over 1,000 kilograms (kg) of hazardous waste, or over 1 kg of acutely hazardous waste per month.

Date of Government Version: 09/13/2021 Date Data Arrived at EDR: 09/15/2021 Date Made Active in Reports: 10/12/2021

Number of Days to Update: 27

Source: Environmental Protection Agency

Telephone: (415) 495-8895 Last EDR Contact: 12/17/2021

Next Scheduled EDR Contact: 04/04/2022 Data Release Frequency: Quarterly

RCRA-SQG: RCRA - Small Quantity Generators

RCRAInfo is EPA's comprehensive information system, providing access to data supporting the Resource Conservation and Recovery Act (RCRA) of 1976 and the Hazardous and Solid Waste Amendments (HSWA) of 1984. The database includes selective information on sites which generate, transport, store, treat and/or dispose of hazardous waste as defined by the Resource Conservation and Recovery Act (RCRA). Small quantity generators (SQGs) generate between 100 kg and 1,000 kg of hazardous waste per month.

Date of Government Version: 09/13/2021 Date Data Arrived at EDR: 09/15/2021 Date Made Active in Reports: 10/12/2021

Number of Days to Update: 27

Source: Environmental Protection Agency

Telephone: (415) 495-8895 Last EDR Contact: 12/17/2021

Next Scheduled EDR Contact: 04/04/2022 Data Release Frequency: Quarterly

RCRA-VSQG: RCRA - Very Small Quantity Generators (Formerly Conditionally Exempt Small Quantity Generators)
RCRAInfo is EPA's comprehensive information system, providing access to data supporting the Resource Conservation
and Recovery Act (RCRA) of 1976 and the Hazardous and Solid Waste Amendments (HSWA) of 1984. The database
includes selective information on sites which generate, transport, store, treat and/or dispose of hazardous waste
as defined by the Resource Conservation and Recovery Act (RCRA). Very small quantity generators (VSQGs) generate
less than 100 kg of hazardous waste, or less than 1 kg of acutely hazardous waste per month.

Date of Government Version: 09/13/2021 Date Data Arrived at EDR: 09/15/2021 Date Made Active in Reports: 10/12/2021

Number of Days to Update: 27

Source: Environmental Protection Agency

Telephone: (415) 495-8895 Last EDR Contact: 12/17/2021

Next Scheduled EDR Contact: 04/04/2022 Data Release Frequency: Quarterly

Federal institutional controls / engineering controls registries

LUCIS: Land Use Control Information System

LUCIS contains records of land use control information pertaining to the former Navy Base Realignment and Closure properties.

Date of Government Version: 07/12/2021 Date Data Arrived at EDR: 08/06/2021 Date Made Active in Reports: 10/22/2021

Number of Days to Update: 77

Source: Department of the Navy Telephone: 843-820-7326 Last EDR Contact: 11/08/2021

Next Scheduled EDR Contact: 02/21/2022 Data Release Frequency: Varies

US ENG CONTROLS: Engineering Controls Sites List

A listing of sites with engineering controls in place. Engineering controls include various forms of caps, building foundations, liners, and treatment methods to create pathway elimination for regulated substances to enter environmental media or effect human health.

Date of Government Version: 08/23/2021 Date Data Arrived at EDR: 08/23/2021 Date Made Active in Reports: 11/12/2021

Number of Days to Update: 81

Source: Environmental Protection Agency

Telephone: 703-603-0695 Last EDR Contact: 11/18/2021

Next Scheduled EDR Contact: 03/07/2022 Data Release Frequency: Varies

US INST CONTROLS: Institutional Controls Sites List

A listing of sites with institutional controls in place. Institutional controls include administrative measures, such as groundwater use restrictions, construction restrictions, property use restrictions, and post remediation care requirements intended to prevent exposure to contaminants remaining on site. Deed restrictions are generally required as part of the institutional controls.

Date of Government Version: 08/23/2021 Date Data Arrived at EDR: 08/23/2021 Date Made Active in Reports: 11/12/2021

Number of Days to Update: 81

Source: Environmental Protection Agency

Telephone: 703-603-0695 Last EDR Contact: 11/19/2021

Next Scheduled EDR Contact: 03/07/2022

Data Release Frequency: Varies

Federal ERNS list

ERNS: Emergency Response Notification System

Emergency Response Notification System. ERNS records and stores information on reported releases of oil and hazardous substances.

Date of Government Version: 09/13/2021 Date Data Arrived at EDR: 09/21/2021 Date Made Active in Reports: 12/15/2021

Number of Days to Update: 85

Source: National Response Center, United States Coast Guard

Telephone: 202-267-2180 Last EDR Contact: 12/16/2021

Next Scheduled EDR Contact: 04/04/2022 Data Release Frequency: Quarterly

Lists of state- and tribal (Superfund) equivalent sites

RESPONSE: State Response Sites

Identifies confirmed release sites where DTSC is involved in remediation, either in a lead or oversight capacity.

These confirmed release sites are generally high-priority and high potential risk.

Date of Government Version: 10/25/2021
Date Data Arrived at EDR: 10/26/2021
Date Made Active in Reports: 01/14/2022

Number of Days to Update: 80

Source: Department of Toxic Substances Control

Telephone: 916-323-3400 Last EDR Contact: 01/25/2022

Next Scheduled EDR Contact: 05/09/2022 Data Release Frequency: Quarterly

Lists of state- and tribal hazardous waste facilities

ENVIROSTOR: EnviroStor Database

The Department of Toxic Substances Control's (DTSC's) Site Mitigation and Brownfields Reuse Program's (SMBRP's) EnviroStor database identifes sites that have known contamination or sites for which there may be reasons to investigate further. The database includes the following site types: Federal Superfund sites (National Priorities List (NPL)); State Response, including Military Facilities and State Superfund; Voluntary Cleanup; and School sites. EnviroStor provides similar information to the information that was available in CalSites, and provides additional site information, including, but not limited to, identification of formerly-contaminated properties that have been released for reuse, properties where environmental deed restrictions have been recorded to prevent inappropriate land uses, and risk characterization information that is used to assess potential impacts to public health and the environment at contaminated sites.

Date of Government Version: 10/25/2021 Date Data Arrived at EDR: 10/26/2021 Date Made Active in Reports: 01/14/2022

Number of Days to Update: 80

Source: Department of Toxic Substances Control

Telephone: 916-323-3400 Last EDR Contact: 01/25/2022

Next Scheduled EDR Contact: 05/09/2022 Data Release Frequency: Quarterly

Lists of state and tribal landfills and solid waste disposal facilities

SWF/LF (SWIS): Solid Waste Information System

Active, Closed and Inactive Landfills. SWF/LF records typically contain an inventory of solid waste disposal facilities or landfills. These may be active or inactive facilities or open dumps that failed to meet RCRA Section 4004 criteria for solid waste landfills or disposal sites.

Date of Government Version: 11/08/2021 Date Data Arrived at EDR: 11/09/2021 Date Made Active in Reports: 01/28/2022

Number of Days to Update: 80

Source: Department of Resources Recycling and Recovery

Telephone: 916-341-6320 Last EDR Contact: 11/09/2021

Next Scheduled EDR Contact: 02/21/2022 Data Release Frequency: Quarterly

Lists of state and tribal leaking storage tanks

LUST: Leaking Underground Fuel Tank Report (GEOTRACKER)

Leaking Underground Storage Tank (LUST) Sites included in GeoTracker. GeoTracker is the Water Boards data management system for sites that impact, or have the potential to impact, water quality in California, with emphasis on groundwater.

Date of Government Version: 09/07/2021 Date Data Arrived at EDR: 09/07/2021 Date Made Active in Reports: 11/29/2021

Number of Days to Update: 83

Source: State Water Resources Control Board

Telephone: see region list Last EDR Contact: 12/07/2021

Next Scheduled EDR Contact: 03/21/2022 Data Release Frequency: Quarterly

LUST REG 6L: Leaking Underground Storage Tank Case Listing

For more current information, please refer to the State Water Resources Control Board's LUST database.

Date of Government Version: 09/09/2003 Date Data Arrived at EDR: 09/10/2003 Date Made Active in Reports: 10/07/2003

Number of Days to Update: 27

Source: California Regional Water Quality Control Board Lahontan Region (6)

Telephone: 530-542-5572 Last EDR Contact: 09/12/2011

Next Scheduled EDR Contact: 12/26/2011 Data Release Frequency: No Update Planned

LUST REG 1: Active Toxic Site Investigation

Del Norte, Humboldt, Lake, Mendocino, Modoc, Siskiyou, Sonoma, Trinity counties. For more current information, please refer to the State Water Resources Control Board's LUST database.

Date of Government Version: 02/01/2001 Date Data Arrived at EDR: 02/28/2001 Date Made Active in Reports: 03/29/2001

Number of Days to Update: 29

Source: California Regional Water Quality Control Board North Coast (1)

Telephone: 707-570-3769 Last EDR Contact: 08/01/2011

Next Scheduled EDR Contact: 11/14/2011 Data Release Frequency: No Update Planned

LUST REG 2: Fuel Leak List

Leaking Underground Storage Tank locations. Alameda, Contra Costa, Marin, Napa, San Francisco, San Mateo, Santa

Clara, Solano, Sonoma counties.

Date of Government Version: 09/30/2004 Date Data Arrived at EDR: 10/20/2004 Date Made Active in Reports: 11/19/2004

Number of Days to Update: 30

Source: California Regional Water Quality Control Board San Francisco Bay Region (2)

Telephone: 510-622-2433 Last EDR Contact: 09/19/2011

Next Scheduled EDR Contact: 01/02/2012 Data Release Frequency: No Update Planned

LUST REG 8: Leaking Underground Storage Tanks

California Regional Water Quality Control Board Santa Ana Region (8). For more current information, please refer to the State Water Resources Control Board's LUST database.

Date of Government Version: 02/14/2005 Date Data Arrived at EDR: 02/15/2005 Date Made Active in Reports: 03/28/2005

Number of Days to Update: 41

Source: California Regional Water Quality Control Board Santa Ana Region (8)

Telephone: 909-782-4496 Last EDR Contact: 08/15/2011

Next Scheduled EDR Contact: 11/28/2011 Data Release Frequency: No Update Planned

LUST REG 7: Leaking Underground Storage Tank Case Listing

Leaking Underground Storage Tank locations. Imperial, Riverside, San Diego, Santa Barbara counties.

Date of Government Version: 02/26/2004 Date Data Arrived at EDR: 02/26/2004 Date Made Active in Reports: 03/24/2004

Number of Days to Update: 27

Source: California Regional Water Quality Control Board Colorado River Basin Region (7)

Telephone: 760-776-8943 Last EDR Contact: 08/01/2011

Next Scheduled EDR Contact: 11/14/2011 Data Release Frequency: No Update Planned

LUST REG 6V: Leaking Underground Storage Tank Case Listing

Leaking Underground Storage Tank locations. Inyo, Kern, Los Angeles, Mono, San Bernardino counties.

Date of Government Version: 06/07/2005 Date Data Arrived at EDR: 06/07/2005 Date Made Active in Reports: 06/29/2005

Number of Days to Update: 22

Source: California Regional Water Quality Control Board Victorville Branch Office (6)

Telephone: 760-241-7365 Last EDR Contact: 09/12/2011

Next Scheduled EDR Contact: 12/26/2011 Data Release Frequency: No Update Planned

LUST REG 5: Leaking Underground Storage Tank Database

Leaking Underground Storage Tank locations. Alameda, Alpine, Amador, Butte, Colusa, Contra Costa, Calveras, El Dorado, Fresno, Glenn, Kern, Kings, Lake, Lassen, Madera, Mariposa, Merced, Modoc, Napa, Nevada, Placer, Plumas, Sacramento, San Joaquin, Shasta, Solano, Stanislaus, Sutter, Tehama, Tulare, Tuolumne, Yolo, Yuba counties.

Date of Government Version: 07/01/2008 Date Data Arrived at EDR: 07/22/2008 Date Made Active in Reports: 07/31/2008

Number of Days to Update: 9

Source: California Regional Water Quality Control Board Central Valley Region (5)

Telephone: 916-464-4834 Last EDR Contact: 07/01/2011

Next Scheduled EDR Contact: 10/17/2011 Data Release Frequency: No Update Planned

LUST REG 4: Underground Storage Tank Leak List

Los Angeles, Ventura counties. For more current information, please refer to the State Water Resources Control Board's LUST database.

Date of Government Version: 09/07/2004 Date Data Arrived at EDR: 09/07/2004 Date Made Active in Reports: 10/12/2004

Number of Days to Update: 35

Source: California Regional Water Quality Control Board Los Angeles Region (4)

Telephone: 213-576-6710 Last EDR Contact: 09/06/2011

Next Scheduled EDR Contact: 12/19/2011 Data Release Frequency: No Update Planned

LUST REG 3: Leaking Underground Storage Tank Database

Leaking Underground Storage Tank locations. Monterey, San Benito, San Luis Obispo, Santa Barbara, Santa Cruz counties.

Date of Government Version: 05/19/2003 Date Data Arrived at EDR: 05/19/2003 Date Made Active in Reports: 06/02/2003

Number of Days to Update: 14

Source: California Regional Water Quality Control Board Central Coast Region (3)

Telephone: 805-542-4786 Last EDR Contact: 07/18/2011

Next Scheduled EDR Contact: 10/31/2011 Data Release Frequency: No Update Planned

LUST REG 9: Leaking Underground Storage Tank Report

Orange, Riverside, San Diego counties. For more current information, please refer to the State Water Resources Control Board's LUST database.

Date of Government Version: 03/01/2001 Date Data Arrived at EDR: 04/23/2001 Date Made Active in Reports: 05/21/2001

Number of Days to Update: 28

Source: California Regional Water Quality Control Board San Diego Region (9)

Telephone: 858-637-5595 Last EDR Contact: 09/26/2011

Next Scheduled EDR Contact: 01/09/2012
Data Release Frequency: No Update Planned

INDIAN LUST R5: Leaking Underground Storage Tanks on Indian Land

Leaking underground storage tanks located on Indian Land in Michigan, Minnesota and Wisconsin.

Date of Government Version: 04/06/2021 Date Data Arrived at EDR: 06/11/2021 Date Made Active in Reports: 09/07/2021

Number of Days to Update: 88

Source: EPA, Region 5 Telephone: 312-886-7439 Last EDR Contact: 01/18/2022

Next Scheduled EDR Contact: 05/02/2022 Data Release Frequency: Varies

INDIAN LUST R8: Leaking Underground Storage Tanks on Indian Land

LUSTs on Indian land in Colorado, Montana, North Dakota, South Dakota, Utah and Wyoming.

Date of Government Version: 05/27/2021 Date Data Arrived at EDR: 06/11/2021 Date Made Active in Reports: 09/07/2021

Number of Days to Update: 88

Source: EPA Region 8 Telephone: 303-312-6271 Last EDR Contact: 01/18/2022

Next Scheduled EDR Contact: 05/02/2022 Data Release Frequency: Varies

INDIAN LUST R6: Leaking Underground Storage Tanks on Indian Land LUSTs on Indian land in New Mexico and Oklahoma.

Date of Government Version: 05/17/2021 Date Data Arrived at EDR: 06/11/2021 Date Made Active in Reports: 09/07/2021

Number of Days to Update: 88

Source: EPA Region 6 Telephone: 214-665-6597 Last EDR Contact: 01/18/2022

Next Scheduled EDR Contact: 05/02/2022 Data Release Frequency: Varies

INDIAN LUST R1: Leaking Underground Storage Tanks on Indian Land
A listing of leaking underground storage tank locations on Indian Land.

Date of Government Version: 04/28/2021 Date Data Arrived at EDR: 06/11/2021 Date Made Active in Reports: 09/07/2021

Number of Days to Update: 88

Source: EPA Region 1 Telephone: 617-918-1313 Last EDR Contact: 01/18/2022

Next Scheduled EDR Contact: 05/02/2022 Data Release Frequency: Varies

INDIAN LUST R4: Leaking Underground Storage Tanks on Indian Land LUSTs on Indian land in Florida, Mississippi and North Carolina.

Date of Government Version: 05/28/2021 Date Data Arrived at EDR: 06/22/2021 Date Made Active in Reports: 09/20/2021

Number of Days to Update: 90

Source: EPA Region 4 Telephone: 404-562-8677 Last EDR Contact: 01/18/2022

Next Scheduled EDR Contact: 05/02/2022 Data Release Frequency: Varies

INDIAN LUST R10: Leaking Underground Storage Tanks on Indian Land LUSTs on Indian land in Alaska, Idaho, Oregon and Washington.

Date of Government Version: 04/27/2021 Date Data Arrived at EDR: 06/11/2021 Date Made Active in Reports: 09/07/2021

Number of Days to Update: 88

Source: EPA Region 10 Telephone: 206-553-2857 Last EDR Contact: 01/18/2022

Next Scheduled EDR Contact: 05/02/2022 Data Release Frequency: Varies

INDIAN LUST R9: Leaking Underground Storage Tanks on Indian Land LUSTs on Indian land in Arizona, California, New Mexico and Nevada

Date of Government Version: 05/27/2021 Date Data Arrived at EDR: 06/11/2021 Date Made Active in Reports: 09/07/2021

Number of Days to Update: 88

Source: Environmental Protection Agency Telephone: 415-972-3372

Last EDR Contact: 01/18/2022

Next Scheduled EDR Contact: 05/02/2022 Data Release Frequency: Varies

INDIAN LUST R7: Leaking Underground Storage Tanks on Indian Land LUSTs on Indian land in Iowa, Kansas, and Nebraska

Date of Government Version: 06/01/2021 Date Data Arrived at EDR: 06/11/2021 Date Made Active in Reports: 09/07/2021

Number of Days to Update: 88

Source: EPA Region 7 Telephone: 913-551-7003 Last EDR Contact: 01/18/2022

Next Scheduled EDR Contact: 05/02/2022 Data Release Frequency: Varies

CPS-SLIC: Statewide SLIC Cases (GEOTRACKER)

Cleanup Program Sites (CPS; also known as Site Cleanups [SC] and formerly known as Spills, Leaks, Investigations, and Cleanups [SLIC] sites) included in GeoTracker. GeoTracker is the Water Boards data management system for sites that impact, or have the potential to impact, water quality in California, with emphasis on groundwater.

Date of Government Version: 09/07/2021 Date Data Arrived at EDR: 09/07/2021 Date Made Active in Reports: 11/29/2021

Number of Days to Update: 83

Source: State Water Resources Control Board Telephone: 866-480-1028

Last EDR Contact: 12/07/2021

Next Scheduled EDR Contact: 03/21/2022

Data Release Frequency: Varies

SLIC REG 1: Active Toxic Site Investigations

The SLIC (Spills, Leaks, Investigations and Cleanup) program is designed to protect and restore water quality

from spills, leaks, and similar discharges.

Date of Government Version: 04/03/2003 Date Data Arrived at EDR: 04/07/2003 Date Made Active in Reports: 04/25/2003

Number of Days to Update: 18

Source: California Regional Water Quality Control Board, North Coast Region (1)

Telephone: 707-576-2220 Last EDR Contact: 08/01/2011

Next Scheduled EDR Contact: 11/14/2011 Data Release Frequency: No Update Planned

SLIC REG 2: Spills, Leaks, Investigation & Cleanup Cost Recovery Listing

The SLIC (Spills, Leaks, Investigations and Cleanup) program is designed to protect and restore water quality

from spills, leaks, and similar discharges.

Date of Government Version: 09/30/2004 Date Data Arrived at EDR: 10/20/2004 Date Made Active in Reports: 11/19/2004

Number of Days to Update: 30

Source: Regional Water Quality Control Board San Francisco Bay Region (2)

Telephone: 510-286-0457 Last EDR Contact: 09/19/2011

Next Scheduled EDR Contact: 01/02/2012 Data Release Frequency: No Update Planned

SLIC REG 3: Spills, Leaks, Investigation & Cleanup Cost Recovery Listing

The SLIC (Spills, Leaks, Investigations and Cleanup) program is designed to protect and restore water quality

from spills, leaks, and similar discharges.

Date of Government Version: 05/18/2006 Date Data Arrived at EDR: 05/18/2006 Date Made Active in Reports: 06/15/2006

Number of Days to Update: 28

Source: California Regional Water Quality Control Board Central Coast Region (3)

Telephone: 805-549-3147 Last EDR Contact: 07/18/2011

Next Scheduled EDR Contact: 10/31/2011 Data Release Frequency: No Update Planned

SLIC REG 4: Spills, Leaks, Investigation & Cleanup Cost Recovery Listing

The SLIC (Spills, Leaks, Investigations and Cleanup) program is designed to protect and restore water quality

from spills, leaks, and similar discharges.

Date of Government Version: 11/17/2004 Date Data Arrived at EDR: 11/18/2004 Date Made Active in Reports: 01/04/2005

Number of Days to Update: 47

Source: Region Water Quality Control Board Los Angeles Region (4)

Telephone: 213-576-6600 Last EDR Contact: 07/01/2011

Next Scheduled EDR Contact: 10/17/2011
Data Release Frequency: No Update Planned

SLIC REG 5: Spills, Leaks, Investigation & Cleanup Cost Recovery Listing

The SLIC (Spills, Leaks, Investigations and Cleanup) program is designed to protect and restore water quality

from spills, leaks, and similar discharges.

Date of Government Version: 04/01/2005 Date Data Arrived at EDR: 04/05/2005 Date Made Active in Reports: 04/21/2005

Number of Days to Update: 16

Source: Regional Water Quality Control Board Central Valley Region (5)

Telephone: 916-464-3291 Last EDR Contact: 09/12/2011

Next Scheduled EDR Contact: 12/26/2011 Data Release Frequency: No Update Planned

SLIC REG 6V: Spills, Leaks, Investigation & Cleanup Cost Recovery Listing

The SLIC (Spills, Leaks, Investigations and Cleanup) program is designed to protect and restore water quality

from spills, leaks, and similar discharges.

Date of Government Version: 05/24/2005 Date Data Arrived at EDR: 05/25/2005 Date Made Active in Reports: 06/16/2005

Number of Days to Update: 22

Source: Regional Water Quality Control Board, Victorville Branch

Telephone: 619-241-6583 Last EDR Contact: 08/15/2011

Next Scheduled EDR Contact: 11/28/2011 Data Release Frequency: No Update Planned

SLIC REG 6L: SLIC Sites

The SLIC (Spills, Leaks, Investigations and Cleanup) program is designed to protect and restore water quality

from spills, leaks, and similar discharges.

Date of Government Version: 09/07/2004 Date Data Arrived at EDR: 09/07/2004 Date Made Active in Reports: 10/12/2004

Number of Days to Update: 35

Source: California Regional Water Quality Control Board, Lahontan Region

Telephone: 530-542-5574 Last EDR Contact: 08/15/2011

Next Scheduled EDR Contact: 11/28/2011 Data Release Frequency: No Update Planned

SLIC REG 7: SLIC List

The SLIC (Spills, Leaks, Investigations and Cleanup) program is designed to protect and restore water quality

from spills, leaks, and similar discharges.

Date of Government Version: 11/24/2004 Date Data Arrived at EDR: 11/29/2004 Date Made Active in Reports: 01/04/2005

Number of Days to Update: 36

Source: California Regional Quality Control Board, Colorado River Basin Region

Telephone: 760-346-7491 Last EDR Contact: 08/01/2011

Next Scheduled EDR Contact: 11/14/2011 Data Release Frequency: No Update Planned

SLIC REG 8: Spills, Leaks, Investigation & Cleanup Cost Recovery Listing

The SLIC (Spills, Leaks, Investigations and Cleanup) program is designed to protect and restore water quality

from spills, leaks, and similar discharges.

Date of Government Version: 04/03/2008 Date Data Arrived at EDR: 04/03/2008 Date Made Active in Reports: 04/14/2008

Number of Days to Update: 11

Source: California Region Water Quality Control Board Santa Ana Region (8)

Telephone: 951-782-3298 Last EDR Contact: 09/12/2011

Next Scheduled EDR Contact: 12/26/2011 Data Release Frequency: No Update Planned

SLIC REG 9: Spills, Leaks, Investigation & Cleanup Cost Recovery Listing

The SLIC (Spills, Leaks, Investigations and Cleanup) program is designed to protect and restore water quality

from spills, leaks, and similar discharges.

Date of Government Version: 09/10/2007 Date Data Arrived at EDR: 09/11/2007 Date Made Active in Reports: 09/28/2007

Number of Days to Update: 17

Source: California Regional Water Quality Control Board San Diego Region (9)

Telephone: 858-467-2980 Last EDR Contact: 08/08/2011

Next Scheduled EDR Contact: 11/21/2011
Data Release Frequency: No Update Planned

Lists of state and tribal registered storage tanks

FEMA UST: Underground Storage Tank Listing

A listing of all FEMA owned underground storage tanks.

Date of Government Version: 10/14/2021 Date Data Arrived at EDR: 11/05/2021 Date Made Active in Reports: 02/01/2022

Number of Days to Update: 88

Source: FEMA

Telephone: 202-646-5797 Last EDR Contact: 01/20/2022

Next Scheduled EDR Contact: 04/18/2022 Data Release Frequency: Varies

UST: Active UST Facilities

Active UST facilities gathered from the local regulatory agencies

Date of Government Version: 09/07/2021 Date Data Arrived at EDR: 09/07/2021 Date Made Active in Reports: 11/30/2021

Number of Days to Update: 84

Source: SWRCB Telephone: 916-341-5851 Last EDR Contact: 12/07/2021

Next Scheduled EDR Contact: 03/21/2022 Data Release Frequency: Semi-Annually

UST CLOSURE: Proposed Closure of Underground Storage Tank (UST) Cases

UST cases that are being considered for closure by either the State Water Resources Control Board or the Executive Director have been posted for a 60-day public comment period. UST Case Closures being proposed for consideration by the State Water Resources Control Board. These are primarily UST cases that meet closure criteria under the decisional framework in State Water Board Resolution No. 92-49 and other Board orders. UST Case Closures proposed for consideration by the Executive Director pursuant to State Water Board Resolution No. 2012-0061. These are cases that meet the criteria of the Low-Threat UST Case Closure Policy. UST Case Closure Review Denials and Approved Orders.

Date of Government Version: 08/18/2021 Date Data Arrived at EDR: 09/08/2021 Date Made Active in Reports: 12/03/2021

Number of Days to Update: 86

Source: State Water Resources Control Board

Telephone: 916-327-7844 Last EDR Contact: 12/07/2021

Next Scheduled EDR Contact: 03/21/2022 Data Release Frequency: Varies

MILITARY UST SITES: Military UST Sites (GEOTRACKER)

Military ust sites

Date of Government Version: 09/07/2021 Date Data Arrived at EDR: 09/07/2021 Date Made Active in Reports: 11/29/2021

Number of Days to Update: 83

Source: State Water Resources Control Board

Telephone: 866-480-1028 Last EDR Contact: 12/07/2021

Next Scheduled EDR Contact: 03/21/2022 Data Release Frequency: Varies

AST: Aboveground Petroleum Storage Tank Facilities

A listing of aboveground storage tank petroleum storage tank locations.

Date of Government Version: 07/06/2016 Date Data Arrived at EDR: 07/12/2016 Date Made Active in Reports: 09/19/2016

Number of Days to Update: 69

Source: California Environmental Protection Agency

Telephone: 916-327-5092 Last EDR Contact: 12/08/2021

Next Scheduled EDR Contact: 03/28/2022 Data Release Frequency: Varies

INDIAN UST R9: Underground Storage Tanks on Indian Land

The Indian Underground Storage Tank (UST) database provides information about underground storage tanks on Indian land in EPA Region 9 (Arizona, California, Hawaii, Nevada, the Pacific Islands, and Tribal Nations).

Date of Government Version: 05/27/2021 Date Data Arrived at EDR: 06/11/2021 Date Made Active in Reports: 09/07/2021

Number of Days to Update: 88

Source: EPA Region 9 Telephone: 415-972-3368 Last EDR Contact: 01/18/2022

Next Scheduled EDR Contact: 05/02/2022 Data Release Frequency: Varies

INDIAN UST R8: Underground Storage Tanks on Indian Land

The Indian Underground Storage Tank (UST) database provides information about underground storage tanks on Indian land in EPA Region 8 (Colorado, Montana, North Dakota, South Dakota, Utah, Wyoming and 27 Tribal Nations).

Date of Government Version: 05/27/2021 Date Data Arrived at EDR: 06/11/2021 Date Made Active in Reports: 09/07/2021

Number of Days to Update: 88

Source: EPA Region 8 Telephone: 303-312-6137 Last EDR Contact: 01/18/2022

Next Scheduled EDR Contact: 05/02/2022 Data Release Frequency: Varies

INDIAN UST R7: Underground Storage Tanks on Indian Land

The Indian Underground Storage Tank (UST) database provides information about underground storage tanks on Indian land in EPA Region 7 (Iowa, Kansas, Missouri, Nebraska, and 9 Tribal Nations).

Date of Government Version: 06/01/2021 Date Data Arrived at EDR: 06/11/2021 Date Made Active in Reports: 09/07/2021

Number of Days to Update: 88

Source: EPA Region 7 Telephone: 913-551-7003 Last EDR Contact: 01/18/2022

Next Scheduled EDR Contact: 05/02/2022 Data Release Frequency: Varies

INDIAN UST R5: Underground Storage Tanks on Indian Land

The Indian Underground Storage Tank (UST) database provides information about underground storage tanks on Indian land in EPA Region 5 (Michigan, Minnesota and Wisconsin and Tribal Nations).

Date of Government Version: 04/06/2021 Date Data Arrived at EDR: 06/11/2021 Date Made Active in Reports: 09/07/2021

Number of Days to Update: 88

Source: EPA Region 5 Telephone: 312-886-6136 Last EDR Contact: 01/18/2022

Next Scheduled EDR Contact: 05/02/2022 Data Release Frequency: Varies

INDIAN UST R10: Underground Storage Tanks on Indian Land

The Indian Underground Storage Tank (UST) database provides information about underground storage tanks on Indian land in EPA Region 10 (Alaska, Idaho, Oregon, Washington, and Tribal Nations).

Date of Government Version: 04/27/2021 Date Data Arrived at EDR: 06/11/2021 Date Made Active in Reports: 09/07/2021

Number of Days to Update: 88

Source: EPA Region 10 Telephone: 206-553-2857 Last EDR Contact: 01/18/2022

Next Scheduled EDR Contact: 05/02/2022

Data Release Frequency: Varies

INDIAN UST R1: Underground Storage Tanks on Indian Land

The Indian Underground Storage Tank (UST) database provides information about underground storage tanks on Indian land in EPA Region 1 (Connecticut, Maine, Massachusetts, New Hampshire, Rhode Island, Vermont and ten Tribal Nations).

Date of Government Version: 04/28/2021 Date Data Arrived at EDR: 06/11/2021 Date Made Active in Reports: 09/07/2021

Number of Days to Update: 88

Source: EPA, Region 1 Telephone: 617-918-1313 Last EDR Contact: 01/18/2022

Next Scheduled EDR Contact: 05/02/2022 Data Release Frequency: Varies

INDIAN UST R4: Underground Storage Tanks on Indian Land

The Indian Underground Storage Tank (UST) database provides information about underground storage tanks on Indian land in EPA Region 4 (Alabama, Florida, Georgia, Kentucky, Mississippi, North Carolina, South Carolina, Tennessee and Tribal Nations)

Date of Government Version: 05/28/2021 Date Data Arrived at EDR: 06/22/2021 Date Made Active in Reports: 09/20/2021

Number of Days to Update: 90

Source: EPA Region 4 Telephone: 404-562-9424 Last EDR Contact: 01/18/2022

Next Scheduled EDR Contact: 05/02/2022 Data Release Frequency: Varies

INDIAN UST R6: Underground Storage Tanks on Indian Land

The Indian Underground Storage Tank (UST) database provides information about underground storage tanks on Indian land in EPA Region 6 (Louisiana, Arkansas, Oklahoma, New Mexico, Texas and 65 Tribes).

Date of Government Version: 05/17/2021 Date Data Arrived at EDR: 06/11/2021 Date Made Active in Reports: 09/07/2021

Number of Days to Update: 88

Source: EPA Region 6 Telephone: 214-665-7591 Last EDR Contact: 01/18/2022

Next Scheduled EDR Contact: 05/02/2022 Data Release Frequency: Varies

Lists of state and tribal voluntary cleanup sites

VCP: Voluntary Cleanup Program Properties

Contains low threat level properties with either confirmed or unconfirmed releases and the project proponents have request that DTSC oversee investigation and/or cleanup activities and have agreed to provide coverage for DTSC's costs.

Date of Government Version: 10/25/2021 Date Data Arrived at EDR: 10/26/2021 Date Made Active in Reports: 01/14/2022

Number of Days to Update: 80

Source: Department of Toxic Substances Control

Telephone: 916-323-3400 Last EDR Contact: 01/25/2022

Next Scheduled EDR Contact: 05/09/2022 Data Release Frequency: Quarterly

INDIAN VCP R7: Voluntary Cleanup Priority Lisitng

A listing of voluntary cleanup priority sites located on Indian Land located in Region 7.

Date of Government Version: 03/20/2008 Date Data Arrived at EDR: 04/22/2008 Date Made Active in Reports: 05/19/2008

Number of Days to Update: 27

Source: EPA, Region 7 Telephone: 913-551-7365 Last EDR Contact: 07/08/2021

Next Scheduled EDR Contact: 07/20/2009 Data Release Frequency: Varies

INDIAN VCP R1: Voluntary Cleanup Priority Listing

A listing of voluntary cleanup priority sites located on Indian Land located in Region 1.

Date of Government Version: 07/27/2015 Date Data Arrived at EDR: 09/29/2015 Date Made Active in Reports: 02/18/2016

Number of Days to Update: 142

Source: EPA, Region 1 Telephone: 617-918-1102 Last EDR Contact: 12/14/2021

Next Scheduled EDR Contact: 04/04/2022 Data Release Frequency: Varies

Lists of state and tribal brownfield sites

BROWNFIELDS: Considered Brownfieds Sites Listing

A listing of sites the SWRCB considers to be Brownfields since these are sites have come to them through the MOA Process.

Date of Government Version: 09/20/2021 Date Data Arrived at EDR: 09/21/2021 Date Made Active in Reports: 12/08/2021

Number of Days to Update: 78

Source: State Water Resources Control Board

Telephone: 916-323-7905 Last EDR Contact: 12/16/2021

Next Scheduled EDR Contact: 04/04/2022 Data Release Frequency: Quarterly

ADDITIONAL ENVIRONMENTAL RECORDS

Local Brownfield lists

US BROWNFIELDS: A Listing of Brownfields Sites

Brownfields are real property, the expansion, redevelopment, or reuse of which may be complicated by the presence or potential presence of a hazardous substance, pollutant, or contaminant. Cleaning up and reinvesting in these properties takes development pressures off of undeveloped, open land, and both improves and protects the environment. Assessment, Cleanup and Redevelopment Exchange System (ACRES) stores information reported by EPA Brownfields grant recipients on brownfields properties assessed or cleaned up with grant funding as well as information on Targeted Brownfields Assessments performed by EPA Regions. A listing of ACRES Brownfield sites is obtained from Cleanups in My Community. Cleanups in My Community provides information on Brownfields properties for which information is reported back to EPA, as well as areas served by Brownfields grant programs.

Date of Government Version: 06/10/2021 Date Data Arrived at EDR: 06/10/2021 Date Made Active in Reports: 08/17/2021

Number of Days to Update: 68

Source: Environmental Protection Agency

Telephone: 202-566-2777 Last EDR Contact: 12/08/2021

Next Scheduled EDR Contact: 03/28/2022 Data Release Frequency: Semi-Annually

Local Lists of Landfill / Solid Waste Disposal Sites

WMUDS/SWAT: Waste Management Unit Database

Waste Management Unit Database System. WMUDS is used by the State Water Resources Control Board staff and the Regional Water Quality Control Boards for program tracking and inventory of waste management units. WMUDS is composed of the following databases: Facility Information, Scheduled Inspections Information, Waste Management Unit Information, SWAT Program Information, SWAT Report Summary Information, SWAT Report Summary Data, Chapter 15 (formerly Subchapter 15) Information, Chapter 15 Monitoring Parameters, TPCA Program Information, RCRA Program Information, Closure Information, and Interested Parties Information.

Date of Government Version: 04/01/2000 Date Data Arrived at EDR: 04/10/2000 Date Made Active in Reports: 05/10/2000

Number of Days to Update: 30

Source: State Water Resources Control Board

Telephone: 916-227-4448 Last EDR Contact: 01/24/2022

Next Scheduled EDR Contact: 05/09/2022 Data Release Frequency: No Update Planned

SWRCY: Recycler Database

A listing of recycling facilities in California.

Date of Government Version: 09/07/2021 Date Data Arrived at EDR: 09/08/2021 Date Made Active in Reports: 11/29/2021

Number of Days to Update: 82

Source: Department of Conservation

Telephone: 916-323-3836 Last EDR Contact: 12/07/2021

Next Scheduled EDR Contact: 03/21/2022 Data Release Frequency: Quarterly

HAULERS: Registered Waste Tire Haulers Listing A listing of registered waste tire haulers.

Date of Government Version: 09/14/2021 Date Data Arrived at EDR: 11/11/2021 Date Made Active in Reports: 11/23/2021

Number of Days to Update: 12

Source: Integrated Waste Management Board

Telephone: 916-341-6422 Last EDR Contact: 11/05/2021

Next Scheduled EDR Contact: 02/21/2022 Data Release Frequency: Varies

INDIAN ODI: Report on the Status of Open Dumps on Indian Lands

Location of open dumps on Indian land.

Date of Government Version: 12/31/1998 Date Data Arrived at EDR: 12/03/2007 Date Made Active in Reports: 01/24/2008

Number of Days to Update: 52

Source: Environmental Protection Agency

Telephone: 703-308-8245 Last EDR Contact: 01/24/2022

Next Scheduled EDR Contact: 05/09/2022 Data Release Frequency: Varies

DEBRIS REGION 9: Torres Martinez Reservation Illegal Dump Site Locations

A listing of illegal dump sites location on the Torres Martinez Indian Reservation located in eastern Riverside County and northern Imperial County, California.

Date of Government Version: 01/12/2009 Date Data Arrived at EDR: 05/07/2009 Date Made Active in Reports: 09/21/2009

Number of Days to Update: 137

Source: EPA, Region 9 Telephone: 415-947-4219 Last EDR Contact: 01/13/2022

Next Scheduled EDR Contact: 05/02/2022 Data Release Frequency: No Update Planned

ODI: Open Dump Inventory

An open dump is defined as a disposal facility that does not comply with one or more of the Part 257 or Part 258 Subtitle D Criteria.

Date of Government Version: 06/30/1985 Date Data Arrived at EDR: 08/09/2004 Date Made Active in Reports: 09/17/2004

Number of Days to Update: 39

Source: Environmental Protection Agency

Telephone: 800-424-9346 Last EDR Contact: 06/09/2004 Next Scheduled EDR Contact: N/A

Data Release Frequency: No Update Planned

IHS OPEN DUMPS: Open Dumps on Indian Land

A listing of all open dumps located on Indian Land in the United States.

Date of Government Version: 04/01/2014
Date Data Arrived at EDR: 08/06/2014
Date Made Active in Reports: 01/29/2015

Number of Days to Update: 176

Source: Department of Health & Human Serivces, Indian Health Service

Telephone: 301-443-1452 Last EDR Contact: 01/28/2022

Next Scheduled EDR Contact: 05/09/2022

Data Release Frequency: Varies

Local Lists of Hazardous waste / Contaminated Sites

US HIST CDL: National Clandestine Laboratory Register

A listing of clandestine drug lab locations that have been removed from the DEAs National Clandestine Laboratory Register.

Date of Government Version: 05/18/2021 Date Data Arrived at EDR: 05/18/2021 Date Made Active in Reports: 08/03/2021

Number of Days to Update: 77

Source: Drug Enforcement Administration

Telephone: 202-307-1000 Last EDR Contact: 11/16/2021

Next Scheduled EDR Contact: 03/07/2022 Data Release Frequency: No Update Planned

HIST CAL-SITES: Calsites Database

The Calsites database contains potential or confirmed hazardous substance release properties. In 1996, California EPA reevaluated and significantly reduced the number of sites in the Calsites database. No longer updated by the state agency. It has been replaced by ENVIROSTOR.

Date of Government Version: 08/08/2005 Date Data Arrived at EDR: 08/03/2006 Date Made Active in Reports: 08/24/2006

Number of Days to Update: 21

Source: Department of Toxic Substance Control

Telephone: 916-323-3400 Last EDR Contact: 02/23/2009

Next Scheduled EDR Contact: 05/25/2009 Data Release Frequency: No Update Planned

SCH: School Property Evaluation Program

This category contains proposed and existing school sites that are being evaluated by DTSC for possible hazardous materials contamination. In some cases, these properties may be listed in the CalSites category depending on the level of threat to public health and safety or the environment they pose.

Date of Government Version: 10/25/2021 Date Data Arrived at EDR: 10/26/2021 Date Made Active in Reports: 01/14/2022

Number of Days to Update: 80

Source: Department of Toxic Substances Control

Telephone: 916-323-3400 Last EDR Contact: 01/25/2022

Next Scheduled EDR Contact: 05/09/2022 Data Release Frequency: Quarterly

CDL: Clandestine Drug Labs

A listing of drug lab locations. Listing of a location in this database does not indicate that any illegal drug lab materials were or were not present there, and does not constitute a determination that the location either requires or does not require additional cleanup work.

Date of Government Version: 12/31/2019 Date Data Arrived at EDR: 01/20/2021 Date Made Active in Reports: 04/08/2021

Number of Days to Update: 78

Source: Department of Toxic Substances Control

Telephone: 916-255-6504 Last EDR Contact: 01/13/2022

Next Scheduled EDR Contact: 04/18/2022 Data Release Frequency: Varies

CERS HAZ WASTE: CERS HAZ WASTE

List of sites in the California Environmental Protection Agency (CalEPA) Regulated Site Portal which fall under the Hazardous Chemical Management, Hazardous Waste Onsite Treatment, Household Hazardous Waste Collection, Hazardous Waste Generator, and RCRA LQ HW Generator programs.

Date of Government Version: 10/18/2021 Date Data Arrived at EDR: 10/19/2021 Date Made Active in Reports: 01/12/2022

Number of Days to Update: 85

Source: CalEPA Telephone: 916-323-2514 Last EDR Contact: 01/19/2022

Next Scheduled EDR Contact: 05/02/2022 Data Release Frequency: Quarterly

TOXIC PITS: Toxic Pits Cleanup Act Sites

Toxic PITS Cleanup Act Sites. TOXIC PITS identifies sites suspected of containing hazardous substances where cleanup has not yet been completed.

Date of Government Version: 07/01/1995 Date Data Arrived at EDR: 08/30/1995 Date Made Active in Reports: 09/26/1995

Number of Days to Update: 27

Source: State Water Resources Control Board

Telephone: 916-227-4364 Last EDR Contact: 01/26/2009

Next Scheduled EDR Contact: 04/27/2009 Data Release Frequency: No Update Planned

US CDL: Clandestine Drug Labs

A listing of clandestine drug lab locations. The U.S. Department of Justice ("the Department") provides this web site as a public service. It contains addresses of some locations where law enforcement agencies reported they found chemicals or other items that indicated the presence of either clandestine drug laboratories or dumpsites. In most cases, the source of the entries is not the Department, and the Department has not verified the entry and does not guarantee its accuracy. Members of the public must verify the accuracy of all entries by, for example, contacting local law enforcement and local health departments.

Date of Government Version: 05/18/2021 Date Data Arrived at EDR: 05/18/2021 Date Made Active in Reports: 08/03/2021

Number of Days to Update: 77

Source: Drug Enforcement Administration

Telephone: 202-307-1000 Last EDR Contact: 11/16/2021

Next Scheduled EDR Contact: 03/07/2022 Data Release Frequency: Quarterly

PFAS: PFAS Contamination Site Location Listing

A listing of PFAS contaminated sites included in the GeoTracker database.

Date of Government Version: 09/07/2021 Date Data Arrived at EDR: 09/08/2021 Date Made Active in Reports: 12/01/2021

Number of Days to Update: 84

Source: State Water Resources Control Board

Telephone: 866-480-1028 Last EDR Contact: 12/07/2021

Next Scheduled EDR Contact: 03/21/2022 Data Release Frequency: Varies

AQUEOUS FOAM: Former Fire Training Facility Assessments Listing

Airports shown on this list are those believed to use Aqueous Film Forming Foam (AFFF), and certified by the Federal Aviation Administration (FAA) under Title 14, Code of Federal Regulations (CFR), Part 139 (14 CFR Part 139). This list was created by SWRCB using information available from the FAA. Location points shown are from the latitude and longitude listed on the FAA airport master record.

Date of Government Version: 12/01/2019 Date Data Arrived at EDR: 08/19/2021 Date Made Active in Reports: 10/28/2021

Number of Days to Update: 70

Source: State Water Resources Control Board

Telephone: 916-341-5455 Last EDR Contact: 12/10/2021

Next Scheduled EDR Contact: 03/21/2022 Data Release Frequency: Varies

Local Lists of Registered Storage Tanks

SWEEPS UST: SWEEPS UST Listing

Statewide Environmental Evaluation and Planning System. This underground storage tank listing was updated and maintained by a company contacted by the SWRCB in the early 1990's. The listing is no longer updated or maintained. The local agency is the contact for more information on a site on the SWEEPS list.

Date of Government Version: 06/01/1994 Date Data Arrived at EDR: 07/07/2005 Date Made Active in Reports: 08/11/2005

Number of Days to Update: 35

Source: State Water Resources Control Board

Telephone: N/A

Last EDR Contact: 06/03/2005 Next Scheduled EDR Contact: N/A

Data Release Frequency: No Update Planned

HIST UST: Hazardous Substance Storage Container Database

The Hazardous Substance Storage Container Database is a historical listing of UST sites. Refer to local/county source for current data.

Date of Government Version: 10/15/1990 Date Data Arrived at EDR: 01/25/1991 Date Made Active in Reports: 02/12/1991

Number of Days to Update: 18

Source: State Water Resources Control Board

Telephone: 916-341-5851 Last EDR Contact: 07/26/2001 Next Scheduled EDR Contact: N/A

Data Release Frequency: No Update Planned

SAN FRANCISCO AST: Aboveground Storage Tank Site Listing

Aboveground storage tank sites

Date of Government Version: 11/04/2021 Date Data Arrived at EDR: 11/05/2021 Date Made Active in Reports: 01/24/2022

Number of Days to Update: 80

Source: San Francisco County Department of Public Health

Telephone: 415-252-3896 Last EDR Contact: 01/28/2022

Next Scheduled EDR Contact: 05/16/2022 Data Release Frequency: Varies

CA FID UST: Facility Inventory Database

The Facility Inventory Database (FID) contains a historical listing of active and inactive underground storage tank locations from the State Water Resource Control Board. Refer to local/county source for current data.

Date of Government Version: 10/31/1994 Date Data Arrived at EDR: 09/05/1995 Date Made Active in Reports: 09/29/1995

Number of Days to Update: 24

Source: California Environmental Protection Agency

Telephone: 916-341-5851 Last EDR Contact: 12/28/1998 Next Scheduled EDR Contact: N/A

Data Release Frequency: No Update Planned

CERS TANKS: California Environmental Reporting System (CERS) Tanks

List of sites in the California Environmental Protection Agency (CalEPA) Regulated Site Portal which fall under the Aboveground Petroleum Storage and Underground Storage Tank regulatory programs.

Date of Government Version: 10/18/2021 Date Data Arrived at EDR: 10/19/2021 Date Made Active in Reports: 01/12/2022

Number of Days to Update: 85

Source: California Environmental Protection Agency

Telephone: 916-323-2514 Last EDR Contact: 01/19/2022

Next Scheduled EDR Contact: 05/02/2022 Data Release Frequency: Quarterly

Local Land Records

LIENS: Environmental Liens Listing

A listing of property locations with environmental liens for California where DTSC is a lien holder.

Date of Government Version: 08/25/2021 Date Data Arrived at EDR: 09/03/2021 Date Made Active in Reports: 11/22/2021

Number of Days to Update: 80

Source: Department of Toxic Substances Control

Telephone: 916-323-3400 Last EDR Contact: 11/22/2021

Next Scheduled EDR Contact: 03/14/2022

Data Release Frequency: Varies

LIENS 2: CERCLA Lien Information

A Federal CERCLA ('Superfund') lien can exist by operation of law at any site or property at which EPA has spent Superfund monies. These monies are spent to investigate and address releases and threatened releases of contamination. CERCLIS provides information as to the identity of these sites and properties.

Date of Government Version: 10/20/2021 Date Data Arrived at EDR: 11/05/2021 Date Made Active in Reports: 11/29/2021

Number of Days to Update: 24

Source: Environmental Protection Agency

Telephone: 202-564-6023 Last EDR Contact: 01/13/2022

Next Scheduled EDR Contact: 04/11/2022 Data Release Frequency: Semi-Annually

DEED: Deed Restriction Listing

Site Mitigation and Brownfields Reuse Program Facility Sites with Deed Restrictions & Hazardous Waste Management Program Facility Sites with Deed / Land Use Restriction. The DTSC Site Mitigation and Brownfields Reuse Program (SMBRP) list includes sites cleaned up under the program's oversight and generally does not include current or former hazardous waste facilities that required a hazardous waste facility permit. The list represents deed restrictions that are active. Some sites have multiple deed restrictions. The DTSC Hazardous Waste Management Program (HWMP) has developed a list of current or former hazardous waste facilities that have a recorded land use restriction at the local county recorder's office. The land use restrictions on this list were required by the DTSC HWMP as a result of the presence of hazardous substances that remain on site after the facility (or part of the facility) has been closed or cleaned up. The types of land use restriction include deed notice, deed restriction, or a land use restriction that binds current and future owners.

Date of Government Version: 08/30/2021 Date Data Arrived at EDR: 08/31/2021 Date Made Active in Reports: 11/19/2021

Number of Days to Update: 80

Source: DTSC and SWRCB Telephone: 916-323-3400 Last EDR Contact: 11/30/2021

Next Scheduled EDR Contact: 03/14/2022 Data Release Frequency: Semi-Annually

Records of Emergency Release Reports

HMIRS: Hazardous Materials Information Reporting System

Hazardous Materials Incident Report System. HMIRS contains hazardous material spill incidents reported to DOT.

Date of Government Version: 09/12/2021 Date Data Arrived at EDR: 09/13/2021 Date Made Active in Reports: 09/28/2021

Number of Days to Update: 15

Source: U.S. Department of Transportation

Telephone: 202-366-4555 Last EDR Contact: 12/16/2021

Next Scheduled EDR Contact: 04/04/2022 Data Release Frequency: Quarterly

CHMIRS: California Hazardous Material Incident Report System

California Hazardous Material Incident Reporting System. CHMIRS contains information on reported hazardous material incidents (accidental releases or spills).

Date of Government Version: 09/30/2021 Date Data Arrived at EDR: 10/19/2021 Date Made Active in Reports: 01/12/2022

Number of Days to Update: 85

Source: Office of Emergency Services

Telephone: 916-845-8400 Last EDR Contact: 01/19/2022

Next Scheduled EDR Contact: 05/02/2022 Data Release Frequency: Semi-Annually

LDS: Land Disposal Sites Listing (GEOTRACKER)

Land Disposal sites (Landfills) included in GeoTracker. GeoTracker is the Water Boards data management system for sites that impact, or have the potential to impact, water quality in California, with emphasis on groundwater.

Date of Government Version: 09/07/2021 Date Data Arrived at EDR: 09/07/2021 Date Made Active in Reports: 11/29/2021

Number of Days to Update: 83

Source: State Water Qualilty Control Board

Telephone: 866-480-1028 Last EDR Contact: 12/07/2021

Next Scheduled EDR Contact: 03/21/2022 Data Release Frequency: Quarterly

MCS: Military Cleanup Sites Listing (GEOTRACKER)

Military sites (consisting of: Military UST sites; Military Privatized sites; and Military Cleanup sites [formerly known as DoD non UST]) included in GeoTracker. GeoTracker is the Water Boards data management system for sites that impact, or have the potential to impact, water quality in California, with emphasis on groundwater.

Date of Government Version: 09/07/2021 Date Data Arrived at EDR: 09/07/2021 Date Made Active in Reports: 11/29/2021

Number of Days to Update: 83

Source: State Water Resources Control Board

Telephone: 866-480-1028 Last EDR Contact: 12/07/2021

Next Scheduled EDR Contact: 03/21/2022 Data Release Frequency: Quarterly

SPILLS 90: SPILLS90 data from FirstSearch

Spills 90 includes those spill and release records available exclusively from FirstSearch databases. Typically, they may include chemical, oil and/or hazardous substance spills recorded after 1990. Duplicate records that are already included in EDR incident and release records are not included in Spills 90.

Date of Government Version: 06/06/2012 Date Data Arrived at EDR: 01/03/2013 Date Made Active in Reports: 02/22/2013

Number of Days to Update: 50

Source: FirstSearch Telephone: N/A

Last EDR Contact: 01/03/2013 Next Scheduled EDR Contact: N/A

Data Release Frequency: No Update Planned

Other Ascertainable Records

RCRA NonGen / NLR: RCRA - Non Generators / No Longer Regulated

RCRAInfo is EPA's comprehensive information system, providing access to data supporting the Resource Conservation and Recovery Act (RCRA) of 1976 and the Hazardous and Solid Waste Amendments (HSWA) of 1984. The database includes selective information on sites which generate, transport, store, treat and/or dispose of hazardous waste as defined by the Resource Conservation and Recovery Act (RCRA). Non-Generators do not presently generate hazardous waste.

Date of Government Version: 09/13/2021 Date Data Arrived at EDR: 09/15/2021 Date Made Active in Reports: 10/12/2021

Number of Days to Update: 27

Source: Environmental Protection Agency

Telephone: (415) 495-8895 Last EDR Contact: 12/17/2021

Next Scheduled EDR Contact: 04/04/2022 Data Release Frequency: Quarterly

FUDS: Formerly Used Defense Sites

The listing includes locations of Formerly Used Defense Sites properties where the US Army Corps of Engineers is actively working or will take necessary cleanup actions.

Date of Government Version: 08/10/2021 Date Data Arrived at EDR: 08/17/2021 Date Made Active in Reports: 10/22/2021

Number of Days to Update: 66

Source: U.S. Army Corps of Engineers

Telephone: 202-528-4285 Last EDR Contact: 11/16/2021

Next Scheduled EDR Contact: 02/28/2022 Data Release Frequency: Varies

DOD: Department of Defense Sites

This data set consists of federally owned or administered lands, administered by the Department of Defense, that have any area equal to or greater than 640 acres of the United States, Puerto Rico, and the U.S. Virgin Islands.

Date of Government Version: 12/31/2005 Date Data Arrived at EDR: 11/10/2006 Date Made Active in Reports: 01/11/2007

Number of Days to Update: 62

Source: USGS

Telephone: 888-275-8747 Last EDR Contact: 01/14/2022

Next Scheduled EDR Contact: 04/25/2022 Data Release Frequency: Semi-Annually

FEDLAND: Federal and Indian Lands

Federally and Indian administrated lands of the United States. Lands included are administrated by: Army Corps of Engineers, Bureau of Reclamation, National Wild and Scenic River, National Wildlife Refuge, Public Domain Land, Wilderness, Wilderness Study Area, Wildlife Management Area, Bureau of Indian Affairs, Bureau of Land Management, Department of Justice, Forest Service, Fish and Wildlife Service, National Park Service.

Date of Government Version: 04/02/2018 Date Data Arrived at EDR: 04/11/2018 Date Made Active in Reports: 11/06/2019

Number of Days to Update: 574

Source: U.S. Geological Survey Telephone: 888-275-8747 Last EDR Contact: 01/07/2022

Next Scheduled EDR Contact: 04/18/2022

Data Release Frequency: N/A

SCRD DRYCLEANERS: State Coalition for Remediation of Drycleaners Listing

The State Coalition for Remediation of Drycleaners was established in 1998, with support from the U.S. EPA Office of Superfund Remediation and Technology Innovation. It is comprised of representatives of states with established drycleaner remediation programs. Currently the member states are Alabama, Connecticut, Florida, Illinois, Kansas, Minnesota, Missouri, North Carolina, Oregon, South Carolina, Tennessee, Texas, and Wisconsin.

Date of Government Version: 01/01/2017 Date Data Arrived at EDR: 02/03/2017 Date Made Active in Reports: 04/07/2017

Number of Days to Update: 63

Source: Environmental Protection Agency

Telephone: 615-532-8599 Last EDR Contact: 11/08/2021

Next Scheduled EDR Contact: 02/21/2022 Data Release Frequency: Varies

US FIN ASSUR: Financial Assurance Information

All owners and operators of facilities that treat, store, or dispose of hazardous waste are required to provide proof that they will have sufficient funds to pay for the clean up, closure, and post-closure care of their facilities.

Date of Government Version: 09/13/2021 Date Data Arrived at EDR: 09/15/2021 Date Made Active in Reports: 09/28/2021

Number of Days to Update: 13

Source: Environmental Protection Agency

Telephone: 202-566-1917 Last EDR Contact: 12/17/2021

Next Scheduled EDR Contact: 04/04/2022 Data Release Frequency: Quarterly

EPA WATCH LIST: EPA WATCH LIST

EPA maintains a "Watch List" to facilitate dialogue between EPA, state and local environmental agencies on enforcement matters relating to facilities with alleged violations identified as either significant or high priority. Being on the Watch List does not mean that the facility has actually violated the law only that an investigation by EPA or a state or local environmental agency has led those organizations to allege that an unproven violation has in fact occurred. Being on the Watch List does not represent a higher level of concern regarding the alleged violations that were detected, but instead indicates cases requiring additional dialogue between EPA, state and local agencies - primarily because of the length of time the alleged violation has gone unaddressed or unresolved.

Date of Government Version: 08/30/2013 Date Data Arrived at EDR: 03/21/2014 Date Made Active in Reports: 06/17/2014

Number of Days to Update: 88

Source: Environmental Protection Agency

Telephone: 617-520-3000 Last EDR Contact: 02/01/2022

Next Scheduled EDR Contact: 05/16/2022 Data Release Frequency: Quarterly

2020 COR ACTION: 2020 Corrective Action Program List

The EPA has set ambitious goals for the RCRA Corrective Action program by creating the 2020 Corrective Action Universe. This RCRA cleanup baseline includes facilities expected to need corrective action. The 2020 universe contains a wide variety of sites. Some properties are heavily contaminated while others were contaminated but have since been cleaned up. Still others have not been fully investigated yet, and may require little or no remediation. Inclusion in the 2020 Universe does not necessarily imply failure on the part of a facility to meet its RCRA obligations.

Date of Government Version: 09/30/2017 Date Data Arrived at EDR: 05/08/2018 Date Made Active in Reports: 07/20/2018

Number of Days to Update: 73

Source: Environmental Protection Agency

Telephone: 703-308-4044 Last EDR Contact: 11/05/2021

Next Scheduled EDR Contact: 02/14/2022 Data Release Frequency: Varies

TSCA: Toxic Substances Control Act

Toxic Substances Control Act. TSCA identifies manufacturers and importers of chemical substances included on the TSCA Chemical Substance Inventory list. It includes data on the production volume of these substances by plant site.

Date of Government Version: 12/31/2016 Date Data Arrived at EDR: 06/17/2020 Date Made Active in Reports: 09/10/2020

Number of Days to Update: 85

Source: EPA

Telephone: 202-260-5521 Last EDR Contact: 12/17/2021

Next Scheduled EDR Contact: 03/28/2022 Data Release Frequency: Every 4 Years

TRIS: Toxic Chemical Release Inventory System

Toxic Release Inventory System. TRIS identifies facilities which release toxic chemicals to the air, water and land in reportable quantities under SARA Title III Section 313.

Date of Government Version: 12/31/2018 Date Data Arrived at EDR: 08/14/2020 Date Made Active in Reports: 11/04/2020

Number of Days to Update: 82

Source: EPA

Telephone: 202-566-0250 Last EDR Contact: 11/16/2021

Next Scheduled EDR Contact: 02/28/2022 Data Release Frequency: Annually

SSTS: Section 7 Tracking Systems

Section 7 of the Federal Insecticide, Fungicide and Rodenticide Act, as amended (92 Stat. 829) requires all registered pesticide-producing establishments to submit a report to the Environmental Protection Agency by March 1st each year. Each establishment must report the types and amounts of pesticides, active ingredients and devices being produced, and those having been produced and sold or distributed in the past year.

Date of Government Version: 10/18/2021 Date Data Arrived at EDR: 10/20/2021 Date Made Active in Reports: 01/10/2022

Number of Days to Update: 82

Source: EPA Telephone: 202-564-4203 Last EDR Contact: 01/19/2022

Next Scheduled EDR Contact: 05/02/2022 Data Release Frequency: Annually

ROD: Records Of Decision

Record of Decision. ROD documents mandate a permanent remedy at an NPL (Superfund) site containing technical and health information to aid in the cleanup.

Date of Government Version: 10/20/2021 Date Data Arrived at EDR: 11/05/2021 Date Made Active in Reports: 11/29/2021

Number of Days to Update: 24

Source: EPA

Telephone: 703-416-0223 Last EDR Contact: 12/01/2021

Next Scheduled EDR Contact: 03/14/2022 Data Release Frequency: Annually

RMP: Risk Management Plans

When Congress passed the Clean Air Act Amendments of 1990, it required EPA to publish regulations and guidance for chemical accident prevention at facilities using extremely hazardous substances. The Risk Management Program Rule (RMP Rule) was written to implement Section 112(r) of these amendments. The rule, which built upon existing industry codes and standards, requires companies of all sizes that use certain flammable and toxic substances to develop a Risk Management Program, which includes a(n): Hazard assessment that details the potential effects of an accidental release, an accident history of the last five years, and an evaluation of worst-case and alternative accidental releases; Prevention program that includes safety precautions and maintenance, monitoring, and employee training measures; and Emergency response program that spells out emergency health care, employee training measures and procedures for informing the public and response agencies (e.g the fire department) should an accident occur.

Date of Government Version: 10/20/2021 Date Data Arrived at EDR: 11/05/2021 Date Made Active in Reports: 11/12/2021

Number of Days to Update: 7

Source: Environmental Protection Agency

Telephone: 202-564-8600 Last EDR Contact: 01/18/2022

Next Scheduled EDR Contact: 05/02/2022 Data Release Frequency: Varies

RAATS: RCRA Administrative Action Tracking System

RCRA Administration Action Tracking System. RAATS contains records based on enforcement actions issued under RCRA pertaining to major violators and includes administrative and civil actions brought by the EPA. For administration actions after September 30, 1995, data entry in the RAATS database was discontinued. EPA will retain a copy of the database for historical records. It was necessary to terminate RAATS because a decrease in agency resources made it impossible to continue to update the information contained in the database.

Date of Government Version: 04/17/1995 Date Data Arrived at EDR: 07/03/1995 Date Made Active in Reports: 08/07/1995

Number of Days to Update: 35

Source: EPA

Telephone: 202-564-4104 Last EDR Contact: 06/02/2008

Next Scheduled EDR Contact: 09/01/2008 Data Release Frequency: No Update Planned

PRP: Potentially Responsible Parties

A listing of verified Potentially Responsible Parties

Date of Government Version: 10/20/2021 Date Data Arrived at EDR: 11/05/2021 Date Made Active in Reports: 12/15/2021

Number of Days to Update: 40

Source: EPA

Telephone: 202-564-6023 Last EDR Contact: 01/13/2022

Next Scheduled EDR Contact: 02/14/2022 Data Release Frequency: Quarterly

PADS: PCB Activity Database System

PCB Activity Database. PADS Identifies generators, transporters, commercial storers and/or brokers and disposers of PCB's who are required to notify the EPA of such activities.

Date of Government Version: 11/19/2020 Date Data Arrived at EDR: 01/08/2021 Date Made Active in Reports: 03/22/2021

Number of Days to Update: 73

Source: EPA

Telephone: 202-566-0500 Last EDR Contact: 01/07/2022

Next Scheduled EDR Contact: 04/18/2022 Data Release Frequency: Annually

ICIS: Integrated Compliance Information System

The Integrated Compliance Information System (ICIS) supports the information needs of the national enforcement and compliance program as well as the unique needs of the National Pollutant Discharge Elimination System (NPDES) program.

Date of Government Version: 11/18/2016 Date Data Arrived at EDR: 11/23/2016 Date Made Active in Reports: 02/10/2017

Number of Days to Update: 79

Source: Environmental Protection Agency

Telephone: 202-564-2501 Last EDR Contact: 12/29/2021

Next Scheduled EDR Contact: 04/18/2022 Data Release Frequency: Quarterly

FTTS: FIFRA/ TSCA Tracking System - FIFRA (Federal Insecticide, Fungicide, & Rodenticide Act)/TSCA (Toxic Substances Control Act)

FTTS tracks administrative cases and pesticide enforcement actions and compliance activities related to FIFRA, TSCA and EPCRA (Emergency Planning and Community Right-to-Know Act). To maintain currency, EDR contacts the Agency on a quarterly basis.

Date of Government Version: 04/09/2009

Date Data Arrived at EDR: 04/16/2009 Date Made Active in Reports: 05/11/2009

Number of Days to Update: 25

Source: EPA/Office of Prevention, Pesticides and Toxic Substances

Telephone: 202-566-1667 Last EDR Contact: 08/18/2017

Next Scheduled EDR Contact: 12/04/2017 Data Release Frequency: No Update Planned

FTTS INSP: FIFRA/ TSCA Tracking System - FIFRA (Federal Insecticide, Fungicide, & Rodenticide Act)/TSCA (Toxic Substances Control Act) A listing of FIFRA/TSCA Tracking System (FTTS) inspections and enforcements.

Date of Government Version: 04/09/2009 Date Data Arrived at EDR: 04/16/2009 Date Made Active in Reports: 05/11/2009

Number of Days to Update: 25

Source: EPA

Telephone: 202-566-1667 Last EDR Contact: 08/18/2017

Next Scheduled EDR Contact: 12/04/2017 Data Release Frequency: No Update Planned

MLTS: Material Licensing Tracking System

MLTS is maintained by the Nuclear Regulatory Commission and contains a list of approximately 8,100 sites which possess or use radioactive materials and which are subject to NRC licensing requirements. To maintain currency, EDR contacts the Agency on a quarterly basis.

Date of Government Version: 07/29/2021 Date Data Arrived at EDR: 08/24/2021 Date Made Active in Reports: 11/19/2021

Number of Days to Update: 87

Source: Nuclear Regulatory Commission

Telephone: 301-415-7169 Last EDR Contact: 01/18/2022

Next Scheduled EDR Contact: 05/02/2022 Data Release Frequency: Quarterly

COAL ASH DOE: Steam-Electric Plant Operation Data
A listing of power plants that store ash in surface ponds.

Date of Government Version: 12/31/2019 Date Data Arrived at EDR: 12/01/2020 Date Made Active in Reports: 02/09/2021

Number of Days to Update: 70

Source: Department of Energy Telephone: 202-586-8719 Last EDR Contact: 11/30/2021

Next Scheduled EDR Contact: 03/14/2022 Data Release Frequency: Varies

COAL ASH EPA: Coal Combustion Residues Surface Impoundments List

A listing of coal combustion residues surface impoundments with high hazard potential ratings.

Date of Government Version: 01/12/2017 Date Data Arrived at EDR: 03/05/2019 Date Made Active in Reports: 11/11/2019

Number of Days to Update: 251

Source: Environmental Protection Agency

Telephone: N/A

Last EDR Contact: 12/02/2021

Next Scheduled EDR Contact: 03/14/2022 Data Release Frequency: Varies

PCB TRANSFORMER: PCB Transformer Registration Database

The database of PCB transformer registrations that includes all PCB registration submittals.

Date of Government Version: 09/13/2019 Date Data Arrived at EDR: 11/06/2019 Date Made Active in Reports: 02/10/2020

Number of Days to Update: 96

Source: Environmental Protection Agency

Telephone: 202-566-0517 Last EDR Contact: 11/05/2021

Next Scheduled EDR Contact: 02/14/2022

Data Release Frequency: Varies

RADINFO: Radiation Information Database

The Radiation Information Database (RADINFO) contains information about facilities that are regulated by U.S. Environmental Protection Agency (EPA) regulations for radiation and radioactivity.

Date of Government Version: 07/01/2019 Date Data Arrived at EDR: 07/01/2019 Date Made Active in Reports: 09/23/2019

Number of Days to Update: 84

Source: Environmental Protection Agency

Telephone: 202-343-9775 Last EDR Contact: 12/27/2021

Next Scheduled EDR Contact: 04/11/2022 Data Release Frequency: Quarterly

HIST FTTS: FIFRA/TSCA Tracking System Administrative Case Listing

A complete administrative case listing from the FIFRA/TSCA Tracking System (FTTS) for all ten EPA regions. The information was obtained from the National Compliance Database (NCDB). NCDB supports the implementation of FIFRA (Federal Insecticide, Fungicide, and Rodenticide Act) and TSCA (Toxic Substances Control Act). Some EPA regions are now closing out records. Because of that, and the fact that some EPA regions are not providing EPA Headquarters with updated records, it was decided to create a HIST FTTS database. It included records that may not be included in the newer FTTS database updates. This database is no longer updated.

Date of Government Version: 10/19/2006 Date Data Arrived at EDR: 03/01/2007 Date Made Active in Reports: 04/10/2007

Number of Days to Update: 40

Source: Environmental Protection Agency

Telephone: 202-564-2501 Last EDR Contact: 12/17/2007

Next Scheduled EDR Contact: 03/17/2008

Data Release Frequency: No Update Planned

HIST FTTS INSP: FIFRA/TSCA Tracking System Inspection & Enforcement Case Listing

A complete inspection and enforcement case listing from the FIFRA/TSCA Tracking System (FTTS) for all ten EPA regions. The information was obtained from the National Compliance Database (NCDB). NCDB supports the implementation of FIFRA (Federal Insecticide, Fungicide, and Rodenticide Act) and TSCA (Toxic Substances Control Act). Some EPA regions are now closing out records. Because of that, and the fact that some EPA regions are not providing EPA Headquarters with updated records, it was decided to create a HIST FTTS database. It included records that may not be included in the newer FTTS database updates. This database is no longer updated.

Date of Government Version: 10/19/2006 Date Data Arrived at EDR: 03/01/2007 Date Made Active in Reports: 04/10/2007

Number of Days to Update: 40

Source: Environmental Protection Agency

Telephone: 202-564-2501 Last EDR Contact: 12/17/2008

Next Scheduled EDR Contact: 03/17/2008 Data Release Frequency: No Update Planned

DOT OPS: Incident and Accident Data

Department of Transporation, Office of Pipeline Safety Incident and Accident data.

Date of Government Version: 01/02/2020 Date Data Arrived at EDR: 01/28/2020 Date Made Active in Reports: 04/17/2020

Number of Days to Update: 80

Source: Department of Transporation, Office of Pipeline Safety

Telephone: 202-366-4595 Last EDR Contact: 01/24/2022

Next Scheduled EDR Contact: 05/08/2022 Data Release Frequency: Quarterly

CONSENT: Superfund (CERCLA) Consent Decrees

Major legal settlements that establish responsibility and standards for cleanup at NPL (Superfund) sites. Released periodically by United States District Courts after settlement by parties to litigation matters.

Date of Government Version: 09/30/2021 Date Data Arrived at EDR: 10/13/2021 Date Made Active in Reports: 01/10/2022

Number of Days to Update: 89

022 L

Source: Department of Justice, Consent Decree Library

Telephone: Varies

Last EDR Contact: 01/03/2022

Next Scheduled EDR Contact: 04/18/2022

Data Release Frequency: Varies

BRS: Biennial Reporting System

The Biennial Reporting System is a national system administered by the EPA that collects data on the generation and management of hazardous waste. BRS captures detailed data from two groups: Large Quantity Generators (LQG) and Treatment, Storage, and Disposal Facilities.

Date of Government Version: 12/31/2019 Date Data Arrived at EDR: 09/15/2021 Date Made Active in Reports: 12/14/2021

Number of Days to Update: 90

Source: EPA/NTIS Telephone: 800-424-9346 Last EDR Contact: 12/17/2021

Next Scheduled EDR Contact: 04/04/2022 Data Release Frequency: Biennially

INDIAN RESERV: Indian Reservations

This map layer portrays Indian administered lands of the United States that have any area equal to or greater than 640 acres.

Date of Government Version: 12/31/2014 Date Data Arrived at EDR: 07/14/2015 Date Made Active in Reports: 01/10/2017

Number of Days to Update: 546

Source: USGS

Telephone: 202-208-3710 Last EDR Contact: 01/04/2022

Next Scheduled EDR Contact: 04/18/2022 Data Release Frequency: Semi-Annually

FUSRAP: Formerly Utilized Sites Remedial Action Program

DOE established the Formerly Utilized Sites Remedial Action Program (FUSRAP) in 1974 to remediate sites where radioactive contamination remained from Manhattan Project and early U.S. Atomic Energy Commission (AEC) operations.

Date of Government Version: 07/26/2021 Date Data Arrived at EDR: 07/27/2021 Date Made Active in Reports: 10/22/2021

Number of Days to Update: 87

Source: Department of Energy Telephone: 202-586-3559 Last EDR Contact: 01/31/2022

Next Scheduled EDR Contact: 05/16/2022 Data Release Frequency: Varies

UMTRA: Uranium Mill Tailings Sites

Uranium ore was mined by private companies for federal government use in national defense programs. When the mills shut down, large piles of the sand-like material (mill tailings) remain after uranium has been extracted from the ore. Levels of human exposure to radioactive materials from the piles are low; however, in some cases tailings were used as construction materials before the potential health hazards of the tailings were recognized.

Date of Government Version: 08/30/2019 Date Data Arrived at EDR: 11/15/2019 Date Made Active in Reports: 01/28/2020

Number of Days to Update: 74

Source: Department of Energy Telephone: 505-845-0011 Last EDR Contact: 12/09/2021

Next Scheduled EDR Contact: 02/28/2022 Data Release Frequency: Varies

LEAD SMELTER 1: Lead Smelter Sites

A listing of former lead smelter site locations.

Date of Government Version: 10/20/2021 Date Data Arrived at EDR: 11/05/2021 Date Made Active in Reports: 11/29/2021

Number of Days to Update: 24

Source: Environmental Protection Agency

Telephone: 703-603-8787 Last EDR Contact: 01/13/2022

Next Scheduled EDR Contact: 04/11/2022 Data Release Frequency: Varies

LEAD SMELTER 2: Lead Smelter Sites

A list of several hundred sites in the U.S. where secondary lead smelting was done from 1931and 1964. These sites

may pose a threat to public health through ingestion or inhalation of contaminated soil or dust

Date of Government Version: 04/05/2001 Date Data Arrived at EDR: 10/27/2010 Date Made Active in Reports: 12/02/2010

Number of Days to Update: 36

Source: American Journal of Public Health

Telephone: 703-305-6451 Last EDR Contact: 12/02/2009 Next Scheduled EDR Contact: N/A

Data Release Frequency: No Update Planned

US AIRS (AFS): Aerometric Information Retrieval System Facility Subsystem (AFS)

The database is a sub-system of Aerometric Information Retrieval System (AIRS). AFS contains compliance data on air pollution point sources regulated by the U.S. EPA and/or state and local air regulatory agencies. This information comes from source reports by various stationary sources of air pollution, such as electric power plants, steel mills, factories, and universities, and provides information about the air pollutants they produce. Action, air program, air program pollutant, and general level plant data. It is used to track emissions and compliance data from industrial plants.

Date of Government Version: 10/12/2016 Date Data Arrived at EDR: 10/26/2016 Date Made Active in Reports: 02/03/2017

Number of Days to Update: 100

Source: EPA

Telephone: 202-564-2496 Last EDR Contact: 09/26/2017

Next Scheduled EDR Contact: 01/08/2018 Data Release Frequency: Annually

US AIRS MINOR: Air Facility System Data A listing of minor source facilities.

Date of Government Version: 10/12/2016 Date Data Arrived at EDR: 10/26/2016 Date Made Active in Reports: 02/03/2017

Number of Days to Update: 100

Source: EPA

Telephone: 202-564-2496 Last EDR Contact: 09/26/2017

Next Scheduled EDR Contact: 01/08/2018 Data Release Frequency: Annually

US MINES: Mines Master Index File

Contains all mine identification numbers issued for mines active or opened since 1971. The data also includes violation information.

Date of Government Version: 08/09/2021 Date Data Arrived at EDR: 08/24/2021 Date Made Active in Reports: 11/19/2021

Number of Days to Update: 87

Source: Department of Labor, Mine Safety and Health Administration

Telephone: 303-231-5959 Last EDR Contact: 11/22/2021

Next Scheduled EDR Contact: 03/07/2022 Data Release Frequency: Semi-Annually

MINES VIOLATIONS: MSHA Violation Assessment Data

Mines violation and assessment information. Department of Labor, Mine Safety & Health Administration.

Date of Government Version: 06/30/2021 Date Data Arrived at EDR: 07/01/2021 Date Made Active in Reports: 09/28/2021

Number of Days to Update: 89

Source: DOL, Mine Safety & Health Admi

Telephone: 202-693-9424 Last EDR Contact: 12/20/2021

Next Scheduled EDR Contact: 03/14/2022 Data Release Frequency: Quarterly

US MINES 2: Ferrous and Nonferrous Metal Mines Database Listing

This map layer includes ferrous (ferrous metal mines are facilities that extract ferrous metals, such as iron ore or molybdenum) and nonferrous (Nonferrous metal mines are facilities that extract nonferrous metals, such as gold, silver, copper, zinc, and lead) metal mines in the United States.

Source: USGS

Date of Government Version: 05/06/2020 Date Data Arrived at EDR: 05/27/2020 Date Made Active in Reports: 08/13/2020 Number of Days to Update: 78

Telephone: 703-648-7709

Last EDR Contact: 11/22/2021 Next Scheduled EDR Contact: 03/07/2022

Data Release Frequency: Varies

US MINES 3: Active Mines & Mineral Plants Database Listing

Active Mines and Mineral Processing Plant operations for commodities monitored by the Minerals Information Team of the USGS.

Source: USGS

Date of Government Version: 04/14/2011 Date Data Arrived at EDR: 06/08/2011 Date Made Active in Reports: 09/13/2011

Telephone: 703-648-7709 Last EDR Contact: 11/22/2021

Number of Days to Update: 97

Next Scheduled EDR Contact: 03/07/2022 Data Release Frequency: Varies

ABANDONED MINES: Abandoned Mines

An inventory of land and water impacted by past mining (primarily coal mining) is maintained by OSMRE to provide information needed to implement the Surface Mining Control and Reclamation Act of 1977 (SMCRA). The inventory contains information on the location, type, and extent of AML impacts, as well as, information on the cost associated with the reclamation of those problems. The inventory is based upon field surveys by State, Tribal, and OSMRE program officials. It is dynamic to the extent that it is modified as new problems are identified and existing problems are reclaimed.

Date of Government Version: 09/14/2021 Date Data Arrived at EDR: 09/15/2021 Date Made Active in Reports: 12/15/2021

Number of Days to Update: 91

Source: Department of Interior Telephone: 202-208-2609 Last EDR Contact: 12/14/2021

Next Scheduled EDR Contact: 03/21/2022 Data Release Frequency: Quarterly

FINDS: Facility Index System/Facility Registry System

Facility Index System. FINDS contains both facility information and 'pointers' to other sources that contain more detail. EDR includes the following FINDS databases in this report: PCS (Permit Compliance System), AIRS (Aerometric Information Retrieval System), DOCKET (Enforcement Docket used to manage and track information on civil judicial enforcement cases for all environmental statutes), FURS (Federal Underground Injection Control), C-DOCKET (Criminal Docket System used to track criminal enforcement actions for all environmental statutes), FFIS (Federal Facilities Information System), STATE (State Environmental Laws and Statutes), and PADS (PCB Activity Data System).

Date of Government Version: 05/05/2021 Date Data Arrived at EDR: 05/18/2021 Date Made Active in Reports: 08/17/2021

Number of Days to Update: 91

Source: EPA

Telephone: (415) 947-8000 Last EDR Contact: 11/22/2021

Next Scheduled EDR Contact: 03/14/2022 Data Release Frequency: Quarterly

DOCKET HWC: Hazardous Waste Compliance Docket Listing

A complete list of the Federal Agency Hazardous Waste Compliance Docket Facilities.

Date of Government Version: 05/06/2021 Date Data Arrived at EDR: 05/21/2021 Date Made Active in Reports: 08/11/2021

Number of Days to Update: 82

Source: Environmental Protection Agency

Telephone: 202-564-0527 Last EDR Contact: 11/23/2021

Next Scheduled EDR Contact: 03/07/2022 Data Release Frequency: Varies

UXO: Unexploded Ordnance Sites

A listing of unexploded ordnance site locations

Date of Government Version: 12/31/2018 Date Data Arrived at EDR: 07/02/2020 Date Made Active in Reports: 09/17/2020

Number of Days to Update: 77

Source: Department of Defense Telephone: 703-704-1564 Last EDR Contact: 01/11/2022

Next Scheduled EDR Contact: 04/25/2022 Data Release Frequency: Varies

ECHO: Enforcement & Compliance History Information

ECHO provides integrated compliance and enforcement information for about 800,000 regulated facilities nationwide.

Date of Government Version: 01/01/2022 Date Data Arrived at EDR: 01/04/2022 Date Made Active in Reports: 01/10/2022

Number of Days to Update: 6

Source: Environmental Protection Agency

Telephone: 202-564-2280 Last EDR Contact: 01/04/2022

Next Scheduled EDR Contact: 04/18/2022 Data Release Frequency: Quarterly

FUELS PROGRAM: EPA Fuels Program Registered Listing

This listing includes facilities that are registered under the Part 80 (Code of Federal Regulations) EPA Fuels

Programs. All companies now are required to submit new and updated registrations.

Date of Government Version: 11/15/2021 Date Data Arrived at EDR: 11/15/2021 Date Made Active in Reports: 02/01/2022

Number of Days to Update: 78

Source: EPA

Telephone: 800-385-6164 Last EDR Contact: 11/15/2021

Next Scheduled EDR Contact: 02/28/2022 Data Release Frequency: Quarterly

CA BOND EXP. PLAN: Bond Expenditure Plan

Department of Health Services developed a site-specific expenditure plan as the basis for an appropriation of

Hazardous Substance Cleanup Bond Act funds. It is not updated.

Date of Government Version: 01/01/1989 Date Data Arrived at EDR: 07/27/1994 Date Made Active in Reports: 08/02/1994

Number of Days to Update: 6

Source: Department of Health Services

Telephone: 916-255-2118 Last EDR Contact: 05/31/1994 Next Scheduled EDR Contact: N/A

Data Release Frequency: No Update Planned

CORTESE: "Cortese" Hazardous Waste & Substances Sites List

The sites for the list are designated by the State Water Resource Control Board (LUST), the Integrated Waste

Board (SWF/LS), and the Department of Toxic Substances Control (Cal-Sites).

Date of Government Version: 09/20/2021 Date Data Arrived at EDR: 09/21/2021 Date Made Active in Reports: 12/08/2021

Number of Days to Update: 78

Source: CAL EPA/Office of Emergency Information

Telephone: 916-323-3400 Last EDR Contact: 12/16/2021

Next Scheduled EDR Contact: 04/04/2022 Data Release Frequency: Quarterly

CUPA LIVERMORE-PLEASANTON: CUPA Facility Listing

list of facilities associated with the various CUPA programs in Livermore-Pleasanton

Date of Government Version: 05/01/2019 Date Data Arrived at EDR: 05/14/2019 Date Made Active in Reports: 07/17/2019

Number of Days to Update: 64

Source: Livermore-Pleasanton Fire Department

Telephone: 925-454-2361 Last EDR Contact: 11/19/2021

Next Scheduled EDR Contact: 02/21/2022 Data Release Frequency: Varies

DRYCLEANERS: Cleaner Facilities

A list of drycleaner related facilities that have EPA ID numbers. These are facilities with certain SIC codes: power laundries, family and commercial; garment pressing and cleaner's agents; linen supply; coin-operated laundries and cleaning; drycleaning plants, except rugs; carpet and upholster cleaning; industrial launderers; laundry and garment services.

Date of Government Version: 08/27/2021 Date Data Arrived at EDR: 09/01/2021 Date Made Active in Reports: 11/19/2021

Number of Days to Update: 79

Source: Department of Toxic Substance Control

Telephone: 916-327-4498 Last EDR Contact: 01/24/2022

Next Scheduled EDR Contact: 03/14/2022 Data Release Frequency: Annually

DRYCLEAN SOUTH COAST: South Coast Air Quality Management District Drycleaner Listing

A listing of dry cleaners in the South Coast Air Quality Management District

Date of Government Version: 08/18/2021 Date Data Arrived at EDR: 08/23/2021 Date Made Active in Reports: 11/12/2021

Number of Days to Update: 81

Source: South Coast Air Quality Management District

Telephone: 909-396-3211 Last EDR Contact: 11/16/2021

Next Scheduled EDR Contact: 03/07/2022 Data Release Frequency: Varies

DRYCLEAN AVAQMD: Antelope Valley Air Quality Management District Drycleaner Listing

A listing of dry cleaners in the Antelope Valley Air Quality Management District.

Date of Government Version: 08/24/2021 Date Data Arrived at EDR: 08/25/2021 Date Made Active in Reports: 11/17/2021

Number of Days to Update: 84

Source: Antelope Valley Air Quality Management District

Telephone: 661-723-8070 Last EDR Contact: 11/23/2021

Next Scheduled EDR Contact: 03/14/2022 Data Release Frequency: Varies

EMI: Emissions Inventory Data

Toxics and criteria pollutant emissions data collected by the ARB and local air pollution agencies.

Date of Government Version: 12/31/2019 Date Data Arrived at EDR: 06/10/2021 Date Made Active in Reports: 08/27/2021

Number of Days to Update: 78

Source: California Air Resources Board

Telephone: 916-322-2990 Last EDR Contact: 12/17/2021

Next Scheduled EDR Contact: 03/28/2022 Data Release Frequency: Varies

ENF: Enforcement Action Listing

A listing of Water Board Enforcement Actions. Formal is everything except Oral/Verbal Communication, Notice of

Violation, Expedited Payment Letter, and Staff Enforcement Letter.

Date of Government Version: 04/16/2021 Date Data Arrived at EDR: 04/20/2021 Date Made Active in Reports: 07/07/2021

Number of Days to Update: 78

Source: State Water Resoruces Control Board

Telephone: 916-445-9379 Last EDR Contact: 01/28/2022

Next Scheduled EDR Contact: 05/02/2022

Data Release Frequency: Varies

Financial Assurance 1: Financial Assurance Information Listing

Financial Assurance information

Date of Government Version: 10/05/2021 Date Data Arrived at EDR: 10/06/2021 Date Made Active in Reports: 12/29/2021

Number of Days to Update: 84

Source: Department of Toxic Substances Control

Telephone: 916-255-3628 Last EDR Contact: 01/13/2022

Next Scheduled EDR Contact: 05/02/2022 Data Release Frequency: Varies

Financial Assurance 2: Financial Assurance Information Listing

A listing of financial assurance information for solid waste facilities. Financial assurance is intended to ensure that resources are available to pay for the cost of closure, post-closure care, and corrective measures if the owner or operator of a regulated facility is unable or unwilling to pay.

Date of Government Version: 08/13/2021 Date Data Arrived at EDR: 08/13/2021 Date Made Active in Reports: 11/05/2021

Number of Days to Update: 84

Source: California Integrated Waste Management Board

Telephone: 916-341-6066 Last EDR Contact: 11/16/2021

Next Scheduled EDR Contact: 02/21/2022 Data Release Frequency: Varies

HAZNET: Facility and Manifest Data

Facility and Manifest Data. The data is extracted from the copies of hazardous waste manifests received each year by the DTSC. The annual volume of manifests is typically 700,000 - 1,000,000 annually, representing approximately 350,000 - 500,000 shipments. Data are from the manifests submitted without correction, and therefore many contain some invalid values for data elements such as generator ID, TSD ID, waste category, and disposal method. This database begins with calendar year 1993.

Date of Government Version: 12/31/2019 Date Data Arrived at EDR: 04/15/2020 Date Made Active in Reports: 07/02/2020

Number of Days to Update: 78

Source: California Environmental Protection Agency

Telephone: 916-255-1136 Last EDR Contact: 01/07/2022

Next Scheduled EDR Contact: 04/18/2022 Data Release Frequency: Annually

ICE: ICE

Contains data pertaining to the Permitted Facilities with Inspections / Enforcements sites tracked in Envirostor.

Date of Government Version: 08/13/2021 Date Data Arrived at EDR: 08/13/2021 Date Made Active in Reports: 11/08/2021

Number of Days to Update: 87

Source: Department of Toxic Subsances Control

Telephone: 877-786-9427 Last EDR Contact: 11/15/2021

Next Scheduled EDR Contact: 02/28/2022 Data Release Frequency: Quarterly

HIST CORTESE: Hazardous Waste & Substance Site List

The sites for the list are designated by the State Water Resource Control Board [LUST], the Integrated Waste Board [SWF/LS], and the Department of Toxic Substances Control [CALSITES]. This listing is no longer updated by the state agency.

Date of Government Version: 04/01/2001 Date Data Arrived at EDR: 01/22/2009 Date Made Active in Reports: 04/08/2009

Number of Days to Update: 76

Source: Department of Toxic Substances Control

Telephone: 916-323-3400 Last EDR Contact: 01/22/2009 Next Scheduled EDR Contact: N/A

Data Release Frequency: No Update Planned

HWP: EnviroStor Permitted Facilities Listing

Detailed information on permitted hazardous waste facilities and corrective action ("cleanups") tracked in EnviroStor.

Date of Government Version: 08/13/2021 Date Data Arrived at EDR: 08/13/2021 Date Made Active in Reports: 11/08/2021

Number of Days to Update: 87

Source: Department of Toxic Substances Control

Telephone: 916-323-3400 Last EDR Contact: 11/15/2021

Next Scheduled EDR Contact: 02/28/2022 Data Release Frequency: Quarterly

HWT: Registered Hazardous Waste Transporter Database

A listing of hazardous waste transporters. In California, unless specifically exempted, it is unlawful for any person to transport hazardous wastes unless the person holds a valid registration issued by DTSC. A hazardous waste transporter registration is valid for one year and is assigned a unique registration number.

Date of Government Version: 10/04/2021 Date Data Arrived at EDR: 10/05/2021 Date Made Active in Reports: 12/22/2021

Number of Days to Update: 78

Source: Department of Toxic Substances Control

Telephone: 916-440-7145 Last EDR Contact: 01/04/2022

Next Scheduled EDR Contact: 04/18/2022 Data Release Frequency: Quarterly

MINES: Mines Site Location Listing

A listing of mine site locations from the Office of Mine Reclamation.

Date of Government Version: 09/07/2021 Date Data Arrived at EDR: 09/07/2021 Date Made Active in Reports: 11/29/2021

Number of Days to Update: 83

Source: Department of Conservation Telephone: 916-322-1080

Last EDR Contact: 12/07/2021

Next Scheduled EDR Contact: 03/21/2022 Data Release Frequency: Quarterly

MWMP: Medical Waste Management Program Listing

The Medical Waste Management Program (MWMP) ensures the proper handling and disposal of medical waste by permitting and inspecting medical waste Offsite Treatment Facilities (PDF) and Transfer Stations (PDF) throughout the state. MWMP also oversees all Medical Waste Transporters.

Date of Government Version: 08/05/2021 Date Data Arrived at EDR: 08/31/2021 Date Made Active in Reports: 11/19/2021

Number of Days to Update: 80

Source: Department of Public Health Telephone: 916-558-1784 Last EDR Contact: 11/30/2021

Next Scheduled EDR Contact: 03/14/2022 Data Release Frequency: Varies

NPDES: NPDES Permits Listing

A listing of NPDES permits, including stormwater.

Date of Government Version: 11/09/2021 Date Data Arrived at EDR: 11/09/2021 Date Made Active in Reports: 01/27/2022

Number of Days to Update: 79

Source: State Water Resources Control Board

Telephone: 916-445-9379 Last EDR Contact: 11/09/2021

Next Scheduled EDR Contact: 02/21/2022 Data Release Frequency: Quarterly

PEST LIC: Pesticide Regulation Licenses Listing

A listing of licenses and certificates issued by the Department of Pesticide Regulation. The DPR issues licenses and/or certificates to: Persons and businesses that apply or sell pesticides; Pest control dealers and brokers; Persons who advise on agricultural pesticide applications.

Date of Government Version: 08/30/2021 Date Data Arrived at EDR: 08/31/2021 Date Made Active in Reports: 11/19/2021

Number of Days to Update: 80

Source: Department of Pesticide Regulation

Telephone: 916-445-4038 Last EDR Contact: 11/30/2021

Next Scheduled EDR Contact: 03/14/2022 Data Release Frequency: Quarterly

PROC: Certified Processors Database A listing of certified processors.

> Date of Government Version: 06/04/2021 Date Data Arrived at EDR: 06/04/2021 Date Made Active in Reports: 08/27/2021

Number of Days to Update: 84

Source: Department of Conservation

Telephone: 916-323-3836 Last EDR Contact: 11/29/2021

Next Scheduled EDR Contact: 03/21/2022 Data Release Frequency: Quarterly

NOTIFY 65: Proposition 65 Records

Listings of all Proposition 65 incidents reported to counties by the State Water Resources Control Board and the Regional Water Quality Control Board. This database is no longer updated by the reporting agency.

Date of Government Version: 03/12/2021 Date Data Arrived at EDR: 03/16/2021 Date Made Active in Reports: 06/01/2021

Number of Days to Update: 77

Source: State Water Resources Control Board

Telephone: 916-445-3846 Last EDR Contact: 12/08/2021

Next Scheduled EDR Contact: 03/28/2022 Data Release Frequency: No Update Planned

UIC: UIC Listing

A listing of wells identified as underground injection wells, in the California Oil and Gas Wells database.

Date of Government Version: 06/03/2021 Date Data Arrived at EDR: 06/03/2021 Date Made Active in Reports: 08/25/2021

Number of Days to Update: 83

Source: Deaprtment of Conservation Telephone: 916-445-2408 Last EDR Contact: 12/07/2021

Next Scheduled EDR Contact: 03/21/2022 Data Release Frequency: Varies

UIC GEO: Underground Injection Control Sites (GEOTRACKER)

Underground control injection sites

Date of Government Version: 09/07/2021 Date Data Arrived at EDR: 09/07/2021 Date Made Active in Reports: 11/29/2021

Number of Days to Update: 83

Source: State Water Resource Control Board

Telephone: 866-480-1028 Last EDR Contact: 12/07/2021

Next Scheduled EDR Contact: 03/21/2022 Data Release Frequency: Varies

WASTEWATER PITS: Oil Wastewater Pits Listing

Water officials discovered that oil producers have been dumping chemical-laden wastewater into hundreds of unlined pits that are operating without proper permits. Inspections completed by the Central Valley Regional Water Quality Control Board revealed the existence of previously unidentified waste sites. The water boards review found that more than one-third of the region's active disposal pits are operating without permission.

Date of Government Version: 02/11/2021 Date Data Arrived at EDR: 07/01/2021 Date Made Active in Reports: 09/29/2021

Number of Days to Update: 90

Source: RWQCB, Central Valley Region

Telephone: 559-445-5577 Last EDR Contact: 01/07/2022

Next Scheduled EDR Contact: 04/18/2022

Data Release Frequency: Varies

WDS: Waste Discharge System

Sites which have been issued waste discharge requirements.

Date of Government Version: 06/19/2007 Date Data Arrived at EDR: 06/20/2007 Date Made Active in Reports: 06/29/2007

Number of Days to Update: 9

Source: State Water Resources Control Board

Telephone: 916-341-5227 Last EDR Contact: 11/15/2021

Next Scheduled EDR Contact: 02/28/2022 Data Release Frequency: No Update Planned

WIP: Well Investigation Program Case List

Well Investigation Program case in the San Gabriel and San Fernando Valley area.

Date of Government Version: 07/03/2009 Date Data Arrived at EDR: 07/21/2009 Date Made Active in Reports: 08/03/2009

Number of Days to Update: 13

Source: Los Angeles Water Quality Control Board

Telephone: 213-576-6726 Last EDR Contact: 12/14/2021

Next Scheduled EDR Contact: 04/04/2022 Data Release Frequency: No Update Planned

MILITARY PRIV SITES: Military Privatized Sites (GEOTRACKER)

Military privatized sites

Date of Government Version: 09/07/2021 Date Data Arrived at EDR: 09/07/2021 Date Made Active in Reports: 11/29/2021

Number of Days to Update: 83

Source: State Water Resources Control Board

Telephone: 866-480-1028 Last EDR Contact: 12/07/2021

Next Scheduled EDR Contact: 03/21/2022 Data Release Frequency: Varies

PROJECT: Project Sites (GEOTRACKER)

Projects sites

Date of Government Version: 09/07/2021 Date Data Arrived at EDR: 09/07/2021 Date Made Active in Reports: 11/29/2021

Number of Days to Update: 83

Source: State Water Resources Control Board

Telephone: 866-480-1028 Last EDR Contact: 12/07/2021

Next Scheduled EDR Contact: 03/21/2022 Data Release Frequency: Varies

WDR: Waste Discharge Requirements Listing

In general, the Waste Discharge Requirements (WDRs) Program (sometimes also referred to as the "Non Chapter 15 (Non 15) Program") regulates point discharges that are exempt pursuant to Subsection 20090 of Title 27 and not subject to the Federal Water Pollution Control Act. Exemptions from Title 27 may be granted for nine categories of discharges (e.g., sewage, wastewater, etc.) that meet, and continue to meet, the preconditions listed for each specific exemption. The scope of the WDRs Program also includes the discharge of wastes classified as inert, pursuant to section 20230 of Title 27.

Date of Government Version: 09/07/2021 Date Data Arrived at EDR: 09/08/2021 Date Made Active in Reports: 12/01/2021

Number of Days to Update: 84

Source: State Water Resources Control Board

Telephone: 916-341-5810 Last EDR Contact: 12/07/2021

Next Scheduled EDR Contact: 03/21/2022 Data Release Frequency: Quarterly

CIWQS: California Integrated Water Quality System

The California Integrated Water Quality System (CIWQS) is a computer system used by the State and Regional Water Quality Control Boards to track information about places of environmental interest, manage permits and other orders, track inspections, and manage violations and enforcement activities.

Date of Government Version: 08/30/2021 Date Data Arrived at EDR: 08/31/2021 Date Made Active in Reports: 11/19/2021

Number of Days to Update: 80

Source: State Water Resources Control Board

Telephone: 866-794-4977 Last EDR Contact: 11/30/2021

Next Scheduled EDR Contact: 03/14/2022 Data Release Frequency: Varies

CERS: CalEPA Regulated Site Portal Data

The CalEPA Regulated Site Portal database combines data about environmentally regulated sites and facilities in California into a single database. It combines data from a variety of state and federal databases, and provides an overview of regulated activities across the spectrum of environmental programs for any given location in California. These activities include hazardous materials and waste, state and federal cleanups, impacted ground and surface waters, and toxic materials

Date of Government Version: 10/18/2021 Date Data Arrived at EDR: 10/19/2021 Date Made Active in Reports: 01/12/2022

Number of Days to Update: 85

Source: California Environmental Protection Agency

Telephone: 916-323-2514 Last EDR Contact: 01/19/2022

Next Scheduled EDR Contact: 05/02/2022 Data Release Frequency: Varies

NON-CASE INFO: Non-Case Information Sites (GEOTRACKER)

Non-Case Information sites

Date of Government Version: 09/07/2021 Date Data Arrived at EDR: 09/07/2021 Date Made Active in Reports: 11/29/2021

Number of Days to Update: 83

Source: State Water Resources Control Board

Telephone: 866-480-1028 Last EDR Contact: 12/07/2021

Next Scheduled EDR Contact: 03/21/2022 Data Release Frequency: Varies

OTHER OIL GAS: Other Oil & Gas Projects Sites (GEOTRACKER)

Other Oil & Gas Projects sites

Date of Government Version: 09/07/2021 Date Data Arrived at EDR: 09/07/2021 Date Made Active in Reports: 11/29/2021

Number of Days to Update: 83

Source: State Water Resources Control Board

Telephone: 866-480-1028 Last EDR Contact: 12/07/2021

Next Scheduled EDR Contact: 03/21/2022 Data Release Frequency: Varies

PROD WATER PONDS: Produced Water Ponds Sites (GEOTRACKER)

Produced water ponds sites

Date of Government Version: 09/07/2021 Date Data Arrived at EDR: 09/07/2021 Date Made Active in Reports: 11/29/2021

Number of Days to Update: 83

Source: State Water Resources Control Board

Telephone: 866-480-1028 Last EDR Contact: 12/07/2021

Next Scheduled EDR Contact: 03/21/2022

Data Release Frequency: Varies

SAMPLING POINT: Sampling Point? Public Sites (GEOTRACKER)

Sampling point - public sites

Date of Government Version: 09/07/2021 Date Data Arrived at EDR: 09/07/2021 Date Made Active in Reports: 11/29/2021

Number of Days to Update: 83

Source: State Water Resources Control Board

Telephone: 866-480-1028 Last EDR Contact: 12/07/2021

Next Scheduled EDR Contact: 03/21/2022 Data Release Frequency: Varies

WELL STIM PROJ: Well Stimulation Project (GEOTRACKER)

Includes areas of groundwater monitoring plans, a depiction of the monitoring network, and the facilities, boundaries, and subsurface characteristics of the oilfield and the features (oil and gas wells, produced water ponds, UIC

wells, water supply wells, etc?) being monitored

Date of Government Version: 09/07/2021 Date Data Arrived at EDR: 09/07/2021 Date Made Active in Reports: 11/29/2021

Number of Days to Update: 83

Source: State Water Resources Control Board

Telephone: 866-480-1028 Last EDR Contact: 12/07/2021

Next Scheduled EDR Contact: 03/21/2022 Data Release Frequency: Varies

PCS INACTIVE: Listing of Inactive PCS Permits

An inactive permit is a facility that has shut down or is no longer discharging.

Date of Government Version: 11/05/2014
Date Data Arrived at EDR: 01/06/2015
Date Made Active in Reports: 05/06/2015

Number of Days to Update: 120

Source: EPA

Telephone: 202-564-2496 Last EDR Contact: 12/29/2021

Next Scheduled EDR Contact: 04/18/2022 Data Release Frequency: Semi-Annually

PCS: Permit Compliance System

PCS is a computerized management information system that contains data on National Pollutant Discharge Elimination System (NPDES) permit holding facilities. PCS tracks the permit, compliance, and enforcement status of NPDES facilities.

Date of Government Version: 07/14/2011 Date Data Arrived at EDR: 08/05/2011 Date Made Active in Reports: 09/29/2011

Number of Days to Update: 55

Source: EPA, Office of Water Telephone: 202-564-2496 Last EDR Contact: 12/29/2021

Next Scheduled EDR Contact: 04/18/2022 Data Release Frequency: Semi-Annually

HWTS: Hazardous Waste Tracking System

DTSC maintains the Hazardous Waste Tracking System that stores ID number information since the early 1980s and manifest data since 1993. The system collects both manifest copies from the generator and destination facility.

Date of Government Version: 07/13/2021 Date Data Arrived at EDR: 07/14/2021 Date Made Active in Reports: 10/06/2021

Number of Days to Update: 84

Source: Department of Toxic Substances Control

Telephone: 916-324-2444 Last EDR Contact: 01/28/2022

Next Scheduled EDR Contact: 04/18/2022 Data Release Frequency: Varies

MINES MRDS: Mineral Resources Data System

Mineral Resources Data System

Date of Government Version: 04/06/2018 Date Data Arrived at EDR: 10/21/2019 Date Made Active in Reports: 10/24/2019

Number of Days to Update: 3

Source: USGS

Telephone: 703-648-6533 Last EDR Contact: 11/23/2021

Next Scheduled EDR Contact: 03/07/2022 Data Release Frequency: Varies

PCS ENF: Enforcement data

No description is available for this data

Date of Government Version: 12/31/2014 Date Data Arrived at EDR: 02/05/2015 Date Made Active in Reports: 03/06/2015

Number of Days to Update: 29

Source: EPA

Telephone: 202-564-2497 Last EDR Contact: 12/29/2021

Next Scheduled EDR Contact: 04/18/2022 Data Release Frequency: Varies

EDR HIGH RISK HISTORICAL RECORDS

EDR Exclusive Records

EDR MGP: EDR Proprietary Manufactured Gas Plants

The EDR Proprietary Manufactured Gas Plant Database includes records of coal gas plants (manufactured gas plants) compiled by EDR's researchers. Manufactured gas sites were used in the United States from the 1800's to 1950's to produce a gas that could be distributed and used as fuel. These plants used whale oil, rosin, coal, or a mixture of coal, oil, and water that also produced a significant amount of waste. Many of the byproducts of the gas production, such as coal tar (oily waste containing volatile and non-volatile chemicals), sludges, oils and other compounds are potentially hazardous to human health and the environment. The byproduct from this process was frequently disposed of directly at the plant site and can remain or spread slowly, serving as a continuous source of soil and groundwater contamination.

Date of Government Version: N/A Date Data Arrived at EDR: N/A Date Made Active in Reports: N/A

Number of Days to Update: N/A

Source: EDR, Inc. Telephone: N/A Last EDR Contact: N/A

Next Scheduled EDR Contact: N/A

Data Release Frequency: No Update Planned

EDR Hist Auto: EDR Exclusive Historical Auto Stations

EDR has searched selected national collections of business directories and has collected listings of potential gas station/filling station/service station sites that were available to EDR researchers. EDR's review was limited to those categories of sources that might, in EDR's opinion, include gas station/filling station/service station establishments. The categories reviewed included, but were not limited to gas, gas station, gasoline station, filling station, auto, automobile repair, auto service station, service station, etc. This database falls within a category of information EDR classifies as "High Risk Historical Records", or HRHR. EDR's HRHR effort presents unique and sometimes proprietary data about past sites and operations that typically create environmental concerns, but may not show up in current government records searches.

Date of Government Version: N/A Date Data Arrived at EDR: N/A Date Made Active in Reports: N/A

Number of Days to Update: N/A

Source: EDR, Inc. Telephone: N/A Last EDR Contact: N/A

Next Scheduled EDR Contact: N/A Data Release Frequency: Varies

EDR Hist Cleaner: EDR Exclusive Historical Cleaners

EDR has searched selected national collections of business directories and has collected listings of potential dry cleaner sites that were available to EDR researchers. EDR's review was limited to those categories of sources that might, in EDR's opinion, include dry cleaning establishments. The categories reviewed included, but were not limited to dry cleaners, cleaners, laundry, laundromat, cleaning/laundry, wash & dry etc. This database falls within a category of information EDR classifies as "High Risk Historical Records", or HRHR. EDR's HRHR effort presents unique and sometimes proprietary data about past sites and operations that typically create environmental concerns, but may not show up in current government records searches.

Date of Government Version: N/A Date Data Arrived at EDR: N/A Date Made Active in Reports: N/A

Number of Days to Update: N/A

Source: EDR, Inc. Telephone: N/A Last EDR Contact: N/A

Next Scheduled EDR Contact: N/A Data Release Frequency: Varies

EDR RECOVERED GOVERNMENT ARCHIVES

Exclusive Recovered Govt. Archives

RGA LF: Recovered Government Archive Solid Waste Facilities List

The EDR Recovered Government Archive Landfill database provides a list of landfills derived from historical databases and includes many records that no longer appear in current government lists. Compiled from Records formerly available from the Department of Resources Recycling and Recovery in California.

Date of Government Version: N/A Date Data Arrived at EDR: 07/01/2013 Date Made Active in Reports: 01/13/2014 Number of Days to Update: 196

Source: Department of Resources Recycling and Recovery Telephone: N/A

Last EDR Contact: 06/01/2012 Next Scheduled EDR Contact: N/A Data Release Frequency: Varies

RGA LUST: Recovered Government Archive Leaking Underground Storage Tank

The EDR Recovered Government Archive Leaking Underground Storage Tank database provides a list of LUST incidents derived from historical databases and includes many records that no longer appear in current government lists. Compiled from Records formerly available from the State Water Resources Control Board in California.

Date of Government Version: N/A Date Data Arrived at EDR: 07/01/2013 Date Made Active in Reports: 12/30/2013 Number of Days to Update: 182

Source: State Water Resources Control Board Telephone: N/A Last EDR Contact: 06/01/2012

Next Scheduled EDR Contact: N/A Data Release Frequency: Varies

COUNTY RECORDS

ALAMEDA COUNTY:

CS ALAMEDA: Contaminated Sites

A listing of contaminated sites overseen by the Toxic Release Program (oil and groundwater contamination from chemical releases and spills) and the Leaking Underground Storage Tank Program (soil and ground water contamination from leaking petroleum USTs).

Date of Government Version: 01/09/2019 Date Data Arrived at EDR: 01/11/2019 Date Made Active in Reports: 03/05/2019

Number of Days to Update: 53

Source: Alameda County Environmental Health Services

Telephone: 510-567-6700 Last EDR Contact: 12/28/2021

Next Scheduled EDR Contact: 04/18/2022 Data Release Frequency: Semi-Annually

UST ALAMEDA: Underground Tanks

Underground storage tank sites located in Alameda county.

Date of Government Version: 09/30/2021 Date Data Arrived at EDR: 10/01/2021 Date Made Active in Reports: 12/15/2021

Number of Days to Update: 75

Source: Alameda County Environmental Health Services

Telephone: 510-567-6700 Last EDR Contact: 12/28/2021

Next Scheduled EDR Contact: 04/18/2022 Data Release Frequency: Semi-Annually

AMADOR COUNTY:

CUPA AMADOR: CUPA Facility List

Cupa Facility List

Date of Government Version: 11/01/2021 Date Data Arrived at EDR: 11/02/2021 Date Made Active in Reports: 01/24/2022

Number of Days to Update: 83

Source: Amador County Environmental Health

Telephone: 209-223-6439 Last EDR Contact: 01/28/2022

Next Scheduled EDR Contact: 05/16/2022

Data Release Frequency: Varies

BUTTE COUNTY:

CUPA BUTTE: CUPA Facility Listing

Cupa facility list.

Date of Government Version: 04/21/2017 Date Data Arrived at EDR: 04/25/2017 Date Made Active in Reports: 08/09/2017

Number of Days to Update: 106

Source: Public Health Department Telephone: 530-538-7149 Last EDR Contact: 12/28/2021

Next Scheduled EDR Contact: 04/18/2022 Data Release Frequency: No Update Planned

CALVERAS COUNTY:

CUPA CALVERAS: CUPA Facility Listing

Cupa Facility Listing

Date of Government Version: 09/15/2021 Date Data Arrived at EDR: 09/16/2021 Date Made Active in Reports: 12/09/2021

Number of Days to Update: 84

Source: Calveras County Environmental Health

Telephone: 209-754-6399 Last EDR Contact: 12/28/2021

Next Scheduled EDR Contact: 04/04/2022 Data Release Frequency: Quarterly

COLUSA COUNTY:

CUPA COLUSA: CUPA Facility List

Cupa facility list.

Date of Government Version: 04/06/2020 Date Data Arrived at EDR: 04/23/2020 Date Made Active in Reports: 07/10/2020

Number of Days to Update: 78

Source: Health & Human Services Telephone: 530-458-0396 Last EDR Contact: 01/28/2022

Next Scheduled EDR Contact: 05/16/2022 Data Release Frequency: Semi-Annually

CONTRA COSTA COUNTY:

SL CONTRA COSTA: Site List

List includes sites from the underground tank, hazardous waste generator and business plan/2185 programs.

Date of Government Version: 10/22/2021 Date Data Arrived at EDR: 10/26/2021 Date Made Active in Reports: 01/19/2022

Number of Days to Update: 85

Source: Contra Costa Health Services Department

Telephone: 925-646-2286 Last EDR Contact: 01/24/2022

Next Scheduled EDR Contact: 05/09/2022 Data Release Frequency: Semi-Annually

DEL NORTE COUNTY:

CUPA DEL NORTE: CUPA Facility List

Cupa Facility list

Date of Government Version: 10/01/2021 Date Data Arrived at EDR: 11/02/2021 Date Made Active in Reports: 01/24/2022

Number of Days to Update: 83

Source: Del Norte County Environmental Health Division

Telephone: 707-465-0426 Last EDR Contact: 01/24/2022

Next Scheduled EDR Contact: 05/09/2022

Data Release Frequency: Varies

EL DORADO COUNTY:

CUPA EL DORADO: CUPA Facility List

CUPA facility list.

Date of Government Version: 07/30/2021 Date Data Arrived at EDR: 08/03/2021 Date Made Active in Reports: 10/26/2021

Number of Days to Update: 84

Source: El Dorado County Environmental Management Department

Telephone: 530-621-6623 Last EDR Contact: 01/24/2022

Next Scheduled EDR Contact: 05/09/2022

Data Release Frequency: Varies

FRESNO COUNTY:

CUPA FRESNO: CUPA Resources List

Certified Unified Program Agency. CUPA's are responsible for implementing a unified hazardous materials and hazardous waste management regulatory program. The agency provides oversight of businesses that deal with hazardous materials, operate underground storage tanks or aboveground storage tanks.

Date of Government Version: 04/09/2021 Date Data Arrived at EDR: 06/23/2021 Date Made Active in Reports: 09/17/2021

Number of Days to Update: 86

Source: Dept. of Community Health Telephone: 559-445-3271 Last EDR Contact: 12/21/2021

Next Scheduled EDR Contact: 04/11/2022 Data Release Frequency: Semi-Annually

GLENN COUNTY:

CUPA GLENN: CUPA Facility List

Cupa facility list

Date of Government Version: 01/22/2018 Date Data Arrived at EDR: 01/24/2018 Date Made Active in Reports: 03/14/2018

Number of Days to Update: 49

Source: Glenn County Air Pollution Control District

Telephone: 830-934-6500 Last EDR Contact: 01/13/2022

Next Scheduled EDR Contact: 05/02/2022 Data Release Frequency: No Update Planned

HUMBOLDT COUNTY:

CUPA HUMBOLDT: CUPA Facility List

CUPA facility list.

Date of Government Version: 08/12/2021 Date Data Arrived at EDR: 08/12/2021 Date Made Active in Reports: 11/08/2021

Number of Days to Update: 88

Source: Humboldt County Environmental Health

Telephone: N/A

Last EDR Contact: 11/11/2021

Next Scheduled EDR Contact: 02/28/2022 Data Release Frequency: Semi-Annually

IMPERIAL COUNTY:

CUPA IMPERIAL: CUPA Facility List

Cupa facility list.

Date of Government Version: 10/18/2021 Date Data Arrived at EDR: 10/20/2021 Date Made Active in Reports: 01/12/2022

Number of Days to Update: 84

Source: San Diego Border Field Office

Telephone: 760-339-2777 Last EDR Contact: 01/13/2022

Next Scheduled EDR Contact: 05/02/2022

Data Release Frequency: Varies

INYO COUNTY:

CUPA INYO: CUPA Facility List

Cupa facility list.

Date of Government Version: 04/02/2018 Date Data Arrived at EDR: 04/03/2018 Date Made Active in Reports: 06/14/2018

Number of Days to Update: 72

Source: Inyo County Environmental Health Services

Telephone: 760-878-0238 Last EDR Contact: 11/11/2021

Next Scheduled EDR Contact: 02/28/2022

Data Release Frequency: Varies

KERN COUNTY:

CUPA KERN: CUPA Facility List

A listing of sites included in the Kern County Hazardous Material Business Plan.

Date of Government Version: 11/10/2021 Date Data Arrived at EDR: 11/12/2021 Date Made Active in Reports: 02/02/2022

Number of Days to Update: 82

Source: Kern County Public Health Telephone: 661-321-3000 Last EDR Contact: 01/28/2022

Next Scheduled EDR Contact: 05/16/2022

Data Release Frequency: Varies

UST KERN: Underground Storage Tank Sites & Tank Listing

Kern County Sites and Tanks Listing.

Date of Government Version: 11/10/2021 Date Data Arrived at EDR: 11/12/2021 Date Made Active in Reports: 02/02/2022

Number of Days to Update: 82

Source: Kern County Environment Health Services Department

Telephone: 661-862-8700 Last EDR Contact: 01/28/2022

Next Scheduled EDR Contact: 05/16/2022 Data Release Frequency: Quarterly

KINGS COUNTY:

CUPA KINGS: CUPA Facility List

A listing of sites included in the county's Certified Unified Program Agency database. California's Secretary for Environmental Protection established the unified hazardous materials and hazardous waste regulatory program as required by chapter 6.11 of the California Health and Safety Code. The Unified Program consolidates the administration, permits, inspections, and enforcement activities.

Date of Government Version: 12/03/2020 Date Data Arrived at EDR: 01/26/2021 Date Made Active in Reports: 04/14/2021

Number of Days to Update: 78

Source: Kings County Department of Public Health

Telephone: 559-584-1411 Last EDR Contact: 12/22/2021

Next Scheduled EDR Contact: 02/28/2022

Data Release Frequency: Varies

LAKE COUNTY:

CUPA LAKE: CUPA Facility List

Cupa facility list

Date of Government Version: 11/04/2021 Date Data Arrived at EDR: 11/05/2021 Date Made Active in Reports: 01/24/2022

Number of Days to Update: 80

Source: Lake County Environmental Health

Telephone: 707-263-1164 Last EDR Contact: 01/10/2022

Next Scheduled EDR Contact: 04/25/2022

Data Release Frequency: Varies

LASSEN COUNTY:

CUPA LASSEN: CUPA Facility List

Cupa facility list

Date of Government Version: 07/31/2020 Date Data Arrived at EDR: 08/21/2020 Date Made Active in Reports: 11/09/2020

Number of Days to Update: 80

Source: Lassen County Environmental Health

Telephone: 530-251-8528 Last EDR Contact: 01/13/2022

Next Scheduled EDR Contact: 05/02/2022 Data Release Frequency: Varies

LOS ANGELES COUNTY:

AOCONCERN: Key Areas of Concerns in Los Angeles County

San Gabriel Valley areas where VOC contamination is at or above the MCL as designated by region 9 EPA office. Date of Government Version: 3/30/2009 Exide Site area is a cleanup plan of lead-impacted soil surrounding the former

Exide Facility as designated by the DTSC. Date of Government Version: 7/17/2017

Date of Government Version: 03/30/2009 Date Data Arrived at EDR: 03/31/2009 Date Made Active in Reports: 10/23/2009

Number of Days to Update: 206

Source: N/A Telephone: N/A

Last EDR Contact: 12/08/2021

Next Scheduled EDR Contact: 03/28/2022 Data Release Frequency: No Update Planned

HMS LOS ANGELES: HMS: Street Number List

Industrial Waste and Underground Storage Tank Sites.

Date of Government Version: 10/14/2021 Date Data Arrived at EDR: 10/19/2021 Date Made Active in Reports: 01/13/2022

Number of Days to Update: 86

Source: Department of Public Works

Telephone: 626-458-3517 Last EDR Contact: 01/13/2022

Next Scheduled EDR Contact: 04/18/2022 Data Release Frequency: Semi-Annually

LF LOS ANGELES: List of Solid Waste Facilities Solid Waste Facilities in Los Angeles County.

> Date of Government Version: 10/08/2021 Date Data Arrived at EDR: 10/08/2021 Date Made Active in Reports: 12/29/2021

Number of Days to Update: 82

Source: La County Department of Public Works

Telephone: 818-458-5185 Last EDR Contact: 01/11/2022

Next Scheduled EDR Contact: 04/25/2022

Data Release Frequency: Varies

LF LOS ANGELES CITY: City of Los Angeles Landfills

Landfills owned and maintained by the City of Los Angeles.

Date of Government Version: 01/01/2021 Date Data Arrived at EDR: 02/18/2021 Date Made Active in Reports: 05/10/2021

Number of Days to Update: 81

Source: Engineering & Construction Division

Telephone: 213-473-7869 Last EDR Contact: 01/07/2022

Next Scheduled EDR Contact: 04/25/2022 Data Release Frequency: Varies

LOS ANGELES AST: Active & Inactive AST Inventory

A listing of active & inactive above ground petroleum storage tank site locations, located in the City of Los Angeles.

Date of Government Version: 06/01/2019 Date Data Arrived at EDR: 06/25/2019 Date Made Active in Reports: 08/22/2019

Number of Days to Update: 58

Source: Los Angeles Fire Department

Telephone: 213-978-3800 Last EDR Contact: 12/16/2021

Next Scheduled EDR Contact: 04/04/2022

Data Release Frequency: Varies

LOS ANGELES CO LF METHANE: Methane Producing Landfills

This data was created on April 30, 2012 to represent known disposal sites in Los Angeles County that may produce and emanate methane gas. The shapefile contains disposal sites within Los Angeles County that once accepted degradable refuse material. Information used to create this data was extracted from a landfill survey performed by County Engineers (Major Waste System Map, 1973) as well as historical records from CalRecycle, Regional Water Quality Control Board, and Los Angeles County Department of Public Health

Date of Government Version: 10/12/2021 Date Data Arrived at EDR: 10/13/2021 Date Made Active in Reports: 01/04/2022

Number of Days to Update: 83

Source: Los Angeles County Department of Public Works

Telephone: 626-458-6973 Last EDR Contact: 01/07/2022

Next Scheduled EDR Contact: 04/25/2022 Data Release Frequency: No Update Planned

LOS ANGELES HM: Active & Inactive Hazardous Materials Inventory

A listing of active & inactive hazardous materials facility locations, located in the City of Los Angeles.

Date of Government Version: 04/19/2021 Date Data Arrived at EDR: 06/17/2021 Date Made Active in Reports: 06/28/2021

Number of Days to Update: 11

Source: Los Angeles Fire Department

Telephone: 213-978-3800 Last EDR Contact: 12/17/2021

Next Scheduled EDR Contact: 04/04/2022 Data Release Frequency: Varies

LOS ANGELES UST: Active & Inactive UST Inventory

A listing of active & inactive underground storage tank site locations and underground storage tank historical sites, located in the City of Los Angeles.

Date of Government Version: 04/19/2021 Date Data Arrived at EDR: 06/17/2021 Date Made Active in Reports: 09/14/2021

Number of Days to Update: 89

Source: Los Angeles Fire Department

Telephone: 213-978-3800 Last EDR Contact: 12/17/2021

Next Scheduled EDR Contact: 04/04/2022

Data Release Frequency: Varies

SITE MIT LOS ANGELES: Site Mitigation List

Industrial sites that have had some sort of spill or complaint.

Date of Government Version: 05/26/2021 Date Data Arrived at EDR: 07/09/2021 Date Made Active in Reports: 09/29/2021

Number of Days to Update: 82

Source: Community Health Services Telephone: 323-890-7806 Last EDR Contact: 01/13/2022

Next Scheduled EDR Contact: 04/24/2022 Data Release Frequency: Annually

UST EL SEGUNDO: City of El Segundo Underground Storage Tank Underground storage tank sites located in El Segundo city.

Date of Government Version: 01/21/2017 Date Data Arrived at EDR: 04/19/2017 Date Made Active in Reports: 05/10/2017

Number of Days to Update: 21

Source: City of El Segundo Fire Department

Telephone: 310-524-2236 Last EDR Contact: 01/07/2022

Next Scheduled EDR Contact: 04/25/2022 Data Release Frequency: No Update Planned

UST LONG BEACH: City of Long Beach Underground Storage Tank Underground storage tank sites located in the city of Long Beach.

Date of Government Version: 04/22/2019 Date Data Arrived at EDR: 04/23/2019 Date Made Active in Reports: 06/27/2019

Number of Days to Update: 65

Source: City of Long Beach Fire Department Telephone: 562-570-2563

Last EDR Contact: 01/13/2022

Next Scheduled EDR Contact: 05/02/2022

Data Release Frequency: Varies

UST TORRANCE: City of Torrance Underground Storage Tank
Underground storage tank sites located in the city of Torrance.

Date of Government Version: 02/02/2021 Date Data Arrived at EDR: 04/28/2021 Date Made Active in Reports: 07/13/2021

Number of Days to Update: 76

Source: City of Torrance Fire Department

Telephone: 310-618-2973 Last EDR Contact: 01/13/2022

Next Scheduled EDR Contact: 05/02/2022 Data Release Frequency: Semi-Annually

MADERA COUNTY:

CUPA MADERA: CUPA Facility List

A listing of sites included in the county's Certified Unified Program Agency database. California's Secretary for Environmental Protection established the unified hazardous materials and hazardous waste regulatory program as required by chapter 6.11 of the California Health and Safety Code. The Unified Program consolidates the administration, permits, inspections, and enforcement activities.

Date of Government Version: 08/10/2020 Date Data Arrived at EDR: 08/12/2020 Date Made Active in Reports: 10/23/2020

Number of Days to Update: 72

Source: Madera County Environmental Health

Telephone: 559-675-7823 Last EDR Contact: 11/11/2021

Next Scheduled EDR Contact: 02/28/2022 Data Release Frequency: Varies

MARIN COUNTY:

UST MARIN: Underground Storage Tank Sites Currently permitted USTs in Marin County.

> Date of Government Version: 09/26/2018 Date Data Arrived at EDR: 10/04/2018 Date Made Active in Reports: 11/02/2018

Number of Days to Update: 29

Source: Public Works Department Waste Management

Telephone: 415-473-6647 Last EDR Contact: 12/20/2021

Next Scheduled EDR Contact: 04/11/2022 Data Release Frequency: Semi-Annually

MENDOCINO COUNTY:

UST MENDOCINO: Mendocino County UST Database

A listing of underground storage tank locations in Mendocino County.

Date of Government Version: 09/22/2021 Date Data Arrived at EDR: 11/18/2021 Date Made Active in Reports: 11/22/2021

Number of Days to Update: 4

Source: Department of Public Health

Telephone: 707-463-4466 Last EDR Contact: 11/16/2021

Next Scheduled EDR Contact: 03/07/2022 Data Release Frequency: Annually

MERCED COUNTY:

CUPA MERCED: CUPA Facility List

CUPA facility list.

Date of Government Version: 08/11/2021 Date Data Arrived at EDR: 08/12/2021 Date Made Active in Reports: 11/08/2021

Number of Days to Update: 88

Source: Merced County Environmental Health

Telephone: 209-381-1094 Last EDR Contact: 11/23/2021

Next Scheduled EDR Contact: 02/28/2022

Data Release Frequency: Varies

MONO COUNTY:

CUPA MONO: CUPA Facility List **CUPA Facility List**

> Date of Government Version: 02/22/2021 Date Data Arrived at EDR: 03/02/2021 Date Made Active in Reports: 05/19/2021

Number of Days to Update: 78

Source: Mono County Health Department

Telephone: 760-932-5580 Last EDR Contact: 01/13/2022

Next Scheduled EDR Contact: 03/07/2022 Data Release Frequency: Varies

MONTEREY COUNTY:

CUPA MONTEREY: CUPA Facility Listing

CUPA Program listing from the Environmental Health Division.

Date of Government Version: 10/04/2021 Date Data Arrived at EDR: 10/06/2021 Date Made Active in Reports: 12/29/2021

Number of Days to Update: 84

Source: Monterey County Health Department

Telephone: 831-796-1297 Last EDR Contact: 01/07/2022

Next Scheduled EDR Contact: 04/11/2022

Data Release Frequency: Varies

NAPA COUNTY:

LUST NAPA: Sites With Reported Contamination

A listing of leaking underground storage tank sites located in Napa county.

Date of Government Version: 01/09/2017 Date Data Arrived at EDR: 01/11/2017 Date Made Active in Reports: 03/02/2017

Number of Days to Update: 50

Source: Napa County Department of Environmental Management

Telephone: 707-253-4269 Last EDR Contact: 11/16/2021

Next Scheduled EDR Contact: 03/07/2022 Data Release Frequency: No Update Planned

UST NAPA: Closed and Operating Underground Storage Tank Sites

Underground storage tank sites located in Napa county.

Date of Government Version: 09/05/2019 Date Data Arrived at EDR: 09/09/2019 Date Made Active in Reports: 10/31/2019

Number of Days to Update: 52

Source: Napa County Department of Environmental Management

Telephone: 707-253-4269 Last EDR Contact: 11/16/2021

Next Scheduled EDR Contact: 03/07/2022 Data Release Frequency: No Update Planned

NEVADA COUNTY:

CUPA NEVADA: CUPA Facility List CUPA facility list.

> Date of Government Version: 10/26/2021 Date Data Arrived at EDR: 10/27/2021 Date Made Active in Reports: 01/20/2022

Number of Days to Update: 85

Source: Community Development Agency

Telephone: 530-265-1467 Last EDR Contact: 01/24/2022

Next Scheduled EDR Contact: 05/09/2022 Data Release Frequency: Varies

ORANGE COUNTY:

IND SITE ORANGE: List of Industrial Site Cleanups

Petroleum and non-petroleum spills.

Date of Government Version: 10/08/2021 Date Data Arrived at EDR: 11/04/2021 Date Made Active in Reports: 01/24/2022

Number of Days to Update: 81

Source: Health Care Agency Telephone: 714-834-3446 Last EDR Contact: 01/31/2022

Next Scheduled EDR Contact: 05/16/2022 Data Release Frequency: Annually

LUST ORANGE: List of Underground Storage Tank Cleanups Orange County Underground Storage Tank Cleanups (LUST).

Date of Government Version: 10/08/2021 Date Data Arrived at EDR: 11/02/2021 Date Made Active in Reports: 01/24/2022

Number of Days to Update: 83

Source: Health Care Agency Telephone: 714-834-3446 Last EDR Contact: 01/31/2022

Next Scheduled EDR Contact: 05/16/2022 Data Release Frequency: Quarterly

UST ORANGE: List of Underground Storage Tank Facilities
Orange County Underground Storage Tank Facilities (UST).

Date of Government Version: 10/29/2021 Date Data Arrived at EDR: 10/29/2021 Date Made Active in Reports: 01/20/2022

Number of Days to Update: 83

Source: Health Care Agency Telephone: 714-834-3446 Last EDR Contact: 10/29/2021

Next Scheduled EDR Contact: 05/16/2022 Data Release Frequency: Quarterly

PLACER COUNTY:

MS PLACER: Master List of Facilities

List includes aboveground tanks, underground tanks and cleanup sites.

Date of Government Version: 09/07/2021 Date Data Arrived at EDR: 09/09/2021 Date Made Active in Reports: 11/29/2021

Number of Days to Update: 81

Source: Placer County Health and Human Services

Telephone: 530-745-2363 Last EDR Contact: 11/23/2021

Next Scheduled EDR Contact: 03/14/2022 Data Release Frequency: Semi-Annually

PLUMAS COUNTY:

CUPA PLUMAS: CUPA Facility List

Plumas County CUPA Program facilities.

Date of Government Version: 03/31/2019 Date Data Arrived at EDR: 04/23/2019 Date Made Active in Reports: 06/26/2019

Number of Days to Update: 64

Source: Plumas County Environmental Health

Telephone: 530-283-6355 Last EDR Contact: 01/13/2022

Next Scheduled EDR Contact: 05/02/2022

Data Release Frequency: Varies

RIVERSIDE COUNTY:

LUST RIVERSIDE: Listing of Underground Tank Cleanup Sites

Riverside County Underground Storage Tank Cleanup Sites (LUST).

Date of Government Version: 09/29/2021 Date Data Arrived at EDR: 09/30/2021 Date Made Active in Reports: 12/14/2021

Number of Days to Update: 75

Source: Department of Environmental Health

Telephone: 951-358-5055 Last EDR Contact: 12/08/2021

Next Scheduled EDR Contact: 03/28/2022 Data Release Frequency: Quarterly

UST RIVERSIDE: Underground Storage Tank Tank List

Underground storage tank sites located in Riverside county.

Date of Government Version: 09/29/2021 Date Data Arrived at EDR: 09/30/2021 Date Made Active in Reports: 12/15/2021

Number of Days to Update: 76

Source: Department of Environmental Health

Telephone: 951-358-5055 Last EDR Contact: 12/08/2021

Next Scheduled EDR Contact: 03/28/2022 Data Release Frequency: Quarterly

SACRAMENTO COUNTY:

CS SACRAMENTO: Toxic Site Clean-Up List

List of sites where unauthorized releases of potentially hazardous materials have occurred.

Date of Government Version: 06/18/2021 Date Data Arrived at EDR: 09/28/2021 Date Made Active in Reports: 12/14/2021

Number of Days to Update: 77

Source: Sacramento County Environmental Management

Telephone: 916-875-8406 Last EDR Contact: 12/29/2021

Next Scheduled EDR Contact: 04/11/2022 Data Release Frequency: Quarterly

ML SACRAMENTO: Master Hazardous Materials Facility List

Any business that has hazardous materials on site - hazardous material storage sites, underground storage tanks,

waste generators.

Date of Government Version: 08/02/2021 Date Data Arrived at EDR: 08/04/2021 Date Made Active in Reports: 11/02/2021

Number of Days to Update: 90

Source: Sacramento County Environmental Management

Telephone: 916-875-8406 Last EDR Contact: 12/29/2021

Next Scheduled EDR Contact: 04/11/2022 Data Release Frequency: Quarterly

SAN BENITO COUNTY:

CUPA SAN BENITO: CUPA Facility List

Cupa facility list

Date of Government Version: 11/04/2021 Date Data Arrived at EDR: 11/05/2021 Date Made Active in Reports: 01/24/2022

Number of Days to Update: 80

Source: San Benito County Environmental Health

Telephone: N/A

Last EDR Contact: 01/28/2022

Next Scheduled EDR Contact: 05/16/2022

Data Release Frequency: Varies

SAN BERNARDINO COUNTY:

PERMITS SAN BERNARDINO: Hazardous Material Permits

This listing includes underground storage tanks, medical waste handlers/generators, hazardous materials handlers, hazardous waste generators, and waste oil generators/handlers.

Date of Government Version: 08/11/2021 Date Data Arrived at EDR: 08/12/2021 Date Made Active in Reports: 11/08/2021

Number of Days to Update: 88

Source: San Bernardino County Fire Department Hazardous Materials Division

Telephone: 909-387-3041 Last EDR Contact: 01/31/2022

Next Scheduled EDR Contact: 05/16/2022 Data Release Frequency: Quarterly

SAN DIEGO COUNTY:

HMMD SAN DIEGO: Hazardous Materials Management Division Database

The database includes: HE58 - This report contains the business name, site address, business phone number, establishment 'H' permit number, type of permit, and the business status. HE17 - In addition to providing the same information provided in the HE58 listing, HE17 provides inspection dates, violations received by the establishment, hazardous waste generated, the quantity, method of storage, treatment/disposal of waste and the hauler, and information on underground storage tanks. Unauthorized Release List - Includes a summary of environmental contamination cases in San Diego County (underground tank cases, non-tank cases, groundwater contamination, and soil contamination are included.)

Date of Government Version: 08/30/2021 Date Data Arrived at EDR: 08/31/2021 Date Made Active in Reports: 11/19/2021

Number of Days to Update: 80

Source: Hazardous Materials Management Division

Telephone: 619-338-2268 Last EDR Contact: 11/30/2021

Next Scheduled EDR Contact: 03/14/2022 Data Release Frequency: Quarterly

LF SAN DIEGO: Solid Waste Facilities
San Diego County Solid Waste Facilities.

Date of Government Version: 10/01/2020 Date Data Arrived at EDR: 11/23/2020 Date Made Active in Reports: 02/08/2021

Number of Days to Update: 77

Source: Department of Health Services

Telephone: 619-338-2209 Last EDR Contact: 01/13/2022

Next Scheduled EDR Contact: 05/02/2022 Data Release Frequency: Varies

SAN DIEGO CO LOP: Local Oversight Program Listing

A listing of all LOP release sites that are or were under the County of San Diego's jurisdiction. Included are closed or transferred cases, open cases, and cases that did not have a case type indicated. The cases without a case type are mostly complaints; however, some of them could be LOP cases.

Date of Government Version: 07/22/2021 Date Data Arrived at EDR: 10/19/2021 Date Made Active in Reports: 01/13/2022

Number of Days to Update: 86

Source: Department of Environmental Health

Telephone: 858-505-6874 Last EDR Contact: 01/13/2022

Next Scheduled EDR Contact: 05/02/2022 Data Release Frequency: Varies

SAN DIEGO CO SAM: Environmental Case Listing

The listing contains all underground tank release cases and projects pertaining to properties contaminated with hazardous substances that are actively under review by the Site Assessment and Mitigation Program.

Date of Government Version: 03/23/2010 Date Data Arrived at EDR: 06/15/2010 Date Made Active in Reports: 07/09/2010

Number of Days to Update: 24

Source: San Diego County Department of Environmental Health

Telephone: 619-338-2371 Last EDR Contact: 11/23/2021

Next Scheduled EDR Contact: 03/14/2022 Data Release Frequency: No Update Planned

SAN FRANCISCO COUNTY:

CUPA SAN FRANCISCO CO: CUPA Facility Listing

Cupa facilities

Date of Government Version: 08/05/2021 Date Data Arrived at EDR: 08/05/2021 Date Made Active in Reports: 10/29/2021

Number of Days to Update: 85

Source: San Francisco County Department of Environmental Health

Telephone: 415-252-3896 Last EDR Contact: 01/28/2022

Next Scheduled EDR Contact: 05/16/2022

Data Release Frequency: Varies

LUST SAN FRANCISCO: Local Oversite Facilities

A listing of leaking underground storage tank sites located in San Francisco county.

Date of Government Version: 09/19/2008 Date Data Arrived at EDR: 09/19/2008 Date Made Active in Reports: 09/29/2008

Number of Days to Update: 10

Source: Department Of Public Health San Francisco County

Telephone: 415-252-3920 Last EDR Contact: 01/28/2022

Next Scheduled EDR Contact: 05/16/2022 Data Release Frequency: No Update Planned

UST SAN FRANCISCO: Underground Storage Tank Information Underground storage tank sites located in San Francisco county.

Date of Government Version: 11/10/2021 Date Data Arrived at EDR: 11/11/2021 Date Made Active in Reports: 02/02/2022

Number of Days to Update: 83

Source: Department of Public Health Telephone: 415-252-3920 Last EDR Contact: 01/28/2022

Next Scheduled EDR Contact: 05/16/2022 Data Release Frequency: Quarterly

SAN JOAQUIN COUNTY:

UST SAN JOAQUIN: San Joaquin Co. UST

A listing of underground storage tank locations in San Joaquin county.

Date of Government Version: 06/22/2018 Date Data Arrived at EDR: 06/26/2018 Date Made Active in Reports: 07/11/2018

Number of Days to Update: 15

Source: Environmental Health Department

Telephone: N/A

Last EDR Contact: 09/09/2021

Next Scheduled EDR Contact: 12/27/2021 Data Release Frequency: Semi-Annually

SAN LUIS OBISPO COUNTY:

CUPA SAN LUIS OBISPO: CUPA Facility List Cupa Facility List.

> Date of Government Version: 08/10/2021 Date Data Arrived at EDR: 08/11/2021 Date Made Active in Reports: 11/08/2021

Number of Days to Update: 89

Source: San Luis Obispo County Public Health Department

Telephone: 805-781-5596 Last EDR Contact: 11/11/2021

Next Scheduled EDR Contact: 02/28/2022

Data Release Frequency: Varies

SAN MATEO COUNTY:

BI SAN MATEO: Business Inventory

List includes Hazardous Materials Business Plan, hazardous waste generators, and underground storage tanks.

Date of Government Version: 02/20/2020 Date Data Arrived at EDR: 02/20/2020 Date Made Active in Reports: 04/24/2020

Number of Days to Update: 64

Source: San Mateo County Environmental Health Services Division

Telephone: 650-363-1921 Last EDR Contact: 12/10/2021

Next Scheduled EDR Contact: 03/21/2022 Data Release Frequency: Annually

LUST SAN MATEO: Fuel Leak List

A listing of leaking underground storage tank sites located in San Mateo county.

Date of Government Version: 03/29/2019 Date Data Arrived at EDR: 03/29/2019 Date Made Active in Reports: 05/29/2019

Number of Days to Update: 61

Source: San Mateo County Environmental Health Services Division

Telephone: 650-363-1921 Last EDR Contact: 12/02/2021

Next Scheduled EDR Contact: 03/21/2022 Data Release Frequency: Semi-Annually

SANTA BARBARA COUNTY:

CUPA SANTA BARBARA: CUPA Facility Listing

CUPA Program Listing from the Environmental Health Services division.

Date of Government Version: 09/08/2011 Date Data Arrived at EDR: 09/09/2011 Date Made Active in Reports: 10/07/2011

Number of Days to Update: 28

Source: Santa Barbara County Public Health Department

Telephone: 805-686-8167 Last EDR Contact: 11/11/2021

Next Scheduled EDR Contact: 02/28/2022 Data Release Frequency: No Update Planned

SANTA CLARA COUNTY:

CUPA SANTA CLARA: Cupa Facility List

Cupa facility list

Date of Government Version: 08/04/2021 Date Data Arrived at EDR: 08/05/2021 Date Made Active in Reports: 10/29/2021

Number of Days to Update: 85

Source: Department of Environmental Health

Telephone: 408-918-1973 Last EDR Contact: 11/18/2021

Next Scheduled EDR Contact: 02/27/2022 Data Release Frequency: Varies

HIST LUST SANTA CLARA: HIST LUST - Fuel Leak Site Activity Report

A listing of open and closed leaking underground storage tanks. This listing is no longer updated by the county.

Leaking underground storage tanks are now handled by the Department of Environmental Health.

Date of Government Version: 03/29/2005 Date Data Arrived at EDR: 03/30/2005 Date Made Active in Reports: 04/21/2005

Number of Days to Update: 22

Source: Santa Clara Valley Water District

Telephone: 408-265-2600 Last EDR Contact: 03/23/2009

Next Scheduled EDR Contact: 06/22/2009 Data Release Frequency: No Update Planned

LUST SANTA CLARA: LOP Listing

A listing of leaking underground storage tanks located in Santa Clara county.

Date of Government Version: 03/03/2014 Date Data Arrived at EDR: 03/05/2014 Date Made Active in Reports: 03/18/2014

Number of Days to Update: 13

Source: Department of Environmental Health

Telephone: 408-918-3417 Last EDR Contact: 11/16/2021

Next Scheduled EDR Contact: 03/07/2022 Data Release Frequency: No Update Planned

SAN JOSE HAZMAT: Hazardous Material Facilities

Hazardous material facilities, including underground storage tank sites.

Date of Government Version: 11/03/2020 Date Data Arrived at EDR: 11/05/2020 Date Made Active in Reports: 01/26/2021

Number of Days to Update: 82

Source: City of San Jose Fire Department

Telephone: 408-535-7694 Last EDR Contact: 01/28/2022

Next Scheduled EDR Contact: 05/16/2022 Data Release Frequency: Annually

SANTA CRUZ COUNTY:

CUPA SANTA CRUZ: CUPA Facility List

CUPA facility listing.

Date of Government Version: 01/21/2017 Date Data Arrived at EDR: 02/22/2017 Date Made Active in Reports: 05/23/2017

Number of Days to Update: 90

Source: Santa Cruz County Environmental Health

Telephone: 831-464-2761 Last EDR Contact: 11/11/2021

Next Scheduled EDR Contact: 02/28/2022

Data Release Frequency: Varies

SHASTA COUNTY:

CUPA SHASTA: CUPA Facility List

Cupa Facility List.

Date of Government Version: 06/15/2017 Date Data Arrived at EDR: 06/19/2017 Date Made Active in Reports: 08/09/2017

Number of Days to Update: 51

Source: Shasta County Department of Resource Management

Telephone: 530-225-5789 Last EDR Contact: 11/11/2021

Next Scheduled EDR Contact: 02/28/2022 Data Release Frequency: Varies

SOLANO COUNTY:

LUST SOLANO: Leaking Underground Storage Tanks

A listing of leaking underground storage tank sites located in Solano county.

Date of Government Version: 06/04/2019 Date Data Arrived at EDR: 06/06/2019 Date Made Active in Reports: 08/13/2019

Number of Days to Update: 68

Source: Solano County Department of Environmental Management

Telephone: 707-784-6770 Last EDR Contact: 11/23/2021

Next Scheduled EDR Contact: 03/14/2022 Data Release Frequency: Quarterly

UST SOLANO: Underground Storage Tanks

Underground storage tank sites located in Solano county.

Date of Government Version: 09/15/2021 Date Data Arrived at EDR: 09/16/2021 Date Made Active in Reports: 12/09/2021

Number of Days to Update: 84

Source: Solano County Department of Environmental Management

Telephone: 707-784-6770 Last EDR Contact: 11/23/2021

Next Scheduled EDR Contact: 03/14/2022 Data Release Frequency: Quarterly

SONOMA COUNTY:

CUPA SONOMA: Cupa Facility List

Cupa Facility list

Date of Government Version: 07/02/2021 Date Data Arrived at EDR: 07/06/2021 Date Made Active in Reports: 07/14/2021

Number of Days to Update: 8

Source: County of Sonoma Fire & Emergency Services Department

Telephone: 707-565-1174 Last EDR Contact: 12/14/2021

Next Scheduled EDR Contact: 04/04/2022

Data Release Frequency: Varies

LUST SONOMA: Leaking Underground Storage Tank Sites

A listing of leaking underground storage tank sites located in Sonoma county.

Date of Government Version: 06/30/2021 Date Data Arrived at EDR: 06/30/2021 Date Made Active in Reports: 09/24/2021

Number of Days to Update: 86

Source: Department of Health Services

Telephone: 707-565-6565 Last EDR Contact: 12/14/2021

Next Scheduled EDR Contact: 04/04/2022 Data Release Frequency: Quarterly

STANISLAUS COUNTY:

CUPA STANISLAUS: CUPA Facility List

Cupa facility list

Date of Government Version: 11/09/2021 Date Data Arrived at EDR: 11/11/2021 Date Made Active in Reports: 02/02/2022

Number of Days to Update: 83

Source: Stanislaus County Department of Ennvironmental Protection

Telephone: 209-525-6751 Last EDR Contact: 01/10/2022

Next Scheduled EDR Contact: 04/25/2022 Data Release Frequency: Varies

SUTTER COUNTY:

UST SUTTER: Underground Storage Tanks

Underground storage tank sites located in Sutter county.

Date of Government Version: 08/23/2021 Date Data Arrived at EDR: 08/25/2021 Date Made Active in Reports: 11/17/2021

Number of Days to Update: 84

Source: Sutter County Environmental Health Services

Telephone: 530-822-7500 Last EDR Contact: 11/23/2021

Next Scheduled EDR Contact: 03/14/2022 Data Release Frequency: Semi-Annually

TEHAMA COUNTY:

CUPA TEHAMA: CUPA Facility List

Cupa facilities

Date of Government Version: 01/13/2021 Date Data Arrived at EDR: 01/14/2021 Date Made Active in Reports: 04/06/2021

Number of Days to Update: 82

Source: Tehama County Department of Environmental Health

Telephone: 530-527-8020 Last EDR Contact: 01/28/2022

Next Scheduled EDR Contact: 05/16/2022

Data Release Frequency: Varies

TRINITY COUNTY:

CUPA TRINITY: CUPA Facility List

Cupa facility list

Date of Government Version: 10/18/2021 Date Data Arrived at EDR: 10/20/2021 Date Made Active in Reports: 01/13/2022

Number of Days to Update: 85

Source: Department of Toxic Substances Control

Telephone: 760-352-0381 Last EDR Contact: 01/13/2022

Next Scheduled EDR Contact: 05/02/2022

Data Release Frequency: Varies

TULARE COUNTY:

CUPA TULARE: CUPA Facility List Cupa program facilities

> Date of Government Version: 04/26/2021 Date Data Arrived at EDR: 04/28/2021 Date Made Active in Reports: 07/13/2021

Number of Days to Update: 76

Source: Tulare County Environmental Health Services Division

Telephone: 559-624-7400 Last EDR Contact: 01/28/2022

Next Scheduled EDR Contact: 05/16/2022

Data Release Frequency: Varies

TUOLUMNE COUNTY:

CUPA TUOLUMNE: CUPA Facility List

Cupa facility list

Date of Government Version: 04/23/2018 Date Data Arrived at EDR: 04/25/2018 Date Made Active in Reports: 06/25/2018

Number of Days to Update: 61

Source: Divison of Environmental Health

Telephone: 209-533-5633 Last EDR Contact: 01/13/2022

Next Scheduled EDR Contact: 05/02/2022

Data Release Frequency: Varies

VENTURA COUNTY:

BWT VENTURA: Business Plan, Hazardous Waste Producers, and Operating Underground Tanks

The BWT list indicates by site address whether the Environmental Health Division has Business Plan (B), Waste

Producer (W), and/or Underground Tank (T) information.

Date of Government Version: 09/29/2021 Date Data Arrived at EDR: 10/26/2021 Date Made Active in Reports: 01/13/2022

Number of Days to Update: 79

Source: Ventura County Environmental Health Division

Telephone: 805-654-2813 Last EDR Contact: 01/18/2022

Next Scheduled EDR Contact: 05/02/2022 Data Release Frequency: Quarterly

LF VENTURA: Inventory of Illegal Abandoned and Inactive Sites

Ventura County Inventory of Closed, Illegal Abandoned, and Inactive Sites.

Date of Government Version: 12/01/2011 Date Data Arrived at EDR: 12/01/2011 Date Made Active in Reports: 01/19/2012

Number of Days to Update: 49

Source: Environmental Health Division

Telephone: 805-654-2813 Last EDR Contact: 12/20/2021

Next Scheduled EDR Contact: 04/11/2022 Data Release Frequency: No Update Planned

LUST VENTURA: Listing of Underground Tank Cleanup Sites

Ventura County Underground Storage Tank Cleanup Sites (LUST).

Date of Government Version: 05/29/2008 Date Data Arrived at EDR: 06/24/2008 Date Made Active in Reports: 07/31/2008

Number of Days to Update: 37

Source: Environmental Health Division

Telephone: 805-654-2813 Last EDR Contact: 11/05/2021

Next Scheduled EDR Contact: 02/21/2022 Data Release Frequency: No Update Planned

MED WASTE VENTURA: Medical Waste Program List

To protect public health and safety and the environment from potential exposure to disease causing agents, the Environmental Health Division Medical Waste Program regulates the generation, handling, storage, treatment and disposal of medical waste throughout the County.

Date of Government Version: 09/29/2021 Date Data Arrived at EDR: 10/21/2021 Date Made Active in Reports: 01/13/2022

Number of Days to Update: 84

Source: Ventura County Resource Management Agency

Telephone: 805-654-2813 Last EDR Contact: 01/18/2022

Next Scheduled EDR Contact: 05/02/2022 Data Release Frequency: Quarterly

UST VENTURA: Underground Tank Closed Sites List

Ventura County Operating Underground Storage Tank Sites (UST)/Underground Tank Closed Sites List.

Date of Government Version: 07/26/2021 Date Data Arrived at EDR: 09/08/2021 Date Made Active in Reports: 11/29/2021

Number of Days to Update: 82

Source: Environmental Health Division Telephone: 805-654-2813

Last EDR Contact: 12/07/2021

Next Scheduled EDR Contact: 03/21/2022 Data Release Frequency: Quarterly

YOLO COUNTY:

UST YOLO: Underground Storage Tank Comprehensive Facility Report

Underground storage tank sites located in Yolo county.

Date of Government Version: 09/23/2021 Date Data Arrived at EDR: 09/28/2021 Date Made Active in Reports: 12/15/2021

Number of Days to Update: 78

Source: Yolo County Department of Health

Telephone: 530-666-8646 Last EDR Contact: 12/20/2021

Next Scheduled EDR Contact: 04/11/2022 Data Release Frequency: Annually

YUBA COUNTY:

CUPA YUBA: CUPA Facility List

CUPA facility listing for Yuba County.

Date of Government Version: 10/26/2021 Date Data Arrived at EDR: 10/27/2021 Date Made Active in Reports: 01/20/2022

Number of Days to Update: 85

Source: Yuba County Environmental Health Department

Telephone: 530-749-7523 Last EDR Contact: 01/24/2022

Next Scheduled EDR Contact: 05/09/2022

Data Release Frequency: Varies

OTHER DATABASE(S)

Depending on the geographic area covered by this report, the data provided in these specialty databases may or may not be complete. For example, the existence of wetlands information data in a specific report does not mean that all wetlands in the area covered by the report are included. Moreover, the absence of any reported wetlands information does not necessarily mean that wetlands do not exist in the area covered by the report.

CT MANIFEST: Hazardous Waste Manifest Data

Facility and manifest data. Manifest is a document that lists and tracks hazardous waste from the generator through transporters to a tsd facility.

Date of Government Version: 11/11/2021 Date Data Arrived at EDR: 11/12/2021 Date Made Active in Reports: 02/01/2022

Number of Days to Update: 81

Source: Department of Energy & Environmental Protection

Telephone: 860-424-3375 Last EDR Contact: 11/12/2021

Next Scheduled EDR Contact: 02/21/2022 Data Release Frequency: No Update Planned

NJ MANIFEST: Manifest Information
Hazardous waste manifest information.

Date of Government Version: 12/31/2018
Date Data Arrived at EDR: 04/10/2019

Date Made Active in Reports: 05/16/2019

Number of Days to Update: 36

Source: Department of Environmental Protection

Telephone: N/A

Last EDR Contact: 01/07/2022

Next Scheduled EDR Contact: 04/18/2022 Data Release Frequency: Annually

NY MANIFEST: Facility and Manifest Data

Manifest is a document that lists and tracks hazardous waste from the generator through transporters to a TSD facility.

Date of Government Version: 01/01/2019 Date Data Arrived at EDR: 10/29/2021 Date Made Active in Reports: 01/19/2022

Number of Days to Update: 82

Source: Department of Environmental Conservation

Telephone: 518-402-8651 Last EDR Contact: 01/28/2022

Next Scheduled EDR Contact: 05/09/2022 Data Release Frequency: Quarterly

PA MANIFEST: Manifest Information

Hazardous waste manifest information.

Date of Government Version: 06/30/2018 Date Data Arrived at EDR: 07/19/2019 Date Made Active in Reports: 09/10/2019

Number of Days to Update: 53

Source: Department of Environmental Protection

Telephone: 717-783-8990 Last EDR Contact: 01/10/2022

Next Scheduled EDR Contact: 04/25/2022 Data Release Frequency: Annually

RI MANIFEST: Manifest information

Hazardous waste manifest information

Date of Government Version: 12/31/2019 Date Data Arrived at EDR: 02/11/2021 Date Made Active in Reports: 02/24/2021

Number of Days to Update: 13

Source: Department of Environmental Management

Telephone: 401-222-2797 Last EDR Contact: 11/29/2021

Next Scheduled EDR Contact: 02/28/2022 Data Release Frequency: Annually

WI MANIFEST: Manifest Information

Hazardous waste manifest information.

Date of Government Version: 05/31/2018 Date Data Arrived at EDR: 06/19/2019 Date Made Active in Reports: 09/03/2019

Number of Days to Update: 76

Source: Department of Natural Resources

Telephone: N/A

Last EDR Contact: 12/06/2021

Next Scheduled EDR Contact: 03/21/2022 Data Release Frequency: Annually

Oil/Gas Pipelines

Source: Endeavor Business Media

Petroleum Bundle (Crude Oil, Refined Products, Petrochemicals, Gas Liquids (LPG/NGL), and Specialty Gases (Miscellaneous)) N = Natural Gas Bundle (Natural Gas, Gas Liquids (LPG/NGL), and Specialty Gases (Miscellaneous)). This map includes information copyrighted by Endeavor Business Media. This information is provided on a best effort basis and Endeavor Business Media does not guarantee its accuracy nor warrant its fitness for any particular purpose. Such information has been reprinted with the permission of Endeavor Business Media.

Electric Power Transmission Line Data

Source: Endeavor Business Media

This map includes information copyrighted by Endeavor Business Media. This information is provided on a best effort basis and Endeavor Business Media does not guarantee its accuracy nor warrant its fitness for any particular purpose. Such information has been reprinted with the permission of Endeavor Business Media.

Sensitive Receptors: There are individuals deemed sensitive receptors due to their fragile immune systems and special sensitivity to environmental discharges. These sensitive receptors typically include the elderly, the sick, and children. While the location of all sensitive receptors cannot be determined, EDR indicates those buildings and facilities - schools, daycares, hospitals, medical centers, and nursing homes - where individuals who are sensitive receptors are likely to be located.

AHA Hospitals:

Source: American Hospital Association, Inc.

Telephone: 312-280-5991

The database includes a listing of hospitals based on the American Hospital Association's annual survey of hospitals.

Medical Centers: Provider of Services Listing

Source: Centers for Medicare & Medicaid Services

Telephone: 410-786-3000

A listing of hospitals with Medicare provider number, produced by Centers of Medicare & Medicaid Services,

a federal agency within the U.S. Department of Health and Human Services.

Nursing Homes

Source: National Institutes of Health

Telephone: 301-594-6248

Information on Medicare and Medicaid certified nursing homes in the United States.

Public Schools

Source: National Center for Education Statistics

Telephone: 202-502-7300

The National Center for Education Statistics' primary database on elementary

and secondary public education in the United States. It is a comprehensive, annual, national statistical database of all public elementary and secondary schools and school districts, which contains data that are comparable across all states.

Private Schools

Source: National Center for Education Statistics

Telephone: 202-502-7300

The National Center for Education Statistics' primary database on private school locations in the United States.

Daycare Centers: Licensed Facilities Source: Department of Social Services

Telephone: 916-657-4041

Flood Zone Data: This data was obtained from the Federal Emergency Management Agency (FEMA). It depicts 100-year and 500-year flood zones as defined by FEMA. It includes the National Flood Hazard Layer (NFHL) which incorporates Flood Insurance Rate Map (FIRM) data and Q3 data from FEMA in areas not covered by NFHL.

Source: FEMA

Telephone: 877-336-2627

Date of Government Version: 2003, 2015

NWI: National Wetlands Inventory. This data, available in select counties across the country, was obtained by EDR in 2002, 2005 and 2010 from the U.S. Fish and Wildlife Service.

State Wetlands Data: Wetland Inventory
Source: Department of Fish and Wildlife

Telephone: 916-445-0411

Current USGS 7.5 Minute Topographic Map Source: U.S. Geological Survey

STREET AND ADDRESS INFORMATION

© 2015 TomTom North America, Inc. All rights reserved. This material is proprietary and the subject of copyright protection and other intellectual property rights owned by or licensed to Tele Atlas North America, Inc. The use of this material is subject to the terms of a license agreement. You will be held liable for any unauthorized copying or disclosure of this material.

GEOCHECK®-PHYSICAL SETTING SOURCE ADDENDUM

TARGET PROPERTY ADDRESS

PIRAEUS POINT PIRAEUS STREET/PLATO PLACE ENCINITAS, CA 92024

TARGET PROPERTY COORDINATES

Latitude (North): 33.079225 - 33⁴ 45.21" Longitude (West): 117.295148 - 117¹ 17' 42.53"

Universal Tranverse Mercator: Zone 11 UTM X (Meters): 472452.5 UTM Y (Meters): 3659917.2

Elevation: 158 ft. above sea level

USGS TOPOGRAPHIC MAP

Target Property Map: 12015887 ENCINITAS, CA

Version Date: 2018

EDR's GeoCheck Physical Setting Source Addendum is provided to assist the environmental professional in forming an opinion about the impact of potential contaminant migration.

Assessment of the impact of contaminant migration generally has two principle investigative components:

- 1. Groundwater flow direction, and
- 2. Groundwater flow velocity.

Groundwater flow direction may be impacted by surface topography, hydrology, hydrogeology, characteristics of the soil, and nearby wells. Groundwater flow velocity is generally impacted by the nature of the geologic strata.

GROUNDWATER FLOW DIRECTION INFORMATION

Groundwater flow direction for a particular site is best determined by a qualified environmental professional using site-specific well data. If such data is not reasonably ascertainable, it may be necessary to rely on other sources of information, such as surface topographic information, hydrologic information, hydrogeologic data collected on nearby properties, and regional groundwater flow information (from deep aquifers).

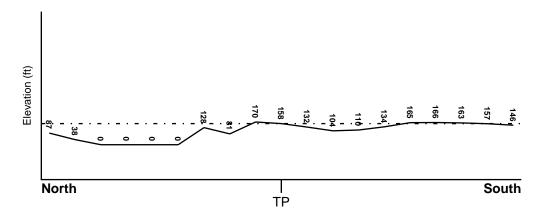
TOPOGRAPHIC INFORMATION

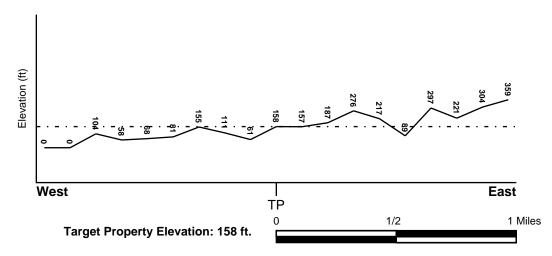
Surface topography may be indicative of the direction of surficial groundwater flow. This information can be used to assist the environmental professional in forming an opinion about the impact of nearby contaminated properties or, should contamination exist on the target property, what downgradient sites might be impacted.

TARGET PROPERTY TOPOGRAPHY

General Topographic Gradient: General WSW

SURROUNDING TOPOGRAPHY: ELEVATION PROFILES





Source: Topography has been determined from the USGS 7.5' Digital Elevation Model and should be evaluated on a relative (not an absolute) basis. Relative elevation information between sites of close proximity should be field verified.

HYDROLOGIC INFORMATION

Surface water can act as a hydrologic barrier to groundwater flow. Such hydrologic information can be used to assist the environmental professional in forming an opinion about the impact of nearby contaminated properties or, should contamination exist on the target property, what downgradient sites might be impacted.

Refer to the Physical Setting Source Map following this summary for hydrologic information (major waterways and bodies of water).

FEMA FLOOD ZONE

Flood Plain Panel at Target Property FEMA Source Type

06073C1035G FEMA FIRM Flood data

Additional Panels in search area: FEMA Source Type

Not Reported

NATIONAL WETLAND INVENTORY

NWI Quad at Target Property Data Coverage

ENCINITAS YES - refer to the Overview Map and Detail Map

HYDROGEOLOGIC INFORMATION

Hydrogeologic information obtained by installation of wells on a specific site can often be an indicator of groundwater flow direction in the immediate area. Such hydrogeologic information can be used to assist the environmental professional in forming an opinion about the impact of nearby contaminated properties or, should contamination exist on the target property, what downgradient sites might be impacted.

Site-Specific Hydrogeological Data*:

Search Radius: 1.25 miles Status: Not found

AQUIFLOW®

Search Radius: 1.000 Mile.

EDR has developed the AQUIFLOW Information System to provide data on the general direction of groundwater flow at specific points. EDR has reviewed reports submitted by environmental professionals to regulatory authorities at select sites and has extracted the date of the report, groundwater flow direction as determined hydrogeologically, and the depth to water table.

LOCATION GENERAL DIRECTION

MAP ID FROM TP GROUNDWATER FLOW

Not Reported

GROUNDWATER FLOW VELOCITY INFORMATION

Groundwater flow velocity information for a particular site is best determined by a qualified environmental professional using site specific geologic and soil strata data. If such data are not reasonably ascertainable, it may be necessary to rely on other sources of information, including geologic age identification, rock stratigraphic unit and soil characteristics data collected on nearby properties and regional soil information. In general, contaminant plumes move more quickly through sandy-gravelly types of soils than silty-clayey types of soils.

GEOLOGIC INFORMATION IN GENERAL AREA OF TARGET PROPERTY

Geologic information can be used by the environmental professional in forming an opinion about the relative speed at which contaminant migration may be occurring.

ROCK STRATIGRAPHIC UNIT

GEOLOGIC AGE IDENTIFICATION

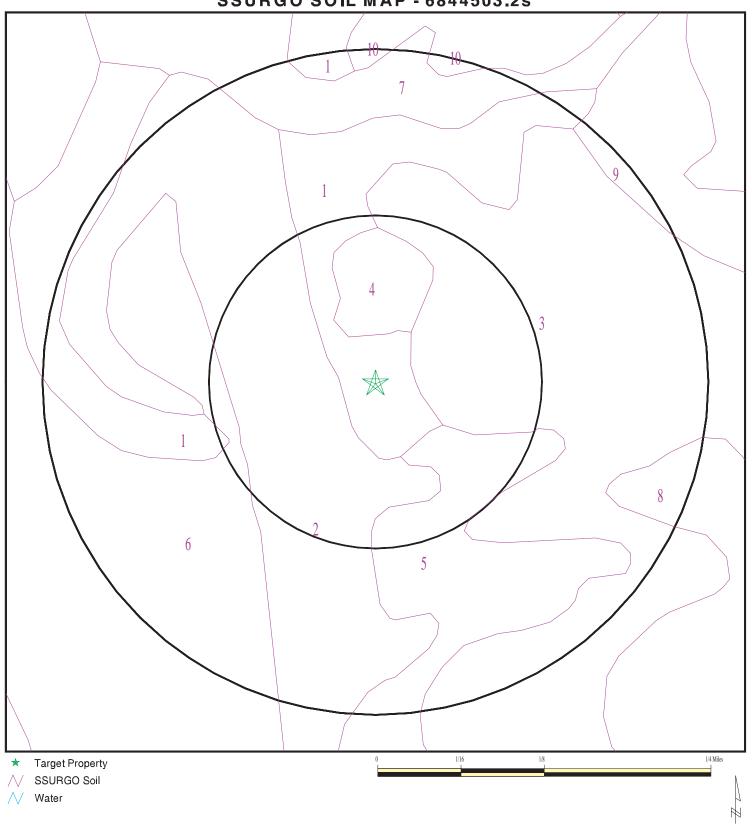
Era: Cenozoic Category: Stratifed Sequence

System: Tertiary Series: Eocene

Code: Te (decoded above as Era, System & Series)

Geologic Age and Rock Stratigraphic Unit Source: P.G. Schruben, R.E. Arndt and W.J. Bawiec, Geology of the Conterminous U.S. at 1:2,500,000 Scale - a digital representation of the 1974 P.B. King and H.M. Beikman Map, USGS Digital Data Series DDS - 11 (1994).

SSURGO SOIL MAP - 6844503.2s



SITE NAME: Piraeus Point ADDRESS: Piraeus Street

Piraeus Street/Plato Place Encinitas CA 92024 33.079225 / 117.295148 LAT/LONG:

CLIENT: Geocon Env. Consultants, Inc. CONTACT: Cole Mikesell

INQUIRY#: 6844503.2s

DATE: February 03, 2022 8:37 am

DOMINANT SOIL COMPOSITION IN GENERAL AREA OF TARGET PROPERTY

The U.S. Department of Agriculture's (USDA) Soil Conservation Service (SCS) leads the National Cooperative Soil Survey (NCSS) and is responsible for collecting, storing, maintaining and distributing soil survey information for privately owned lands in the United States. A soil map in a soil survey is a representation of soil patterns in a landscape. The following information is based on Soil Conservation Service SSURGO data.

Soil Map ID: 1

Soil Component Name: GAVIOTA

Soil Surface Texture: fine sandy loam

Hydrologic Group: Class D - Very slow infiltration rates. Soils are clayey, have a high

water table, or are shallow to an impervious layer.

Soil Drainage Class: Well drained

Hydric Status: Not hydric

Corrosion Potential - Uncoated Steel: Moderate

Depth to Bedrock Min: > 41 inches

Depth to Watertable Min: > 0 inches

Soil Layer Information							
Layer	Boundary			Classification		Saturated hydraulic	
	Upper	Lower	Soil Texture Class	AASHTO Group	Unified Soil	conductivity micro m/sec	
1	0 inches	16 inches	fine sandy loam	Silt-Clay Materials (more than 35 pct. passing No. 200), Silty Soils.	Not reported	Max: Min:	Max: Min:
2	16 inches	20 inches	unweathered bedrock	Silt-Clay Materials (more than 35 pct. passing No. 200), Silty Soils.	Not reported	Max: Min:	Max: Min:

Soil Map ID: 2

Soil Component Name: MARINA

Soil Surface Texture: loamy coarse sand

Hydrologic Group: Class B - Moderate infiltration rates. Deep and moderately deep,

moderately well and well drained soils with moderately coarse

textures.

Soil Drainage Class: Somewhat excessively drained

Hydric Status: Not hydric

Corrosion Potential - Uncoated Steel: Moderate

Depth to Bedrock Min: > 0 inches

Depth to Watertable Min: > 0 inches

	Воц	ındary		Classification		Saturated hydraulic	
Layer	Upper	Lower	Soil Texture Class	AASHTO Group	Unified Soil	conductivity micro m/sec	
1	0 inches	9 inches	loamy coarse sand	Granular materials (35 pct. or less passing No. 200), Silty, or Clayey Gravel and Sand.	COARSE-GRAINED SOILS, Sands, Clean Sands, Poorly graded sand. COARSE-GRAINED SOILS, Sands, Sands with fines, Silty Sand.	Max: 141 Min: 42	Max: 8.4 Min: 7.4
2	9 inches	57 inches	loamy sand	Granular materials (35 pct. or less passing No. 200), Silty, or Clayey Gravel and Sand.	COARSE-GRAINED SOILS, Sands, Clean Sands, Poorly graded sand. COARSE-GRAINED SOILS, Sands, Sands with fines, Silty Sand.	Max: 141 Min: 42	Max: 8.4 Min: 7.4
3	57 inches	59 inches	sand	Granular materials (35 pct. or less passing No. 200), Silty, or Clayey Gravel and Sand.	COARSE-GRAINED SOILS, Sands, Clean Sands, Poorly graded sand. COARSE-GRAINED SOILS, Sands, Sands with fines, Silty Sand.	Max: 141 Min: 42	Max: 8.4 Min: 7.4

Soil Map ID: 3

Soil Component Name: CIENEBA

Soil Surface Texture: coarse sandy loam

Hydrologic Group: Class C - Slow infiltration rates. Soils with layers impeding downward

movement of water, or soils with moderately fine or fine textures.

Soil Drainage Class: Somewhat excessively drained

Hydric Status: Not hydric

Corrosion Potential - Uncoated Steel: Moderate

Depth to Bedrock Min: > 0 inches

Depth to Watertable Min: > 0 inches

			Soil Layer	Information			
	Boundary			Classification		Saturated hydraulic	
Layer	Upper	Lower	Soil Texture Class	AASHTO Group	Unified Soil	conductivity micro m/sec	
1	0 inches	9 inches	coarse sandy loam	Granular materials (35 pct. or less passing No. 200), Silty, or Clayey Gravel and Sand.	Not reported	Max: Min:	Max: Min:
2	9 inches	14 inches	weathered bedrock	Granular materials (35 pct. or less passing No. 200), Silty, or Clayey Gravel and Sand.	Not reported	Max: Min:	Max: Min:

Soil Map ID: 4

Soil Component Name: ROUGH BROKEN LAND

Soil Surface Texture: unweathered bedrock

Hydrologic Group: Class D - Very slow infiltration rates. Soils are clayey, have a high

water table, or are shallow to an impervious layer.

Soil Drainage Class: Hydric Status: Not hydric

Corrosion Potential - Uncoated Steel: Not Reported

Depth to Bedrock Min: > 0 inches

Depth to Watertable Min: > 0 inches

			Soil Layer	Information			
	Bou	ndary		Classification Saturated hydraulic			
Layer	Upper	Lower	Soil Texture Class	AASHTO Group	Unified Soil		Soil Reaction (pH)
1	0 inches	1 inches	unweathered bedrock	Not reported	Not reported	Max: Min:	Max: Min:

Soil Map ID: 5

Soil Component Name: GAVIOTA

Soil Surface Texture: fine sandy loam

Hydrologic Group: Class D - Very slow infiltration rates. Soils are clayey, have a high

water table, or are shallow to an impervious layer.

Soil Drainage Class: Well drained

Hydric Status: Not hydric

Corrosion Potential - Uncoated Steel: Moderate

Depth to Bedrock Min: > 41 inches

Depth to Watertable Min: > 0 inches

			Soil Layer	Information			
	Воц	ındary		Classification		Saturated hydraulic	
Layer	Upper	Lower	Soil Texture Class	AASHTO Group	Unified Soil	conductivity micro m/sec	
1	0 inches	16 inches	fine sandy loam	Silt-Clay Materials (more than 35 pct. passing No. 200), Silty Soils.	Not reported	Max: Min:	Max: Min:
2	16 inches	20 inches	unweathered bedrock	Silt-Clay Materials (more than 35 pct. passing No. 200), Silty Soils.	Not reported	Max: Min:	Max: Min:

Soil Map ID: 6

Soil Component Name: MARINA

Soil Surface Texture: loamy coarse sand

Hydrologic Group: Class B - Moderate infiltration rates. Deep and moderately deep,

moderately well and well drained soils with moderately coarse

textures.

Soil Drainage Class: Somewhat excessively drained

Hydric Status: Not hydric

Corrosion Potential - Uncoated Steel: Moderate

Depth to Bedrock Min: > 0 inches

Depth to Watertable Min: > 0 inches

			Soil Layer	r Information			
	Воц	ındary		Classification		Saturated hydraulic	
Layer	Upper	Lower	Soil Texture Class	AASHTO Group	Unified Soil	conductivity micro m/sec	Soil Reaction (pH)
1	0 inches	9 inches	loamy coarse sand	Granular materials (35 pct. or less passing No. 200), Silty, or Clayey Gravel and Sand.	COARSE-GRAINED SOILS, Sands, Sands with fines, Silty Sand.	Max: 141 Min: 42	Max: 8.4 Min: 7.4
2	9 inches	57 inches	loamy sand	Granular materials (35 pct. or less passing No. 200), Silty, or Clayey Gravel and Sand.	COARSE-GRAINED SOILS, Sands, Sands with fines, Silty Sand.	Max: 141 Min: 42	Max: 8.4 Min: 7.4
3	57 inches	59 inches	sand	Granular materials (35 pct. or less passing No. 200), Silty, or Clayey Gravel and Sand.	COARSE-GRAINED SOILS, Sands, Sands with fines, Silty Sand.	Max: 141 Min: 42	Max: 8.4 Min: 7.4

Soil Map ID: 7

Soil Component Name: CORRALITOS

Soil Surface Texture: loamy sand

Hydrologic Group: Class A - High infiltration rates. Soils are deep, well drained to

> 0 inches

excessively drained sands and gravels.

Soil Drainage Class: Somewhat excessively drained

Hydric Status: Not hydric

Depth to Watertable Min:

Corrosion Potential - Uncoated Steel: Moderate

Depth to Bedrock Min: > 0 inches

Soil Layer Information Saturated **Boundary** Classification hydraulic conductivity **Unified Soil** Layer Upper Lower Soil Texture Class **AASHTO Group Soil Reaction** micro m/sec (pH) 0 inches 9 inches loamy sand Granular COARSE-GRAINED Max: 141 Max: 7.3 materials (35 SOILS, Sands, Min: 42 Min: 6.6 pct. or less Clean Sands, passing No. Poorly graded 200), Silty, or sand. Clayey Gravel COARSE-GRAINED and Sand. SOILS, Sands, Sands with fines, Silty Sand. 2 COARSE-GRAINED Max: 141 Max: 7.3 9 inches 42 inches loamy fine sand Granular materials (35 SOILS, Sands, Min: 42 Min: 6.6 pct. or less Clean Sands, passing No. Poorly graded 200), Silty, or sand. COARSE-GRAINED Clayey Gravel and Sand. SOILS, Sands, Sands with fines, Silty Sand. 3 42 inches 72 inches sand Granular COARSE-GRAINED Max: 141 Max: 7.3 SOILS, Sands, materials (35 Min: 42 Min: 6.6 pct. or less Clean Sands, passing No. Poorly graded 200), Silty, or sand. COARSE-GRAINED Clayey Gravel and Sand. SOILS, Sands, Sands with fines, Silty Sand.

Soil Map ID: 8

Soil Component Name: CHESTERTON

Soil Surface Texture: fine sandy loam

Hydrologic Group: Class D - Very slow infiltration rates. Soils are clayey, have a high

water table, or are shallow to an impervious layer.

Soil Drainage Class: Moderately well drained

Hydric Status: Not hydric

Corrosion Potential - Uncoated Steel: High

Depth to Bedrock Min: > 0 inches

Depth to Watertable Min: > 0 inches

			Soil Layer	r Information			
	Bou	ındary		Classi	fication	Saturated hydraulic	
Layer	Upper	Lower	Soil Texture Class	AASHTO Group	Unified Soil	conductivity micro m/sec	
1	0 inches	18 inches	fine sandy loam	Silt-Clay Materials (more than 35 pct. passing No. 200), Silty Soils.	Not reported	Max: 0 Min: 0	Max: Min:
2	18 inches	33 inches	sandy clay	Silt-Clay Materials (more than 35 pct. passing No. 200), Silty Soils.	Not reported	Max: 0 Min: 0	Max: Min:
3	33 inches	59 inches	indurated	Silt-Clay Materials (more than 35 pct. passing No. 200), Silty Soils.	Not reported	Max: 0 Min: 0	Max: Min:

Soil Map ID: 9

Soil Component Name: HUERHUERO

Soil Surface Texture: loam

Hydrologic Group: Class D - Very slow infiltration rates. Soils are clayey, have a high

water table, or are shallow to an impervious layer.

Soil Drainage Class: Moderately well drained

Hydric Status: Not hydric

Corrosion Potential - Uncoated Steel: High

Depth to Bedrock Min: > 0 inches

Depth to Watertable Min: > 0 inches

	Вои	ındary		Classification		Saturated hydraulic	
Layer	Upper	Lower	Soil Texture Class	AASHTO Group	Unified Soil	conductivity micro m/sec	Soil Reaction (pH)
1	0 inches	9 inches	loam	Silt-Clay Materials (more than 35 pct. passing No. 200), Silty Soils.	COARSE-GRAINED SOILS, Sands, Sands with fines, Clayey sand. COARSE-GRAINED SOILS, Sands, Sands with fines, Silty Sand.	Max: 4 Min: 1.4	Max: 8.4 Min: 7.4
2	9 inches	50 inches	clay loam	Silt-Clay Materials (more than 35 pct. passing No. 200), Silty Soils.	COARSE-GRAINED SOILS, Sands, Sands with fines, Clayey sand. COARSE-GRAINED SOILS, Sands, Sands with fines, Silty Sand.	Max: 4 Min: 1.4	Max: 8.4 Min: 7.4
3	50 inches	59 inches	stratified sand to sandy loam	Silt-Clay Materials (more than 35 pct. passing No. 200), Silty Soils.	COARSE-GRAINED SOILS, Sands, Sands with fines, Clayey sand. COARSE-GRAINED SOILS, Sands, Sands with fines, Silty Sand.	Max: 4 Min: 1.4	Max: 8.4 Min: 7.4

Soil Map ID: 10

Soil Component Name: LOAMY ALLUVIAL LAND

Soil Surface Texture: variable

Hydrologic Group: Class D - Very slow infiltration rates. Soils are clayey, have a high

water table, or are shallow to an impervious layer.

Soil Drainage Class: Moderately well drained

Hydric Status: Partially hydric

Corrosion Potential - Uncoated Steel: Not Reported

Depth to Bedrock Min: > 0 inches

Depth to Watertable Min: > 0 inches

			Soil Layer	Information			
	Bou	ndary		Classif	ication	Saturated hydraulic	
Layer	Upper	Lower	Soil Texture Class	AASHTO Group	Unified Soil		Soil Reaction (pH)
1	0 inches	59 inches	variable	Not reported	Not reported	Max: Min:	Max: Min:

LOCAL / REGIONAL WATER AGENCY RECORDS

EDR Local/Regional Water Agency records provide water well information to assist the environmental professional in assessing sources that may impact ground water flow direction, and in forming an opinion about the impact of contaminant migration on nearby drinking water wells.

WELL SEARCH DISTANCE INFORMATION

DATABASE SEARCH DISTANCE (miles)

Federal USGS 1.000

Federal FRDS PWS Nearest PWS within 1 mile

State Database 1.000

FEDERAL USGS WELL INFORMATION

MAP ID WELL ID LOCATION FROM TP

No Wells Found

FEDERAL FRDS PUBLIC WATER SUPPLY SYSTEM INFORMATION

LOCATION MAP ID WELL ID FROM TP

No PWS System Found

Note: PWS System location is not always the same as well location.

STATE DATABASE WELL INFORMATION

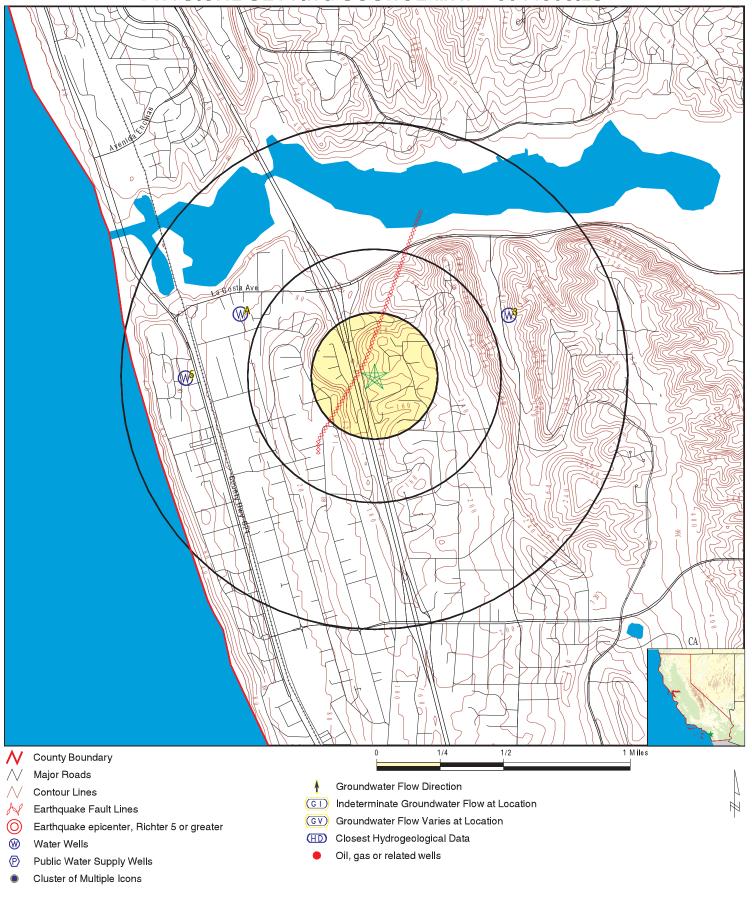
MAP ID WELL ID LOCATION FROM TP

GEOCHECK[®] - PHYSICAL SETTING SOURCE SUMMARY

STATE DATABASE WELL INFORMATION

MAP ID	WELL ID	LOCATION FROM TP
A1	CAEDF0000013266	1/2 - 1 Mile WNW
A2	CAEDF0000121349	1/2 - 1 Mile WNW
3	CADWR0000024818	1/2 - 1 Mile ENE
A4	CAEDF0000112429	1/2 - 1 Mile WNW
5	CADWR0000011881	1/2 - 1 Mile West

PHYSICAL SETTING SOURCE MAP - 6844503.2s



SITE NAME: Piraeus Point

Piraeus Street/Plato Place ADDRESS:

Encinitas CA 92024 LAT/LONG: 33.079225 / 117.295148 Geocon Env. Consultants, Inc.

CLIENT: Geocon Env. C CONTACT: Cole Mikesell

INQUIRY #: 6844503.2s February 03, 2022 8:37 am DATE:

Copyright © 2022 EDR, Inc. © 2015 TomTom Rel. 2015.

GEOCHECK®- PHYSICAL SETTING SOURCE MAP FINDINGS

Map ID Direction Distance

Elevation Database EDR ID Number

A1 WNW 1/2 - 1 Mile

CA WELLS CAEDF0000013266

Lower

Well ID: T06019729886-MW-1 Well Type: MONITORING

Source: EDF Other Name: MW-1

GAMA PFAS Testing: Not Reported

Groundwater Quality Data: https://gamagroundwater.waterboards.ca.gov/gama/gamamap/public/GamaDataDisplay.asp?dataset=EDF&samp_

date=&global_id=T06019729886&assigned_name=MW-1&store_num=

GeoTracker Data: https://geotracker.waterboards.ca.gov/profile_report.asp?cmd=MWEDFResults&global_id=T06019729886&ass

igned_name=MW-1

A2
WNW CA WELLS CAEDF0000121349

1/2 - 1 Mile Lower

Well ID: T06019729886-MW-3 Well Type: MONITORING

Source: EDF Other Name: MW-3

GAMA PFAS Testing: Not Reported

Groundwater Quality Data: https://gamagroundwater.waterboards.ca.gov/gama/gamamap/public/GamaDataDisplay.asp?dataset=EDF&samp_

date=&global_id=T06019729886&assigned_name=MW-3&store_num=

GeoTracker Data: https://geotracker.waterboards.ca.gov/profile_report.asp?cmd=MWEDFResults&global_id=T06019729886&ass

igned_name=MW-3

3 ENE CA WELLS CADWR0000024818

1/2 - 1 Mile Lower

Well ID: 12S04W34K001S Well Type: UNK

Source: Department of Water Resources

Other Name: 12S04W34K001S GAMA PFAS Testing: Not Reported

Groundwater Quality Data: https://gamagroundwater.waterboards.ca.gov/gama/gamamap/public/GamaDataDisplay.asp?dataset=DWR&samp_

date=&global_id=&assigned_name=12S04W34K001S&store_num=

GeoTracker Data: Not Reported

A4
WNW CA WELLS CAEDF0000112429

1/2 - 1 Mile Lower

 Well ID:
 T06019729886-MW-2
 Well Type:
 MONITORING

 Source:
 EDF
 Other Name:
 MW-2

GAMA PFAS Testing: Not Reported

Groundwater Quality Data: https://gamagroundwater.waterboards.ca.gov/gama/gamamap/public/GamaDataDisplay.asp?dataset=EDF&samp_

date=&global_id=T06019729886&assigned_name=MW-2&store_num=

GeoTracker Data: https://geotracker.waterboards.ca.gov/profile_report.asp?cmd=MWEDFResults&global_id=T06019729886&ass

igned_name=MW-2

GEOCHECK®-PHYSICAL SETTING SOURCE MAP FINDINGS

Map ID Direction Distance Elevation

Database EDR ID Number

5 West 1/2 - 1 Mile

CA WELLS CADWR0000011881

Lower

Well ID: 12S04W33P001S Well Type: UNK

Department of Water Resources Source:

Other Name: 12S04W33P001S GAMA PFAS Testing: Not Reported

https://gamagroundwater.waterboards.ca.gov/gama/gamamap/public/GamaDataDisplay.asp?dataset=DWR&samp_date=&global_id=&assigned_name=12S04W33P001S&store_num= Groundwater Quality Data:

GeoTracker Data: Not Reported

GEOCHECK® - PHYSICAL SETTING SOURCE MAP FINDINGS RADON

AREA RADON INFORMATION

State Database: CA Radon

Radon Test Results

Zipcode	Num Tests	> 4 pCi/L
		
92024	42	5

Federal EPA Radon Zone for SAN DIEGO County: 3

Note: Zone 1 indoor average level > 4 pCi/L.

: Zone 2 indoor average level >= 2 pCi/L and <= 4 pCi/L.

: Zone 3 indoor average level < 2 pCi/L.

Federal Area Radon Information for Zip Code: 92024

Number of sites tested: 1

Area Average Activity % <4 pCi/L % 4-20 pCi/L % >20 pCi/L 0.700 pCi/L Living Area - 1st Floor 100% 0% 0% Living Area - 2nd Floor Not Reported Not Reported Not Reported Not Reported Not Reported Basement Not Reported Not Reported Not Reported

PHYSICAL SETTING SOURCE RECORDS SEARCHED

TOPOGRAPHIC INFORMATION

USGS 7.5' Digital Elevation Model (DEM)

Source: United States Geologic Survey

EDR acquired the USGS 7.5' Digital Elevation Model in 2002 and updated it in 2006. The 7.5 minute DEM corresponds to the USGS 1:24,000- and 1:25,000-scale topographic quadrangle maps. The DEM provides elevation data with consistent elevation units and projection.

Current USGS 7.5 Minute Topographic Map Source: U.S. Geological Survey

HYDROLOGIC INFORMATION

Flood Zone Data: This data was obtained from the Federal Emergency Management Agency (FEMA). It depicts 100-year and 500-year flood zones as defined by FEMA. It includes the National Flood Hazard Layer (NFHL) which incorporates Flood Insurance Rate Map (FIRM) data and Q3 data from FEMA in areas not covered by NFHL.

Source: FEMA

Telephone: 877-336-2627

Date of Government Version: 2003, 2015

NWI: National Wetlands Inventory. This data, available in select counties across the country, was obtained by EDR in 2002, 2005 and 2010 from the U.S. Fish and Wildlife Service.

State Wetlands Data: Wetland Inventory Source: Department of Fish and Wildlife

Telephone: 916-445-0411

HYDROGEOLOGIC INFORMATION

AQUIFLOW^R Information System

Source: EDR proprietary database of groundwater flow information

EDR has developed the AQUIFLOW Information System (AIS) to provide data on the general direction of groundwater flow at specific points. EDR has reviewed reports submitted to regulatory authorities at select sites and has extracted the date of the report, hydrogeologically determined groundwater flow direction and depth to water table information.

GEOLOGIC INFORMATION

Geologic Age and Rock Stratigraphic Unit

Source: P.G. Schruben, R.E. Arndt and W.J. Bawiec, Geology of the Conterminous U.S. at 1:2,500,000 Scale - A digital representation of the 1974 P.B. King and H.M. Beikman Map, USGS Digital Data Series DDS - 11 (1994).

STATSGO: State Soil Geographic Database

Source: Department of Agriculture, Natural Resources Conservation Service (NRCS)

The U.S. Department of Agriculture's (USDA) Natural Resources Conservation Service (NRCS) leads the national Conservation Soil Survey (NCSS) and is responsible for collecting, storing, maintaining and distributing soil survey information for privately owned lands in the United States. A soil map in a soil survey is a representation of soil patterns in a landscape. Soil maps for STATSGO are compiled by generalizing more detailed (SSURGO) soil survey maps.

SSURGO: Soil Survey Geographic Database

Source: Department of Agriculture, Natural Resources Conservation Service (NRCS)

Telephone: 800-672-5559

SSURGO is the most detailed level of mapping done by the Natural Resources Conservation Service, mapping scales generally range from 1:12,000 to 1:63,360. Field mapping methods using national standards are used to construct the soil maps in the Soil Survey Geographic (SSURGO) database. SSURGO digitizing duplicates the original soil survey maps. This level of mapping is designed for use by landowners, townships and county natural resource planning and management.

PHYSICAL SETTING SOURCE RECORDS SEARCHED

LOCAL / REGIONAL WATER AGENCY RECORDS

FEDERAL WATER WELLS

PWS: Public Water Systems

Source: EPA/Office of Drinking Water

Telephone: 202-564-3750

Public Water System data from the Federal Reporting Data System. A PWS is any water system which provides water to at least 25 people for at least 60 days annually. PWSs provide water from wells, rivers and other sources.

PWS ENF: Public Water Systems Violation and Enforcement Data

Source: EPA/Office of Drinking Water

Telephone: 202-564-3750

Violation and Enforcement data for Public Water Systems from the Safe Drinking Water Information System (SDWIS) after August 1995. Prior to August 1995, the data came from the Federal Reporting Data System (FRDS).

USGS Water Wells: USGS National Water Inventory System (NWIS)

This database contains descriptive information on sites where the USGS collects or has collected data on surface water and/or groundwater. The groundwater data includes information on wells, springs, and other sources of groundwater.

OTHER STATE DATABASE INFORMATION

Groundwater Ambient Monitoring & Assessment Program

State Water Resources Control Board

Telephone: 916-341-5577

The GAMA Program is Californias comprehensive groundwater quality monitoring program. GAMA collects data by testing the untreated, raw water in different types of wells for naturally-occurring and man-made chemicals. The GAMA data includes Domestic, Monitoring and Municipal well types from the following sources, Department of Water Resources, Department of Heath Services, EDF, Agricultural Lands, Lawrence Livermore National Laboratory, Department of Pesticide Regulation, United States Geological Survey, Groundwater Ambient Monitoring and Assessment Program and Local Groundwater Projects.

Water Well Database

Source: Department of Water Resources

Telephone: 916-651-9648

California Drinking Water Quality Database Source: Department of Public Health

Telephone: 916-324-2319

The database includes all drinking water compliance and special studies monitoring for the state of California since 1984. It consists of over 3,200,000 individual analyses along with well and water system information.

California Oil and Gas Well Locations

Source: Dept of Conservation, Geologic Energy Management Division

Telephone: 916-323-1779

Oil and Gas well locations in the state.

California Earthquake Fault Lines

Source: California Division of Mines and Geology

The fault lines displayed on EDR's Topographic map are digitized quaternary fault lines prepared in 1975 by the United State Geological Survey. Additional information (also from 1975) regarding activity at specific fault lines comes from California's Preliminary Fault Activity Map prepared by the California Division of Mines and Geology.

RADON

State Database: CA Radon

Source: Department of Public Health

Telephone: 916-210-8558 Radon Database for California

PHYSICAL SETTING SOURCE RECORDS SEARCHED

Area Radon Information

Source: USGS

Telephone: 703-356-4020

The National Radon Database has been developed by the U.S. Environmental Protection Agency

(USEPA) and is a compilation of the EPA/State Residential Radon Survey and the National Residential Radon Survey. The study covers the years 1986 - 1992. Where necessary data has been supplemented by information collected at

private sources such as universities and research institutions.

EPA Radon Zones Source: EPA

Telephone: 703-356-4020

Sections 307 & 309 of IRAA directed EPA to list and identify areas of U.S. with the potential for elevated indoor

radon levels.

OTHER

Airport Landing Facilities: Private and public use landing facilities

Source: Federal Aviation Administration, 800-457-6656

Epicenters: World earthquake epicenters, Richter 5 or greater

Source: Department of Commerce, National Oceanic and Atmospheric Administration

California Earthquake Fault Lines: The fault lines displayed on EDR's Topographic map are digitized quaternary fault lines, prepared in 1975 by the United State Geological Survey. Additional information (also from 1975) regarding activity at specific fault lines comes from California's Preliminary Fault Activity Map prepared by the California Division of Mines and Geology.

STREET AND ADDRESS INFORMATION

© 2015 TomTom North America, Inc. All rights reserved. This material is proprietary and the subject of copyright protection and other intellectual property rights owned by or licensed to Tele Atlas North America, Inc. The use of this material is subject to the terms of a license agreement. You will be held liable for any unauthorized copying or disclosure of this material.





PERMIT #: LMWP-003948

A.P.N.: 254-144-01

EST #: None

COUNTY OF SAN DIEGO DEPARTMENT OF ENVIRONMENTAL HEALTH LAND AND WATER QUALITY DIVISION MONITORING WELL PROGRAM

GEOTECHNICAL BORING CONSTRUCTION PERMIT

SITE NAME: PIRAEUS STREET

SITE ADDRESS: 0 PIRAEUS STREET, ENCINITAS 92024

PERMIT FOR: CONSTRUCTION OF GEOTECHINCAL BORINGS (8)

PERMIT APPROVAL DATE: 4/29/2019

PERMIT EXPIRES ON: 8/27/2019

RESPONSIBLE PARTY: COVELOP INCORPORATED

PERMIT CONDITIONS:

- 1. All borings must be sealed from the bottom of the boring to the ground surface with an approved sealing material as specified in California Well Standards Bulletin 74-90, Part III, Section 19.D. **Drill cuttings are not an acceptable fill material. Bentonite slurries are not an acceptable fill material in the unsaturated zone.**
- 2. All borings must be properly destroyed within 24 hours of drilling.
- 3. Placement of any sealing material at a depth greater than 30 feet must be done using the tremie method.
- 4. This work is not connected to any known unauthorized release of hazardous substances. Any contamination found in the course of drilling and sampling must be reported to DEH. All water and soil resulting from the activities covered by this permit must be managed, stored and disposed of as specified in the SAM Manual in Section 5, II, D-4. (http://www.sdcounty.ca.gov/deh/lwq/sam/manual_guidelines.html) In addition, drill cuttings must be properly handled and disposed in compliance with the Stormwater Best Management Practices of the local jurisdiction.
- 5. Within 60 days of completing work, submit a well/boring construction report, including all well and/or boring logs and laboratory data to the Well Permit Desk. This report must include all items required by the SAM Manual, Section 5, Pages 6 & 7.
- 6. This office must be given 24-hour notice of any drilling activity on this site and advanced notification of drilling cancellation. Please contact the Well Permit Desk at (858) 505-6688.

APPROVED BY:	Jon Senaha	DATE: 4/29/2019
	Jon Senaha	



PERMIT APPLICATION GROUNDWATER AND VADOSE MONITORING WELLS AND EXPLORATORY OR TEST BORINGS

OFFICE USE ONLY
OFFICE USE ONLY PERMIT LMWP# 003948
SAM CASE Y/N # None
DATE RECEIVED: 4/24/2019
FEE PAID: \$669.00

CHECK # Online

A. RESPONSIBLE PARTY Covelop Incorporated E-mail											
dmavis@covelop.net											
(The person, persons, or company respon	sible for the construction, mainte										
Mailing AddressPO Box 12910	_	City San Luis Obisbo									
Contact Person <u>Damien Mavis</u>	Р	Phone <u>805-781-3133</u>	Ext								
B. SITE ASSESSMENT PROJECT	B. SITE ASSESSMENT PROJECT NUMBER – IF APPLICABLE #										
C. CONSULTING FIRM Geocon Inc.											
Mailing Address <u>6960 Flanders D</u>	<u> Drive</u>	CitySan Diego	State CAZip 92121								
Registered Professional Lilian Ro	<u>odriguez</u>	Phone <u>858-558-6900</u>	Registration #83227(RCE)								
E-mail <u>Irodriguez@geoconinc.co</u>	<u>m</u>										
Contact PersonSAME	Phone	Ext	Email								
D. DRILLING COMPANY Tri-County	/ Drilling		C57#547737								
Contact Name Dave Maske	/ Drilling	E-mail dmaske@to	<u> </u>								
Mailing Address <u>6931 Candida S</u>	treet	City San Diego State CAZip 92126									
	Ext	Only <u>Garr Blogo</u>	Otato <u>071</u> 2.p <u>02120</u>								
E. CONSTRUCTION INFORMATION											
TYPE OF WELLS/ BORINGS TO BE CONSTRUCTED		TO BE USED	PROPOSED CONSTRUCTION								
#	CASING	SEAL/BORING BACKFILL	Estimated Groundwater Depth: 50 ft.								
☐ Groundwater	Not Applicable \underline{X}		Estimated Depth of Boring:								
□ Vadose	Type	□ Cement & Bentonite	100 ft.								
⊠ Boring <u>8</u>	Gauge	☐ Sand-Cement	Concrete Seal: 0 to 3								
☐ Soil Vapor	Diameter Screen Size	☐ Bentonite☐ Other	Annular Seal:to								
☐ Other	Filter Pack	Borehole diameter 8-30"	Filter Pack:to								
			Perforation:to								
NUMBER OF WELLS TO BE DESTROYED		g Method									
DESTROTED		☐ Air Rotary☐ Sonic	NOTE: Attach a well								
☐ Destruction	☐ Other	□ Percussion	construction diagram								
I agree to comply with the requirements of the current Site Assessment and Mitigation Manual, and with all ordinances and laws of the County of San Diego and the State of California pertaining to well/boring construction and destruction.											
	nts of the current Site Assetthe State of California peri	essment and Mitigation Man taining to well/boring constr									

			4-1		_	4/24/10	
PG/R	CE/CEG SIG	SNATURE	un	m	DATE	4/24/19	
open		site assessm				plications, except for o	
1.	ASSESSOF	R'S PARCEL I	NUMBER <u>254-14</u>	<u>4-01-00</u>			
	Site Name						
	Site Addres	s <u>Piraeus Stre</u>	et		City Encinitas	Zip <u>92</u>	<u> 2024</u>
	PROPERTY	OWNER Pira	aeus Investor LLC				
	Phone _		Ext	Fax			
	Mailing Add	ress <u>158 N M</u>	elrose Drive		City Vista	State <u>CA</u> Zip <u>920</u>	<u>83</u>
	NUMBER (OF WELLS 8		TYPE OF V	VELLS Geotechnical B	<u>orings</u>	
_							
2.			NUMBER	City		7:-	
	Site Addres	s / OWNER		City		Zip	
	Phone		 Ext	Fax	i		
	Mailing Add		_/···			Zip	
	NUMBER (OF WELLS		TYI	PE OF WELLS		
	HOMBER						
		umentation.	answer all app	·	completely and sul	bmit any required	
••	□ a.		_		a government regulator	is the lead agency	
	⊔ a.				ead agency and the cas		
			DEH	RWQCB	DTSC		
	□ b.	Part of a Pha	se I investigation	for property ownersh	nip transfer.		
	⊠ c.	Geotechnica	I investigation for	proposed construction	on or land stabilization.		
	□ d.	Other:	_				
2.	If wells are t	o be destroye	d, provide a descr	iption of method of d	lestruction NA		
3.	Are you prop	posing a variat	tion from current S	SAM Manual Require	ements for the constructions, specify these variations.		

H. FEES				
ACTIVITY	FEE SCHEDULE	AMOUNT		
Permit for Well Installations Only (Groundwater Monitoring Wells, Vapor	\$351.00 for the first monitoring well	\$351.00		
Extraction Wells)	\$224.00 for each additional well installation	x \$224.00		
Permit for Borings Only	\$235.00 for the first boring	\$235.00	<u>235.00</u>	
(CPT's, Hydropunch, Geoprobes, Temporary Well Points, etc.)	\$62.00 for each additional boring	<u>7</u> x \$ 62.00	<u>434.00</u>	
Permit for	\$235.00 for the first destruction	\$235.00		
Well Destructions Only	\$143.00 for each additional destruction	x \$143.00		
Permit for any Combination of Well Installations, Borings, & Destructions	First Activity: \$351.00 (if monitoring wells will be installed) OR \$235.00 (for borings and destructions only)	\$351.00 OR \$235.00	_	
(Except Enhanced Leak Detection & Soil Vapor Survey)	\$224.00 for each additional well	x \$224.00		
	\$ 62.00 for each additional boring	x \$ 62.00		
	\$143.00 for each additional well destruction	x \$143.00		
Permit for Soil Vapor Survey (Vadose Monitoring Wells)	\$388.00 (flat fee per site)	\$388.00		
Permit for Enhanced Leak Detection	\$235.00 for the first boring	\$368.00		
	TOTAL COST OF PERMIT		\$ <u>669.00</u>	

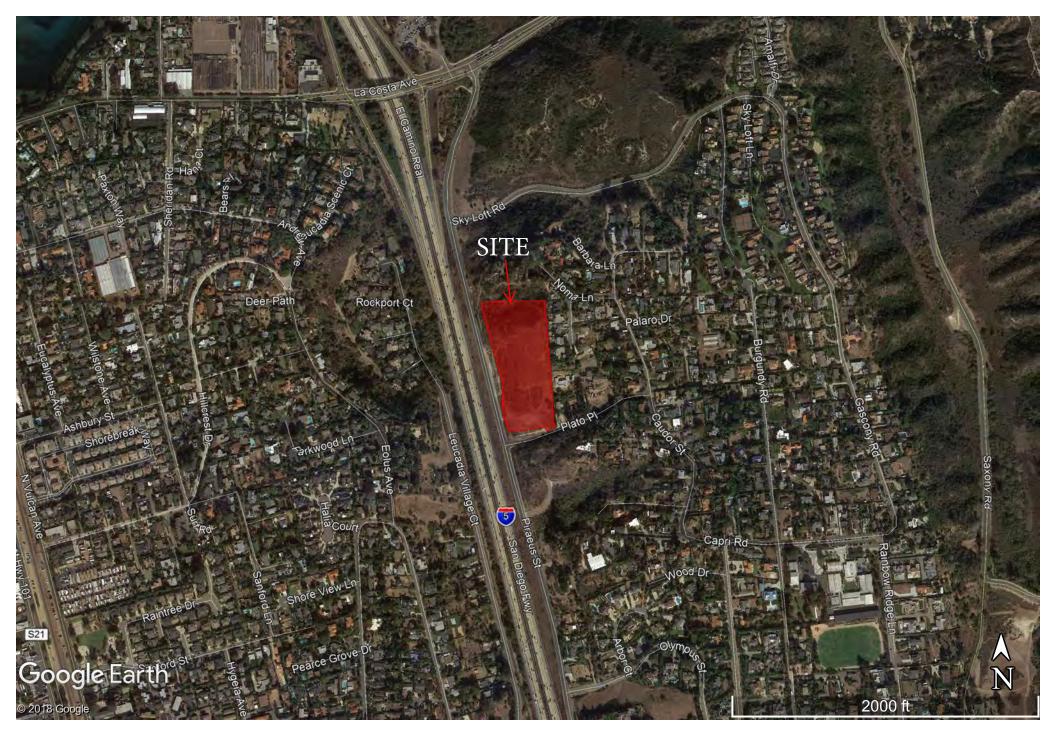


Figure 1 - Vicinity Map



Figure 2 - Boring Location Plan

Geocon Legend

B-8 ... Approx. Location of Planned Boring

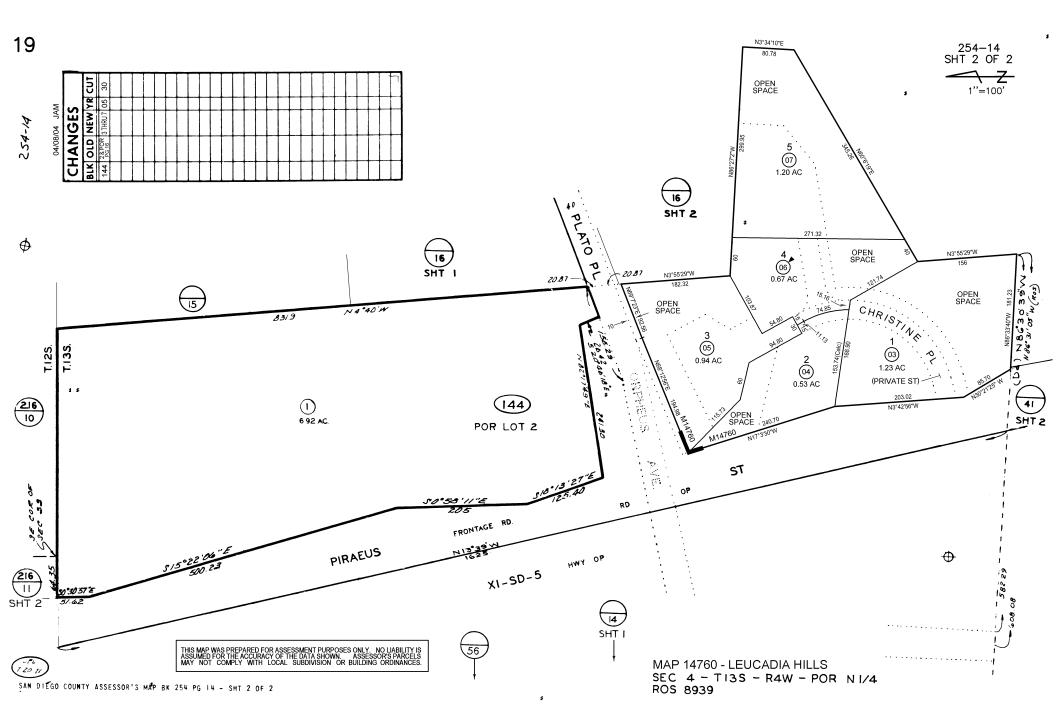


Figure 3 - Parcel Map



County of San Diego

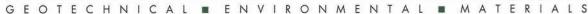
JACK MILLER DIRECTOR

DEPARTMENT OF ENVIRONMENTAL HEALTH LAND AND WATER QUALITY DIVISION

P.O. BOX 129261, SAN DIEGO, CA 92112-9261 (858)505-6688 www.sdcdeh.org ELIZABETH POZZEBON ASSISTANT DIRECTOR

PROPERTY OWNER CONSENT

Proposed locations for subsurface wor	k:		
Property Address:		Assessor's Parcel	Number (APN):
Piraeus Street		254-144-01-00	
Encinitas, CA Picasus Investor LLC I,, owner of the property/proper contractor) to conduct the following wo	ties listed above, give	my permission to <u>Geo</u> ed above.	con Incorporated (consulting company,
☐ Install monitoring wells	☐ Destroy	_ monitoring wells	☐ Drill 8 soil borings
signer for <u>Tri-County Drilling Incorpor</u> Environmental Health in which they have SAM Manual, all ordinances and law construction and destruction. I have	rated (drilling compan re agreed to complete s of the County of Sa arranged with the Re destroyed on this pro	y) have submitted a si the above-stated work a an Diego and the State esponsible Party, the p perty, to ensure proper	consulting company) and an authorized gned application to the Department of ccording the requirements of the current of California pertaining to well/boring terson who causes to have monitoring closure of the monitoring wells/borings.
Property Owner Signature: Da	te:	Col 4.	.23.19
Print Name: Title:	H	errington C.C	ANNON OWNER
Company:	P:	CACUS INVESTO	or LLC
Mailing Address:	1 = H	18 N MELROGE ARRINGTON CAN	DR. Vista CA. 92083 NONE icloud.com
	7	60. 500. 703	9





Project No. G2307-11-02 May 24, 2019

Well Permitting Clerk County of San Diego Department of Environmental Health Site Assessment and Mitigation Division 5500 Overland Avenue, Suite 110 San Diego, California 92123

Subject: SUBMITTAL OF FIGURES AND BORING LOGS FOR PERMIT CLOSURE

DEH PERMIT NO. LMWP-003948

APN NO: 254-144-01-00 ENCINITAS, CALIFORNIA

To Whom It May Concern:

On behalf of Covelop Incorporated, we prepared this letter regarding 3 small-diameter and 4 large-diameter geotechnical borings (SB-1 through SB-3 and LB-1 through LB-4, respectively) advanced at the subject site under DEH Permit No. LMWP-003984. The subsurface materials encountered consist of undocumented fill, alluvium, Terrace Deposits, and Santiago Formation. We encountered perched groundwater in the small diameter borings at depths ranging from approximately 38 to 49 feet below the existing ground surface, and we encountered seepage in the large diameter borings at depths ranging from approximately 40 to 44 feet below the existing groundwater surface. The Vicinity Map, Figure 1, depicts the approximate location of the site. The Boring Location Map, Figure 2, presents the approximate locations of the borings. The site is also depicted on the Parcel Map, Figure 3. The small and large diameter borings were 8 and 30-inches in diameter, respectively, and the borings were terminated at depths ranging from approximately 52½ and 84 feet. We backfilled the small-diameter borings with a bentonite-grout mix, and the large-diameter borings with bentonite in accordance with the requirements of the permit following the completion of the drilling, sampling, and logging operations. Details of subsurface materials encountered in the borings and backfill materials are indicated on the attached boring logs.

Please contact the undersigned if you have any questions.

Very truly yours,

GEOCON INCORPORATED

Lilian E. Rodfiguez

RCE 83227

LER:dmc

Enclosures: Figure 1, Vicinity Map

Figure 2, Boring Location Map

Figure 3, Parcel Map

Boring Logs SB-1 through SB-3 and LB-1 through LB-4

(e-mail) Addressee

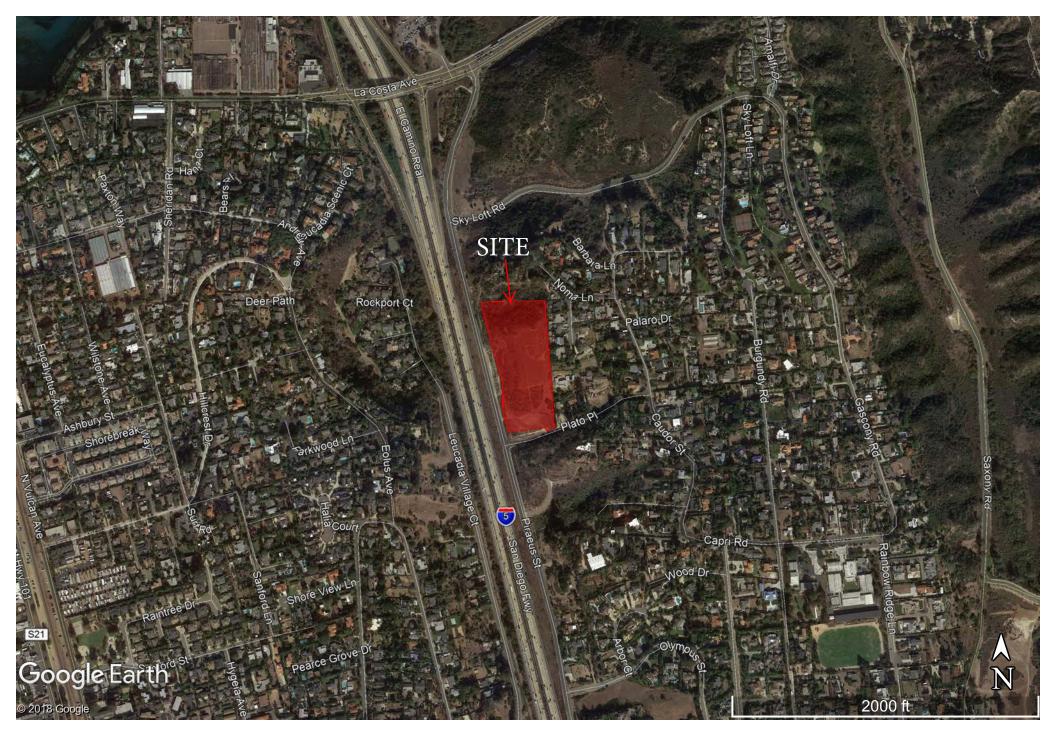


Figure 1 - Vicinity Map




Figure 2 - Boring Location Map

Geocon Legend

LB-4

... Approx. Location of Large-Diameter Boring
SB-3

... Approx. Location of Small-Diameter Boring




Figure 3 - Parcel Map

DEPTH IN FEET	SAMPLE NO.	LITHOLOGY	GROUNDWATER	SOIL CLASS (USCS)	BORING LB 1 ELEV. (MSL.) 156' DATE COMPLETED 05-06-2019 EQUIPMENT EZ BORE E-120 BY: K. HAASE	PENETRATION RESISTANCE (BLOWS/FT.)	DRY DENSITY (P.C.F.)	MOISTURE CONTENT (%)
					MATERIAL DESCRIPTION			
- 0 - - 2 -				SM	TERRACE DEPOSITS (Qt) Medium dense, damp to moist, reddish brown, Silty, fine to coarse SAND	_		
- 4 - - 4 -	LB1-1				December days	- - -	124.0	5.4
- 6 - 	LBI-I				-Becomes very dense	_	124.9	5.4
- 8 - 	LB1-2				-Becomes fine- to medium-grained	_ _		
- 10 - 	LB1-3				-Becomes moist -Cobble up to 5 inches	_	117.7	8.6
- 12 - 						_		
- 14 -								
 - 16 -	LB1-4 LB1-5			SM	Dense, moist, brown to yellowish brown, Silty, fine to coarse SAND	_	116.3	10.1
- 18 -	LB1-6			SM	-Cobble up to 8 inches -Erosional, undulatory contact	_		
- 20 - - 2 -	LB1-7				SANTIAGO FORMATION (Tsa) Dense to very dense, moist, olive to yellowish brown, Silty, fine- to coarse-grained SANDSTONE; massive and very weakly laminated single undulatory sub vertical sand filled fracture 1/8"-1/4" wide, fracture is completely filled, trace claystone rip up clasts; rounded less than 3/4"	_ _ _		
- 22 - 					completely fined, trace claystone up up clasts; rounded less than 3/4"	_		
- 24 - 	LB1-8				-Oxidation			
- 26 - - 28 -				CL	-Bioturbated contact Hard, moist, grayish olive, CLAYSTONE; oxidation	-		
- 30 - 	LB1-9				-Shear, thin, 1/4" thick soft plastic clay gouge remolded, flat, moderately polished bounding surface with weak strike continuous around hole 1° at N30W DDD	_ _ _	107.5	20.3

Figure A-1, Log of Boring LB 1, Page 1 of 2

G2307-11-02.GPJ

SAMPLE SYMBOLS	SAMPLING UNSUCCESSFUL	STANDARD PENETRATION TEST	DRIVE SAMPLE (UNDISTURBED)
SAIVII LE STIVIDOLS	DISTURBED OR BAG SAMPLE	CHUNK SAMPLE	▼ WATER TABLE OR SEEPAGE

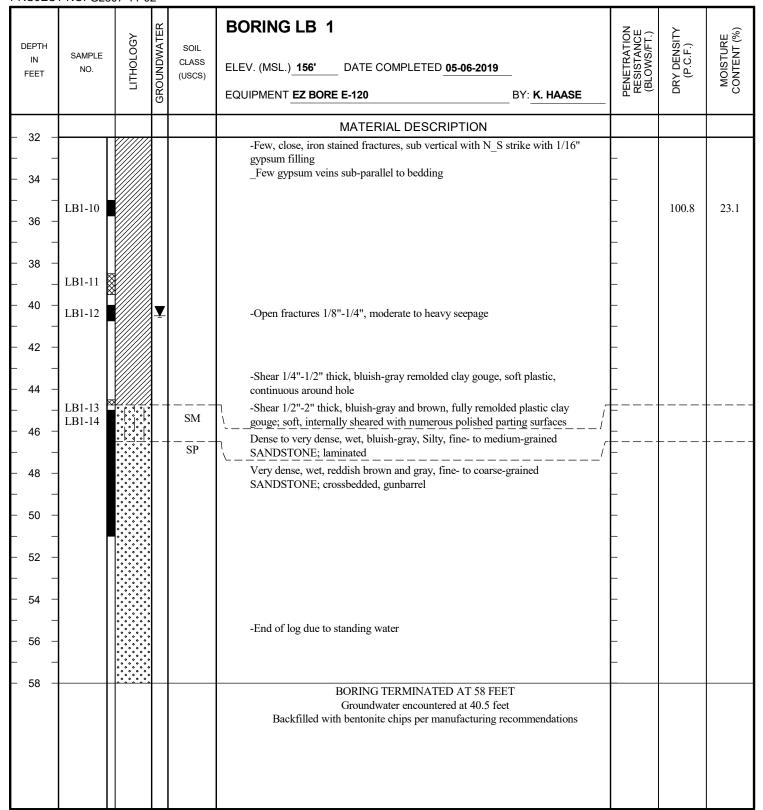


Figure A-1, Log of Boring LB 1, Page 2 of 2

TURBED)		

G2307-11-02.GPJ

SAMPLE SYMBOLS

... SAMPLING UNSUCCESSFUL

... STANDARD PENETRATION TEST

... DRIVE SAMPLE (UNDISTURBED)

... UNDISTURBED OR BAG SAMPLE

... WATER TABLE OR SEEPAGE

TROOLO	71 NO. G230	07 11 0	-					
DEPTH IN FEET	SAMPLE NO.	LITHOLOGY	GROUNDWATER	SOIL CLASS (USCS)	BORING LB 2 ELEV. (MSL.) 174' DATE COMPLETED 05-07-2019 EQUIPMENT EZ BORE E-120 BY: K. HAASE	PENETRATION RESISTANCE (BLOWS/FT.)	DRY DENSITY (P.C.F.)	MOISTURE CONTENT (%)
			Н		MATERIAL RECORDERION			
- 0 -					MATERIAL DESCRIPTION			
U				SM/SC	TERRACE DEPOSITS (Qt)			
	-		1		Medium dense to dense, moist, Silty to Clayey, fine to coarse SAND	-		
	1 1	国有体	:					
- 2 -	1 1		1			_		
L -]					L		
			4					
- 4 -	1 1		:			-		
			.]					
	1		:		-Vertical fractions, 1/4"-3" wide; completely sand filled with roots			
- 6 -	-		1		•	-		
			-[
F -	1							
- 8 -	4					_		
			1					
-	1		1			_		
- 10 -	1 1	持持	1			_		
			1					
F -	1	医闭条	.			-		
- 12 -]		1					
12								
F -	1 1	불러축	╁┤	SM	Dense, moist, brown to yellowish brown, Silty, fine to coarse SAND	 		
- 14 -			1	SIVI	Dense, moist, brown to yellowish brown, Silty, line to coarse SAND			
14			1					
-	1 1	li li	.]			-		
- 16 -			:					
- 10 -	1 1		1		-Lenses of yellowish brown, fine to coarse sand			
	-		:			_		
- 18 -		国际						
- 10 -	1	国过	:					
F -	-{	開胃集	1			-		
- 20 -]	EL TE				L		
_ 20 -]				-Less cohesion	Γ		
F -	-{	压让				F .		
_ 22]					L		
- 22 -			<u>.</u> -			L		
F -	- I		.	SP	Dense, damp, light brown, fine- to medium-grained SANDSTONE; oxidized	F .		
- 24 -]		.		and micaceous planer laminate	L I		
24			:					
-	- I		:		Polling of hole logged cyttings only helesy	F .		
- 26 -]		:		-Belling of hole, logged cuttings only below	L		
_ 20 -								
F -	-					F .		
- 28 -]			l	L	L!		L
]		:[7	SM	Medium dense, damp, yellowish brown, Silty, fine to coarse SANDSTONE;			
-	- I		:		cobble up to 8"	F .		
20 -]		<u>.</u>					
- 30 -			:[]:	SP	SANTIAGO FORMATION (Tsa)			
F -	- I		:		Dense to very dense, moist, yellowish brown, fine- to coarse-grained	F .		
L	<u> </u>		Ŀ		SANDSTONE			

Figure A-2, Log of Boring LB 2, Page 1 of 3

G2307-1	1-02.	GPJ

SAMPLE SYMBOLS	SAMPLING UNSUCCESSFUL	STANDARD PENETRATION TEST	DRIVE SAMPLE (UNDISTURBED)
CAIVII EE OTIVIBOEO	DISTURBED OR BAG SAMPLE	CHUNK SAMPLE	▼ WATER TABLE OR SEEPAGE

	1 NO. G230	77 11 0	_					
DEPTH IN FEET	SAMPLE NO.	LITHOLOGY	GROUNDWATER	SOIL CLASS (USCS)	BORING LB 2 ELEV. (MSL.) 174' DATE COMPLETED 05-07-2019 EQUIPMENT EZ BORE E-120 BY: K. HAASE	PENETRATION RESISTANCE (BLOWS/FT.)	DRY DENSITY (P.C.F.)	MOISTURE CONTENT (%)
			Н		MATERIAL RECORDING			
- 32 -		0.0.0.0.0	Н		MATERIAL DESCRIPTION			
						_		
- 34 -						L		
34								
- 36 -						_		
						-		
- 38 -						-		
L _						L		
- 40 -						L		
				ML/CL	Very stiff to hard, moist, bluish gray, SILTSTONE to CLAYSTONE; oxidized in areas			
					oxidized in areas			
- 42 -						_		
F -						-		
- 44 -						-		
						_		
- 46 -						L		
4.0								
- 48 -								
						-		
- 50 -						-		
<u> </u>						F		
- 52 -						L		
						<u> </u>		
_ F4						L		
- 54 -								
						_		
- 56 -]				 		
F -	LB2-1				-Approximately bedding plane shear	-		
- 58 -]				-		
L 4						<u> </u>		
- 60 -						L		
30								
- 62 -		[[[[[[
F -		H.H.H.	++		Very dense, damp to moist, light yellowish brown, fine- to coarse-grained	 		
			.L		y			

Figure A-2, Log of Boring LB 2, Page 2 of 3

G2307-11-02.GPJ

SAMPLE SYMBOLS

... SAMPLING UNSUCCESSFUL

... STANDARD PENETRATION TEST

... DRIVE SAMPLE (UNDISTURBED)

... UNDISTURBED OR BAG SAMPLE

... CHUNK SAMPLE

... CHUNK SAMPLE

... WATER TABLE OR SEEPAGE

	1 NO. G230	0,						
DEPTH IN FEET	SAMPLE NO.	LITHOLOGY	GROUNDWATER	SOIL CLASS (USCS)	BORING LB 2 ELEV. (MSL.) 174' DATE COMPLETED 05-07-2019 EQUIPMENT EZ BORE E-120 BY: K. HAASE	PENETRATION RESISTANCE (BLOWS/FT.)	DRY DENSITY (P.C.F.)	MOISTURE CONTENT (%)
			\boldsymbol{T}					
			1 1		MATERIAL DESCRIPTION			
- 64 -	<u> </u>	0,0,0,0,0	,		CANDOTONE 111 COLI			
		·	·		SANDSTONE; cobble up to 6 inches			
	1]			-		
	1		,					
– 66 <i>–</i>	1 1	000000000000000000000000000000000000000	1 1			-		
	1		, I					
-	1 1	•°•°•°	·			-		
			1					
– 68 <i>–</i>	1		,			-		
			1					
F -	1		,			_		
70		·	·					
- 70 -	1 1]					
		· • • • • • • • • • • • • • • • • • • •	·					
	1							
- 72 -		· • • • • • • • • • • • • • • • • • • •	·			L		
]					
		· · · · · · · · · · ·	·			_		
			,					
- 74 -	1		·			-		
			,					
-	1		·			⊢		
70			.					
– 76 <i>–</i>	1 1					_		
			1					
	1 1		,					
- 78 -			1			L		
70			, I					
L _			1			L		
			, I					
– 80 <i>–</i>			1			_		
			, 					
	1	* * * * * * * * * * * * * * * * * * *	1			-		
			, l					
- 82 -	1	0.000	1			_		
		[* * * * * * * * * * * * * * * * * * *	.[]					
			1					
- 84 -		<u> `***\</u>						
J-					BORING TERMINATED AT 84 FEET			
					Groundwater not encountered			
					Backfilled with bentonite chips per manufacturing recommendations			
					Backfilled with beholitic emps per manufacturing recommendations			
1								
1		1						
		1						
1		1						
		1						

Figure A-2, Log of Boring LB 2, Page 3 of 3

3230	7-1	1_0	12 (GP.

SAMPLE SYMBOLS	SAMPLING UNSUCCESSFUL	STANDARD PENETRATION TEST	DRIVE SAMPLE (UNDISTURBED)
	DISTURBED OR BAG SAMPLE	CHUNK SAMPLE	▼ WATER TABLE OR SEEPAGE

1110020	1 NO. G230	77 11 0						
DEPTH IN FEET	SAMPLE NO.	LITHOLOGY	GROUNDWATER	SOIL CLASS (USCS)	BORING LB 3 ELEV. (MSL.) 176' DATE COMPLETED 05-08-2019 EQUIPMENT EZ BORE E-120 BY: K. HAASE	PENETRATION RESISTANCE (BLOWS/FT.)	DRY DENSITY (P.C.F.)	MOISTURE CONTENT (%)
			П		MATERIAL DESCRIPTION			
- 0 -		in in Engl	Н	C) (
			1	SM	TERRACE DEPOSITS (Qt) Loose to medium dense, dry to damp, Silty, fine- to medium-grained SAND			
			1		Loose to medium dense, dry to damp, sitty, fine- to medium-gramed SAND			
- 2 -			1			-		
		国际						
			╁┤		Vertical fractures, 1/2" to 3" wide, sand infilled	 		
- 4 -			1	SC	Medium dense, moist, reddish brown, Clayey, fine to medium SAND	_		
L -			1 1			_		
	LB3-1	///	1					
- 6 -		1///						
F -		1///	1		X7 -: 10 - 1/40 - 0.1/00 -: 1 - 1: 011 1	F		
- 8 -		///	1		Vertical fractures, 1/4" to 2 1/2" wide, sand infilled			
		1/	1					
F -		///	1 1			-		
- 10 -		1//	1			L		
10			1 1		-Less fractures			
F -		1///	1			-		
- 12 -			1					
		1//	1		-Becomes dense			
F 7						 		
- 14 -		//	1 1			_		
			1					
	LB3-2	////	1				116.1	5.9
- 16 -		///_	╁┤		Down with home for the william CANID	 		
			1	SP	Dense, moist, brown, fine to medium SAND	L		
- 18 -			1			-		
			1					
			1					
- 20 -			1		-Yellowish brown, fine to coarse SAND lenses			
-			1		,	-		
22			1					
- 22 -			1					
-			1			-		
- 24 -		77/	11	SC	Dense, moist, reddish brown, Clayey, fine to coarse SAND	F		
		///	1		• • • • • • • • • • • • • • • • • • • •			
F 7		1///	1			 		
- 26 -						_		
		1//	1		-Dark brown, sandy clay rip-up clasts			
			∤			Γ		
- 28 -		1//				-		
		1///	1 I			L		
		1//	1		-Cobble lag up to 8"			
- 30 -	LB3-3		1			 	101.5	7.5
L 4			1			L I	101.5	1.5
]					
		/ . / .	~					

Figure A-3, Log of Boring LB 3, Page 1 of 3

G2307-11-02.GPJ	

SAMPLE SYMBOLS	SAMPLING UNSUCCESSFUL	STANDARD PENETRATION TEST	DRIVE SAMPLE (UNDISTURBED)
SAMI LE STIMBOLS	DISTURBED OR BAG SAMPLE	CHUNK SAMPLE	▼ WATER TABLE OR SEEPAGE

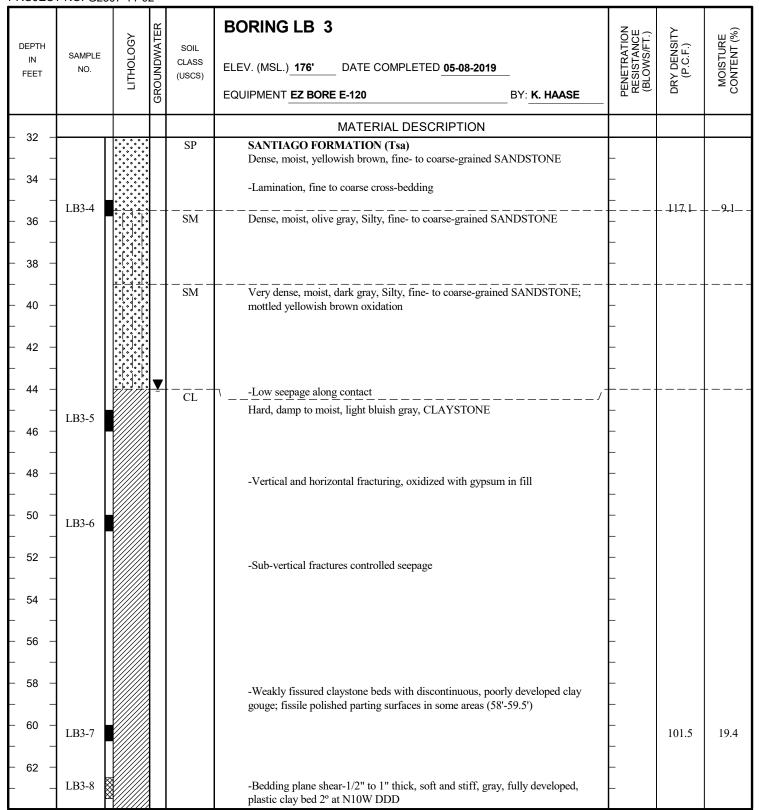


Figure A-3, Log of Boring LB 3, Page 2 of 3

		_

G2307-11-02.GPJ

SAMPLE SYMBOLS	SAMPLING UNSUCCESSFUL	STANDARD PENETRATION TEST	DRIVE SAMPLE (UNDISTURBED)
SAMI LE STIMBOLS		CHUNK SAMPLE	▼ WATER TABLE OR SEEPAGE

	1 NO. G230	37-11-0						
DEPTH IN FEET	SAMPLE NO.	LITHOLOGY	GROUNDWATER	SOIL CLASS (USCS)	BORING LB 3 ELEV. (MSL.) 176' DATE COMPLETED 05-08-2019 EQUIPMENT EZ BORE E-120 BY: K. HAASE	PENETRATION RESISTANCE (BLOWS/FT.)	DRY DENSITY (P.C.F.)	MOISTURE CONTENT (%)
			П		MATERIAL DESCRIPTION			
- 64 - - 66 - 				SM	-Bedding plane shear-1" to 1 1/4" thick, soft and stiff, gray, fully developed, moderately to fully remolded, plastic clay bed; numerous polished internal parting surfaces, 1° at N10W DDD Very dense, moist, bluish gray, fine- to medium-grained SANDSTONE	- -		
- 68 -					¬ -Contact interbedded / -			L — — —
 - 70 -	LB3-9			SM	Very dense, moist, olive to yellowish brown, Silty, fine- to medium-grained SANDSTONE	_ _		
- 72 - - 7 -						_ _ _		
- 74 - 					-Concretion	<u> </u>		
- 76 - 						-		
- 78 -						_		
<u> </u>					-Becomes finer grained	_		
- 80 - 								
- 82 -						_		
┠╶┤						_		
- 84 <i>-</i>		<u> o`</u> o e			BORING TERMINATED AT 84 FEET Groundwater encountered at 44 feet Backfilled with bentonite chips per manufacturing recommendations			

Figure A-3, Log of Boring LB 3, Page 3 of 3

32307-1	1_0	12	GP.

SAMPLE SYMBOLS	SAMPLING UNSUCCESSFUL	STANDARD PENETRATION TEST	DRIVE SAMPLE (UNDISTURBED)
SAMI LE STIMBOLS	DISTURBED OR BAG SAMPLE	CHUNK SAMPLE	▼ WATER TABLE OR SEEPAGE

	1 110. 020							
DEPTH IN FEET	SAMPLE NO.	LITHOLOGY	GROUNDWATER	SOIL CLASS (USCS)	BORING LB 4 ELEV. (MSL.) 154' DATE COMPLETED 05-09-2019 EQUIPMENT EZ BORE E-120 BY: R. ADAMS	PENETRATION RESISTANCE (BLOWS/FT.)	DRY DENSITY (P.C.F.)	MOISTURE CONTENT (%)
			П		MATERIAL DESCRIPTION			
- 0 -		777	\vdash	9.0				
 - 2 -				SC	TERRACE DEPOSITS (Qt) Dense, damp to moist, reddish brown to dark brown, Clayey, fine to coarse SAND; massive to very weakly bedded, few brown paleosol horizons	_		
- 4 -						_		
- 6 -						_		
- 8 -								
- 10 -					-Paleosol, 2"-6" thick, reddish to dark brown sand with trace silt			
- 12 - 				SC	Medium dense to dense, moist, brown to reddish brow, Clayey, fine to coarse SAND; gravel and cobble up to 6 inches	_		
- 14 <i>-</i>				SM	SANTIAGO FORMATION (Tsa) Dense to very dense, damp, grayish to yellowish brown, Silty, fine- to	_		
- 16 <i>-</i>					coarse-grained SANDSTONE; massive to very weakly laminated, some cross bedding, few sand filled fractures extending down from contact, narrowing with increasing depth	_		
- 18 -						_		
- 20 -					-Coarse grained	_		
- 22 -						_		
- 24 -				. – – – –	-Mottled ¬ -Sharp, bioturbated contact	- - 		
 - 26 -				CL	Stiff to very stiff, damp, bluish gray to mottled orangish gray, CLAYSTONE; interbedded siltstone, oxidated laminae, short closed fractures	_		
 - 28 -						-		
- 30 -						<u>-</u>		
_		HRIL				_		

Figure A-4, Log of Boring LB 4, Page 1 of 2

G2307-1	1-02.	GP.

SAMPLE SYMBOLS	SAMPLING UNSUCCESSFUL	STANDARD PENETRATION TEST	DRIVE SAMPLE (UNDISTURBED)
CAIVII EL CTIVIDOLO	DISTURBED OR BAG SAMPLE	CHUNK SAMPLE	▼ WATER TABLE OR SEEPAGE

1110000	1 NO. G230	37 - 1 1-0						
DEPTH IN FEET	SAMPLE NO.	LITHOLOGY	GROUNDWATER	SOIL CLASS (USCS)	BORING LB 4 ELEV. (MSL.) 154' DATE COMPLETED 05-09-2019 EQUIPMENT EZ BORE E-120 BY: R. ADAMS	PENETRATION RESISTANCE (BLOWS/FT.)	DRY DENSITY (P.C.F.)	MOISTURE CONTENT (%)
			П		MATERIAL DESCRIPTION			
- 32 -			Ш		MATERIAL DESCRIPTION			
32	1 1	KIRW	1 I	ML	Stiff to hard, damp, gray to grayish brown, Clayey, SILTSTONE; massive,			
F -	1 1	nnun	1 I		occasional closed fracture	-		
0.4	l	[K][K]	1					i .
- 34 -	1 1	KIRW	1 I					1
L _]	111/1/1/1	1 I			L		1
	1 1	[K][K]	1					1
- 36 -	1	KIKK	1 I			-		1
	1 1	nnin	1 I					1
	1 1	[K][K]	1		Town-World context			
- 38 -			1-4		-Transitional contact	L		
		<i>\/////</i>	1	CL	Stiff to hard, moist, bluish gray, CLAYSTONE; very weakly fissured,			
	1 1		1 1		oxidized laminae, little seepage, few closed fractures, few thin, 1/8" thick,	–		
- 40 -			ĮĮI		gypsum veins parallel to bedding	_		
.0	1 1		1 I					
– –	1 1		1 1			_		
40	1 1		1 1					
- 42 -	1 1		1 1					
L -			1 I		C1 2/48 18 1:1 1 1 1 1 0 0 0	_		
	1 1		1 1		-Shear, 3/4" to 1" thick, gray, weak to moderately remolded, soft to very soft,			
- 44 -	1 1	F-7-1-7-1	1-1	SM	plastic clay gouge; increase fissuring above shear	 -		-
]]	5111	-Shear, 1 1/2" thick, gayish brown, weakly remolded, fully developed, soft			
	1 1		:		plastic, clay bed, internally sheared with numerous parting surfaces, 1° N63W			
- 46 -	1 1				DDD	-		
	1 1		1		very dense, damp, bluish gray, Silty, medium- to coarse-grained			
	1 1		Π٦	SP	SANDSTONE			
– 48 <i>–</i>		l			-1/4" TO 1/2" sub-horizontal fractures with seepage; 40% TO 60% gypsum	-		
	1 1		1		filled			
	1		1		Very dense, damp, yellowish gray, medium- to coarse-grained SANDSTONE;			
- 50 -			:		very weakly laminated	_		
	1 1	l	1		very weakly lanimated			
F -						 		
- 52 -		[********				L		
\\ \frac{\sigma_{2}}{2}		:•••••						
F -		0000000			-Concretion bed	 		į I
L 51 -					-Concretion ded	L		
- 54 -								
						 -		
F0		:::::::::::::::::::::::::::::::::::::						į I
– 56 <i>–</i>	1					Γ		į I
-						L I		į I
1		:•:•:•						į I
- 58 -	1 1	0000000				 		į I
L -						L		į I
		[:::::::::::::::::::::::::::::::::::::						
– 60 –		* [*] *****	H		BORING TERMINATED AT 60 FEET			
1					Groundwater encountered at 40 feet			
					Backfilled with bentonite chips per manufacturing recommendations			
					Sackfilled with contonic emps per manufacturing reconfinentiations			
	l	I	ıl			1		ı I

Figure A-4, Log of Boring LB 4, Page 2 of 2

G2307-11-02.GPJ

SAMPLE SYMBOLS	SAMPLING UNSUCCESSFUL	STANDARD PENETRATION TEST	DRIVE SAMPLE (UNDISTURBED)
SAMI LE STIMBOLS	DISTURBED OR BAG SAMPLE	CHUNK SAMPLE	▼ WATER TABLE OR SEEPAGE

	1 110. 0200							
DEPTH IN FEET	SAMPLE NO.	LITHOLOGY	GROUNDWATER	SOIL CLASS (USCS)	BORING SB 1 ELEV. (MSL.) 115' DATE COMPLETED 05-08-2019 EQUIPMENT CME 75 BY: L. RODRIGUEZ	PENETRATION RESISTANCE (BLOWS/FT.)	DRY DENSITY (P.C.F.)	MOISTURE CONTENT (%)
			П		MATERIAL DESCRIPTION			
- 0 - - 2 -	SB1-1		2 2 2 2 2 2 2 2 2 2 2 2 2 2 2 2 2 2 2 2	SC	UNDOCUMENTED FILL (Qudf) Loose to medium dense, moist, yellowish to grayish brown, Clayey, fine to coarse SAND; trace gravel	_		
- 4 - - 4 -			2 2 4 1 1		-Becomes medium dense	_		
- 6 - 	SB1-2				-Becomes damp; chunks of gray siltstone	46 - -	113.3	8.1
- 8 - 						-		
- 10 - - 12 -	SB1-3				-Becomes moist, dark brown	38	123.0	11.1
- 14 -	 - -					- -		
	SB1-4			SC	ALLUVIUM (Qal) Loose, damp, dark yellowish brown, Clayey, fine to coarse SAND	16	123.0	6.5
- 18 - 						-		
- 20 - 	SB1-5 SB1-6				Becomes medium dense; finer-grained	- 18	106.1	5.3
- 22 - - 24 -						- -		
	SB1-7				-Becomes moist; clay content increases	_ 27 _	114.0	11.8
- 28 - - 2 -						- -		
- 30 - 	SB1-8					_ 19 	108.8	10.8

Figure A-5, Log of Boring SB 1, Page 1 of 2

G2307-11-02.GPJ

SAMPLE SYMBOLS

... SAMPLING UNSUCCESSFUL

... STANDARD PENETRATION TEST

... DRIVE SAMPLE (UNDISTURBED)

... CHUNK SAMPLE

... WATER TABLE OR SEEPAGE

	1 140. 020	0,	_					
DEPTH IN FEET	SAMPLE NO.	LITHOLOGY	GROUNDWATER	SOIL CLASS (USCS)	BORING SB 1 ELEV. (MSL.) 115' DATE COMPLETED 05-08-2019 EQUIPMENT CME 75 BY: L. RODRIGUEZ	PENETRATION RESISTANCE (BLOWS/FT.)	DRY DENSITY (P.C.F.)	MOISTURE CONTENT (%)
			П		MATERIAL DESCRIPTION			
- 32 -		177						
 - 34 -						_		
 - 36 -	SB1-9				Becomes loose, wet	_ _ _	110.2	15.0
- 38 -			▼		-Measured after leaving hole open for 15 min.	_		
- 40 -	SB1-10					17		
- 42 - 						_		
- 44 <i>-</i>						_ _		
- 46 - 	SB1-11					16 -	109.6	20.5
- 48 <i>-</i>						_ _		
- 50 -	ļ	///						
52 -	SB1-12			SM	SANTIAGO FORMATION (Tsa) Very dense, damp, light yellowish to grayish brown, Silty, fine-grained SANDSTONE	80/10"		
OZ.	SB1-13	* * * * * * * * * * * * * * * * * * *	<u> </u>		BORING TERMINATED AT 52.5 FEET Groundwater encountered at 38 feet Backfilled with 18.3 ft³ of bentonite grout	50/5"		

Figure A-5, Log of Boring SB 1, Page 2 of 2

G2307-11-02.GPJ

SAMPLE SYMBOLS

... SAMPLING UNSUCCESSFUL

... STANDARD PENETRATION TEST

... DRIVE SAMPLE (UNDISTURBED)

... UNDISTURBED OR BAG SAMPLE

... CHUNK SAMPLE

... CHUNK SAMPLE

... WATER TABLE OR SEEPAGE

	1 NO. G230	,, ,, ,	_					
DEPTH IN FEET	SAMPLE NO.	ПТНОГОСУ	GROUNDWATER	SOIL CLASS (USCS)	BORING SB 2 ELEV. (MSL.) 111' DATE COMPLETED 05-08-2019 EQUIPMENT CME 75 BY: L. RODRIGUEZ	PENETRATION RESISTANCE (BLOWS/FT.)	DRY DENSITY (P.C.F.)	MOISTURE CONTENT (%)
			П		MATERIAL DESCRIPTION			
- 0 - 2 -	SB2-1			SC	UNDOCUMENTED FILL (Qudf) Loose to medium dense, moist, yellowish to grayish brown, Clayey, fine to coarse SAND; trace organics, trace gravel	_		
- 4 - - 4 - 6 -	SB2-2				-Becomes dense; chunks of gray siltstone and sandstone	- - 61	120.2	11.4
- 8 - - 8 - - 10 -	SB2-3				-Becomes medium dense	- - - - 32	112.4	16.4
- 12 - - 12 -	582-3				-Becomes medium dense	- - -	112.4	16.4
- 14 - 16 - - 18 -	SB2-4			SC/SW	ALLUVIUM (Qal) Medium dense, moist, dark yellowish brown, Clayey, fine to medium SAND to well-graded, fine to medium SAND	19 - -	115.0	9.1
- 20 - - 22 -	SB2-5			<u></u> -	Medium dense, moist, dark yellowish brown, Clayey, fine to medium SAND	- <u>-</u> 22 - -	115.2	
- 24 - - 24 - 26 -	SB2-6						107.1	6.5
- 28 - - 28 - 30 -	SB2-7					_ _ _ _ _ 16	110.8	12.2
	1		1			_		

Figure A-6, Log of Boring SB 2, Page 1 of 2

G2307-11-02.GPJ

INOULO	1 NO. G230	07-11-0	12					
DEPTH IN FEET	SAMPLE NO.	LITHOLOGY	GROUNDWATER	SOIL CLASS (USCS)	BORING SB 2 ELEV. (MSL.) 111' DATE COMPLETED 05-08-2019 EQUIPMENT CME 75 BY: L. RODRIGUEZ	PENETRATION RESISTANCE (BLOWS/FT.)	DRY DENSITY (P.C.F.)	MOISTURE CONTENT (%)
			П		MATERIAL DESCRIPTION			
- 32 -		7.17	+		= =			
<u> </u>		1///				_		
- 34 -		1//	1					
- 34 -	1		1					
-	SB2-8		1-1	SM/SP	Medium dense, moist, dark yellowish brown, Silty, fine SAND to	19	112.4	9.6
- 36 -	552 0			SIVESI	poorly-graded fine SAND		112.1	7.0
		持事	1		1 7 5			
	1							
- 38 -	1					-		
-	.					_		
- 40 -								
40	SB2-9		1 -	SC	Medium dense, saturated, yellowish brown, Clayey, fine SAND	18	115.4	17.0
-	 		1			_		
- 42 -		///	1			_		
L _]	1//						
		1//	1					
- 44 -	1					_		
-	SB2-10		1			- 18		
- 46 -	SB2-10		1			_ 18		
40		1//	1					
_	1	///	1			_		
- 48 -	1					_		
		1///	1			_		
50		///	1					
- 50 -	SB2-11		1		-Becomes light reddish brown	24	114.5	19.5
h -	│		1			_		
- 52 -						_		
L _]	1//	1					
		1//						
- 54 -			1			_		
-	SB2-12		\mathbb{H}	SM	SANTIAGO FORMATION (Tsa)	82/8"		
- 56 -	SB2-12 SB2-13			5111	Very dense, damp, light yellowish brown to gray, Silty, fine-grained	_		
	SB2-13	°.,°.°.°\° 	Н		SANDSTONE	50/6"		
			Ш		BORING TERMINATED AT 56.5 FEET			
					Groundwater encountered at 40 feet			
					Backfilled with 19.7 ft ³ of bentonite grout			
			П					

Figure A-6, Log of Boring SB 2, Page 2 of 2

22307-1	1_0	2 G	2

SAMPLE SYMBOLS

| ... SAMPLING UNSUCCESSFUL | ... STANDARD PENETRATION TEST | ... DRIVE SAMPLE (UNDISTURBED)
| ... DISTURBED OR BAG SAMPLE | ... CHUNK SAMPLE | ... WATER TABLE OR SEEPAGE

INOSEC	PROJECT NO. G2307-11-02							
DEPTH IN FEET	SAMPLE NO.	LITHOLOGY	GROUNDWATER	SOIL CLASS (USCS)	BORING SB 3 ELEV. (MSL.) 107' DATE COMPLETED 05-08-2019 EQUIPMENT CME 75 BY: L. RODRIGUEZ	PENETRATION RESISTANCE (BLOWS/FT.)	DRY DENSITY (P.C.F.)	MOISTURE CONTENT (%)
					MATERIAL DESCRIPTION			
- 0 - 2 - 	SB3-1			SM	UNDOCUMENTED FILL (Qudf) Loose to medium dense, damp, yellowish brown, Silty, fine to coarse SAND; trace organics; trace gravel -Becomes medium dense	- - -		
- 4 - 6 -	SB3-2				-Becomes dense, dark yellowish brown	- - 56 -	120.9	3.7
- 8 - 	SB3-3				-Becomes medium dense, yellowish brown to gray	- - - ₂₅	110.8	9.3
- 12 - - 12 - 						- - -		
- 16 - - 18 -	SB3-4			SC/CL	ALLUVIUM (Qal) Loose, moist, dark brown to yellowish brown, Clayey, fine to medium SAND to Sandy CLAY	16	121.1	11.5
 - 20 -	SB3-5			<u></u> -	Loose, moist, dark brown, Clayey, fine to medium SAND	_ 	- 116.1	 -
 - 22 -	303-3			SC	Loose, moist, dark orown, Ciayey, thie to medium SAND	- 14 - -	110.1	7. 4
- 24 - 			,			_		
- 26 - 			! ! !			_ _		
- 28 - 						_		
- 30 - 	SB3-6				-Becomes light yellowish brown; clay content increases	_ _ _	112.6	11.8

Figure A-7, Log of Boring SB 3, Page 1 of 2

G2307-11-02.GPJ

SAMPLE SYMBOLS

... SAMPLING UNSUCCESSFUL

... STANDARD PENETRATION TEST

... DRIVE SAMPLE (UNDISTURBED)

... CHUNK SAMPLE

... WATER TABLE OR SEEPAGE

FROJECT NO. G2307-11-02								
DEPTH IN FEET	SAMPLE NO.	LITHOLOGY	GROUNDWATER	SOIL CLASS (USCS)	BORING SB 3 ELEV. (MSL.) 107' DATE COMPLETED 05-08-2019 EQUIPMENT CME 75 BY: L. RODRIGUEZ	PENETRATION RESISTANCE (BLOWS/FT.)	DRY DENSITY (P.C.F.)	MOISTURE CONTENT (%)
			Н		MATERIAL DECORPTION			
- 32 -		77.76.50	Щ		MATERIAL DESCRIPTION			
			1					
- 34 -		///	1			_		
-	GD2.7		: l			_ 17	100.0	144
- 36 -	SB3-7		1			17	109.8	14.4
30								
–						_		
- 38 -		///	1			_		
L _			1			_		
			1					
- 40 -	SB3-8		11	SM	Loose, damp, light yellowish to grayish brown, Silty, fine SAND		97.8	5.7
-			1		, 1, C , C ,	_		
- 42 -						_		
		团社						
_						_		
- 44 -						_		
L _	L							
	SB3-9		1	SC	Loose, moist, light yellowish to grayish brown, Clayey, fine SAND	13	96.0	14.4
– 46 <i>–</i>			1			_		
-		///	1			_		
- 48 -						_		
.0		1//	I√I					
			1-1		-Becomes saturated	_		
– 50 <i>–</i>	SB3-10		1			- 30		
L -	3D3-10			SM	SANTIAGO FORMATION (Tsa)			
50			:		Very dense, moist, light yellowish to grayish brown, Silty, fine-grained			
- 52 -			:		SANDSTONE	_		
F -						-		
- 54 -						_		
						= # 0./50		
1	SB3-11	[.º,º]º.ĕ; 	╙		DODDIO TEDMBIATED AT 55 5 EFET	50/6"		
					BORING TERMINATED AT 55.5 FEET Groundwater encountered at 49 feet			
					Backfilled with 19.4 ft ³ of bentonite grout			
					of committee grown			

Figure A-7, Log of Boring SB 3, Page 2 of 2

G2307-11-02.GPJ

SAMPLE SYMBOLS	SAMPLING UNSUCCESSFUL	STANDARD PENETRATION TEST	DRIVE SAMPLE (UNDISTURBED)	
	DISTURBED OR BAG SAMPLE	CHUNK SAMPLE	▼ WATER TABLE OR SEEPAGE	



Piraeus Point

Piraeus Street/Plato Place Encinitas, CA 92024

Inquiry Number: 6844503.8

February 02, 2022

The EDR Aerial Photo Decade Package



EDR Aerial Photo Decade Package

02/02/22

Site Name: Client Name:

Piraeus Point Geocon Env. Consultants, Inc.

Piraeus Street/Plato Place 6960 Flanders Drive

Encinitas, CA 92024 San Diego, CA 92121-0000 EDR Inquiry # 6844503.8 Contact: Cole Mikesell



Environmental Data Resources, Inc. (EDR) Aerial Photo Decade Package is a screening tool designed to assist environmental professionals in evaluating potential liability on a target property resulting from past activities. EDR's professional researchers provide digitally reproduced historical aerial photographs, and when available, provide one photo per decade.

Search Results:

<u>Year</u>	<u>Scale</u>	<u>Details</u>	Source
2016	1"=500'	Flight Year: 2016	USDA/NAIP
2012	1"=500'	Flight Year: 2012	USDA/NAIP
2009	1"=500'	Flight Year: 2009	USDA/NAIP
2005	1"=500'	Flight Year: 2005	USDA/NAIP
2002	1"=500'	Acquisition Date: January 01, 2002	USGS/DOQQ
1997	1"=500'	Acquisition Date: October 16, 1997	USGS/DOQQ
1994	1"=500'	Acquisition Date: January 01, 1994	USGS/DOQQ
1990	1"=500'	Flight Date: September 06, 1990	USDA
1985	1"=500'	Flight Date: September 13, 1985	USDA
1979	1"=500'	Flight Date: February 13, 1979	EDR Proprietary Landiscor
1970	1"=500'	Flight Date: March 06, 1970	EDR Proprietary Landiscor
1967	1"=500'	Flight Date: May 07, 1967	USGS
1964	1"=500'	Flight Date: April 09, 1964	USDA
1953	1"=500'	Flight Date: April 14, 1953	USDA
1947	1"=500'	Flight Date: January 15, 1947	USGS
1939	1"=500'	Flight Date: April 16, 1939	USDA
1928	1"=500'	Flight Date: November 01, 1928	EDR Proprietary Landiscor

When delivered electronically by EDR, the aerial photo images included with this report are for ONE TIME USE ONLY. Further reproduction of these aerial photo images is prohibited without permission from EDR. For more information contact your EDR Account Executive.

Disclaimer - Copyright and Trademark Notice

This Report contains certain information obtained from a variety of public and other sources reasonably available to Environmental Data Resources, Inc. It cannot be concluded from this Report that coverage information for the target and surrounding properties does not exist from other sources. NO WARRANTY EXPRESSED OR IMPLIED, IS MADE WHATSOEVER IN CONNECTION WITH THIS REPORT. ENVIRONMENTAL DATA RESOURCES, INC. SPECIFICALLY DISCLAIMS THE MAKING OF ANY SUCH WARRANTIES, INCLUDING WITHOUT LIMITATION, MERCHANTABILITY OR FITNESS FOR A PARTICULAR USE OR PURPOSE. ALL RISK IS ASSUMED BY THE USER. IN NO EVENT SHALL ENVIRONMENTAL DATA RESOURCES, INC. BE LIABLE TO ANYONE, WHETHER ARISING OUT OF ERRORS OR OMISSIONS, NEGLIGENCE, ACCIDENT OR ANY OTHER CAUSE, FOR ANY LOSS OF DAMAGE, INCLUDING, WITHOUT LIMITATION, SPECIAL, INCIDENTAL, CONSEQUENTIAL, OR EXEMPLARY DAMAGES. ANY LIABILITY ON THE PART OF ENVIRONMENTAL DATA RESOURCES, INC. IS STRICTLY LIMITED TO A REFUND OF THE AMOUNT PAID FOR THIS REPORT. Purchaser accepts this Report "AS IS". Any analyses, estimates, ratings, environmental risk levels or risk codes provided in this Report are provided for illustrative purposes only, and are not intended to provide, nor should they be interpreted as providing any facts regarding, or prediction or forecast of, any environmental risk for any property. Only a Phase I Environmental Site Assessment performed by an environmental professional can provide information regarding the environmental risk for any property. Additionally, the information provided in this Report is not to be construed as legal advice.

Copyright 2022 by Environmental Data Resources, Inc. All rights reserved. Reproduction in any media or format, in whole or in part, of any report or map of Environmental Data Resources, Inc., or its affiliates, is prohibited without prior written permission.

EDR and its logos (including Sanborn and Sanborn Map) are trademarks of Environmental Data Resources, Inc. or its affiliates. All other trademarks used herein are the property of their respective owners.









